KENAI RIVER DRAINAGE

Lower Kenai River Mainstem



General Regulations - Lower Kenai River

Inclusive waters: The mainstem Kenai River from its mouth, denoted by a line from the green light tower on the north shore and an ADF&G marker on the south shore, upstream to and including Skilak Lake, except within a ¹/₂-mile radius of the upper Kenai River inlet. See page 59 for Upper Kenai River regulations.

Fishing for all species is open year-round unless otherwise noted below.

KING SALMON

- **Kenai River**—from its mouth upstream to 300 yards below Slikok Creek:
 - January 1–June 30: 1 per day, 1 in possession, must be less than 34 inches in length.
 - July 1-July 31: 1 per day, 1 in possession, no size limit.
- 300 yards below Slikok Creek upstream to the outlet of Skilak Lake:
 - January 1-July 31: 1 per day, 1 in possession, must be less than an 34 inches in length.
 - January 1–July 31: You may not possess a king salmon that is filleted or disfigured to prevent measurement until the fish has been permanently off loaded from a boat or removed from the riverbank fishing site where the fish was hooked and taken from the water.
 - There is a combined annual limit of 5 king salmon 20 inches or longer from the waters of the following areas: Cook Inlet Salt Waters, West Cook Inlet, Susitna River Drainage, Knik Arm, Anchorage Bowl, Kenai River and Kenai Peninsula.
 Of these 5 total king salmon no more than 2 may be taken from the Kenai River.
 - January 1–June 30: King salmon 20 inches or longer but less than 28 inches in length are not included in this annual limit.

- King salmon 20 inches or longer:
- There is a combined annual limit of 5 king salmon 20 inches or longer from the waters of the following areas: Cook Inlet Salt Waters, West Cook Inlet, Susitna River Drainage, Knik Arm, Anchorage Bowl, Kenai River and Kenai Peninsula.
 Of these 5 total king salmon no more than 2 may be taken from the Kenai River.
 - January 1–June 30: King salmon 20 inches or longer but less than 28 inches in length are not included in this annual limit.
- A king salmon 20 inches or longer that is removed from the water must be retained and becomes part of the bag limit of the person who originally hooked the fish. You must not remove a king salmon 20 inches or longer from the water before releasing it.
- If you retain a king salmon 20 inches or longer from the Kenai River, you may not fish from a boat for any species of fish in the Kenai River downstream from Skilak Lake.
- If you retain a king salmon 20 inches or longer (except for kings measuring 20-28 inches in length), you must immediately record that harvest. See page 5 for recording instructions.
- King salmon less than 20 inches:
 - 10 per day, 10 in possession, in combination with coho (in season), sockeye, chum, or pink salmon less than 16 inches in length.

SOCKEYE AND CHUM SALMON

- · Fishing for sockeye and chum salmon is open the entire year unless otherwise noted below.
 - 16 inches or longer: 3 per day, 6 in possession in combination.
 - Less than 16 inches: 10 per day, 10 in possession in combination.

COHO SALMON

- No retention of coho December 1–June 30.
- 16 inches or longer:
 - July 1–August 31:
 - 2 per day, 2 in possession. The limits for coho are in combination with sockeye or chum salmon. For example, you may have 1 sockeye or chum and 2 coho per day (or 2 sockeye or chum and 1 coho) not 3 sockeye or chum and 2 coho per day.
 - <u>September 1–November 30:</u>
 - 3 per day, 6 in possession in combination (all 3 may be coho).
 - November 1–June 30: Fishing for coho salmon is closed upstream of Bings Landing.
- A coho salmon 16 inches or longer that is removed from the water must be retained and becomes part of the bag limit of the person who originally hooked the fish. You must not remove a coho salmon 16 inches or longer from the water before releasing it.
- If you retain a bag limit of coho (silver) salmon from the Kenai River, you may not fish in the Kenai River downstream from the Soldotna Bridge on that same day.
- Less than 16 inches:
 - July 1-November 30: 10 per day, 10 in possession in combination.
 - November 1–June 30: Fishing for coho salmon is closed upstream of Bings Landing.

PINK SALMON

- Fishing for pink salmon is open the entire year unless otherwise noted below.
 - 16 inches or longer: 6 per day, 6 in possession.
 - Less than 16 inches: 10 per day, 10 in possession.

RAINBOW/STEELHEAD TROUT

• 1 per day, 1 in possession, must be less than 16 inches long.

ARCTIC CHAR/DOLLY VARDEN

• 1 per day, 1 in possession, must be less than 16 inches long.

ARCTIC GRAYLING

• 5 per day, 5 in possession.

LAKE TROUT

- 20 inches or longer: 2 per day, 2 in possession.
- Less than 20 inches: 10 per day, 10 in possession.

BURBOT

• 2 per day, 2 in possession.

OTHER FINFISH

• No limit.

NORTHERN PIKE

- No limit
- Northern pike may be taken by spear, sport fishing gear, ice fishing gear, or by bow and arrow (the arrow must be attached to the bow with a line and the arrow must have a barbed tip).
- When fishing through the ice for northern pike, you may use two hooks on a single line, provided that both hooks are attached to one single piece of bait.
- Live Release Prohibited. You are not allowed to release live pike back into the water. Pike not retained for personal use may be disposed of through lawful and safe methods, including returning dead pike to the water.

Methods and Means - Lower Kenai

Landing a salmon:

• Salmon may be landed **only** with the aid of a landing net or by hand. No gaffs are allowed.

Fishing from an anchored vessel:

• Fishing from a vessel on the Kenai River when the anchor is dragging is prohibited. If an anchor should fail to hold the vessel in a fixed position, fishing must immediately stop until the anchor is pulled or reset to hold the vessel in a fixed position.

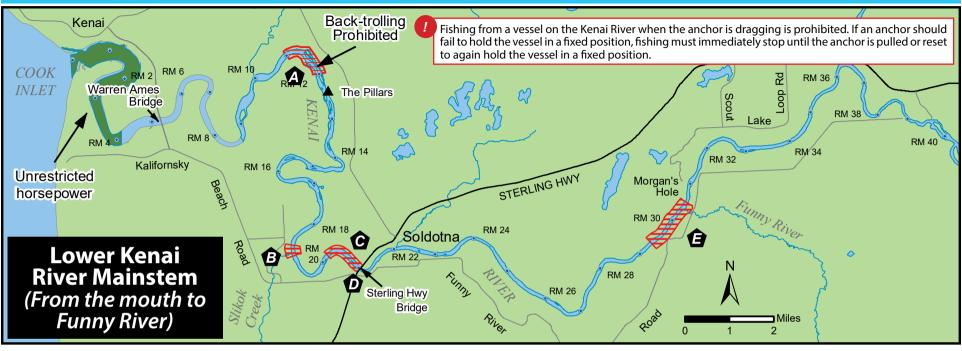
Drift-only Mondays (downstream of Skilak Lake):

- Downstream from the outlet of Skilak Lake:
 - Mondays, May 1–July 31 (except Memorial Day):
 - Between the outlet of Skilak Lake and the Sterling Highway bridge in Soldotna:
 - Closed to fishing from any motorized vessel (a motorized vessel is one that has a motor on board). Motors may be used to transport anglers to shore fishing locations, but anglers may not fish from any vessel that has a motor on board.
 - Between the Sterling Highway bridge and the mouth of the Kenai River:
 - Closed to sport fishing from any motorized vessel that has on board more than one single motor greater than 10 hp. A motor 10 hp or less may be used only downstream of an ADF&G marker at Cunningham Park, and only after fishing from the vessel has stopped for the day.

Gear Restrictions:

• In flowing waters, beads fished ahead of flies, lures, or bare hooks must be fixed within 2 inches of the hook or be free sliding on the entire length of the line or leader.

KENAI RIVER - LOWER KENAI MAINSTEM



Special Regulations - Lower Kenai

That portion of the Kenai River between ADF&G regulatory markers located at river mile 11 and river mile 12:

A July 1–July 31:

Back-trolling prohibited. You may not sport fish for any species of fish from a vessel that is making upstream progress relative to the water with the aid of a motor.

The Kenai River from ADF&G markers about 300 vards downstream of the mouth of Slikok Creek upstream to ADF&G markers about 300 yards upstream from the mouth of Slikok Creek:

May 1–July 31: B

- Closed to fishing for king salmon. •
- **Closed to fishing from boats.**
- Fishing is allowed using only artificial flies (see page 8 for definition of ٠ "artificial fly").

That portion of the Kenai River between ADF&G regulatory markers 250 yards downstream from the upper breakwater at the Centennial Campground boat launch upstream to the Sterling Highway bridge in Soldotna:

- <u>May 1-July 31:</u> C
 - **Closed to fishing from boats.**

Soldotna Centennial Campground boat launch lagoon:

- July 1–August 30: Ô
- Closed to all fishing.

Funny River confluence area:



The Kenai River from ADF&G markers about 1 mile downstream of the mouth of Funny River upstream to ADF&G markers about 200 yards upstream from the mouth of the Funny River:

- ٠ May 1–July 31:
 - **Closed to fishing for king salmon.**
 - **Closed to fishing from boats.**
 - Fishing is allowed using only artificial flies. See page 8 for the definition of "artificial fly."

Morgan's Hole:

- The Kenai River from an ADF&G marker about 100 yards downstream from the landing at Morgan's Hole (river mile 31) upstream to an ADF&G marker at the north section line of Section 28, T5N, R9W, Seward Meridian:
 - <u>May 1-July 31:</u>
 - Closed to fishing from boats.

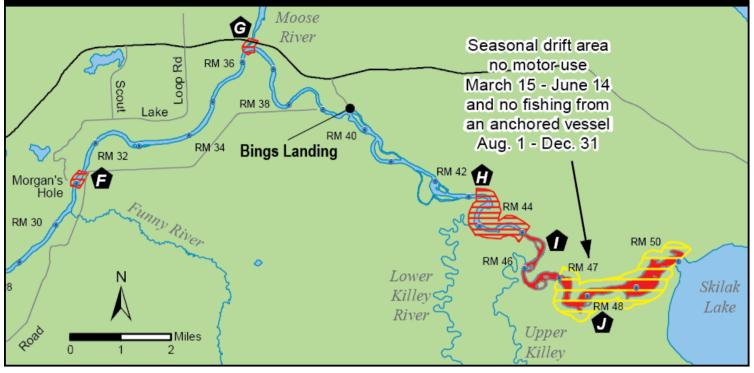
Moose River confluence area:

- The Kenai River from ADF&G markers located approximately 100 yards downstream of the mouth of the Moose River, upstream to ADF&G markers located approximately 100 yards upstream of the mouth of the Moose River:
 - <u>May 1-July 31:</u>
 - Closed to fishing from boats.

Lower Killey River confluence area:

- The Kenai River from an ADF&G marker about ³/₄ mile downstream of the mouth of the Lower Killey River upstream to an ADF&G marker about 1 mile upstream from the mouth of the Lower Killey River:
 - <u>May 1–July 31:</u>
 - Closed to fishing for king salmon.
 - Closed to fishing from boats.
 - Fishing is allowed using only artificial flies (see page 8 for definition of "artificial fly").





The Kenai River from an ADF&G marker about 1 mile upstream from the nouth of the Lower Killey River upstream to Skilak Lake:

<u>May 1–June 10: Closed to all fishing.</u>

Skilak Lake outlet:

- The Kenai River from the swan sanctuary sign at the outlet of Skilak Lake downstream approximately 3 miles to the corresponding swan sanctuary sign near river mile 47:
 - <u>August 1–December 31:</u>
 - **Closed to fishing from an anchored vessel.** "Anchored vessel" means using an anchor or any device other than oars, paddles or outboard motor to slow or stop a boat's downstream drift.

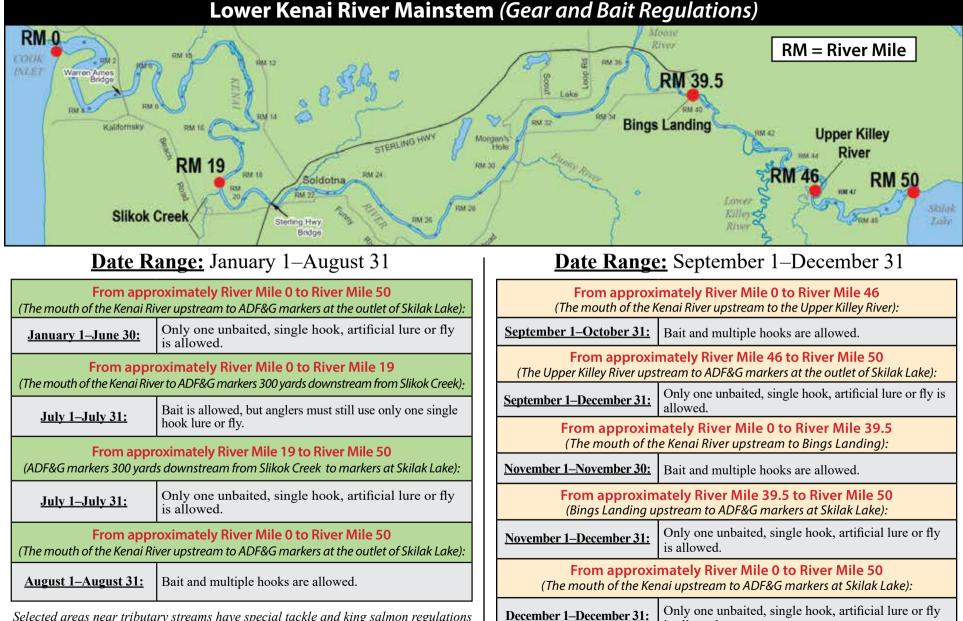
Skilak Lake:

- Closed to king salmon fishing.
- Except that part of the lake within ½ mile of the upper Kenai River inlet:
 - Bait and multiple hooks allowed year-round.
 - Refer to General Regulations on pages 50 and 51 for seasons and limits.

KENAI RIVER - LOWER KENAI MAINSTEM

KENAI RIVER - LOWER KENAI MAINSTEM

54



is allowed.

Selected areas near tributary streams have special tackle and king salmon regulations that override the gear restrictions in these tables. See Special Regulations.

| Prince Pr | | | | | | | |
|--|--|---|----|--|---|--|--|
| Pu | blic Access Points = Riverbank Closure = | | | Near POACHERS COVE | West bank between river miles 17.5 and 17.6 | | |
| 1 | Mouth of the Kenai River | | К | NORTH BANK | Between river miles 18.6 and 18.8 | | |
| 2 | Port of Kenai | City of Kenai - Boat Launch | 9 | Slikok Creek | Alaska State Parks - Day-Use Picnic Area | | |
| 3 | Kenai Flats State Rec. Site | Alaska State Parks - Day-Use Picnic Area | L | NORTH BANK | Between river miles 18.9 and 20.2 | | |
| 4 | Cunningham Park | City of Kenai - Day-Use Picnic Area | 10 | Centennial Park Campground | City of Soldotna-Campground, Day-Use Picnic Area, Boat Launch | | |
| 5 | Eagle Rock | Alaska State Parks - Boat Launch | М | Near SOLDOTNA VISITOR'S CENTER | South bank between river miles 20.9 and 21.0 | | |
| 6 | The Pillars | Alaska State Parks - Boat Launch | | Soldotna Visitor's Center | Boardwalk | | |
| A | Near CUNNINGHAM PARK | North bank between river miles 6.6 and 6.8 | | Soldotna Creek Park | City of Soldotna - Day-Use Picnic Area, Boardwalk Access | | |
| B | EAGLE ROCK | South bank between river miles 10.7 and 12.0 | 13 | Donald E. Gilman River Center | Alaska State Parks - Day-Use | | |
| C | STATE-OWNED ISLANDS | Between river miles 11 and 15 (see lines D-H below) | 14 | Swiftwater Campground | City of Soldotna- Campground, Day-Use Picnic Area, Boat Launch, Boardwalk Access | | |
| D | THE PILLARS area | North bank between river miles 12.4 and 12.6 | | | | | |
| E | HONEYMOON COVE area | South bank between river miles 12.5 and 13.0 | N | SOLDOTNA CREEK | North bank from the mouth of Soldotna Creek upstream | | |
| EE | HONEYMOON COVE | North bank between river miles 13.0 and 13.2 | | | between river miles 22.0 to 22.1 | | |
| F | Near FALLING-IN-HOLE | East bank between river miles 13.2 and 13.5 | | Rotary Park | City of Soldotna - Day-Use | | |
| FF | Near STEWART'S LANDING | North bank between river miles 13.6 and 14.0 | 0 | Near SOLDOTNA AIRPORT | South bank between river miles 22.7 and 23.5 | | |
| G | WEST BANK | Between river miles 14.0 and 14.4 | 16 | J | Kenai National Wildlife Refuge - Day-Use | | |
| Н | Near BIG EDDY ROAD | South bank between river miles 14.4 and 14.6 | Р | SOUTH BANK | Between river miles 23.8 and 24.2 | | |
| 7 | Ciechanski | Alaska State Parks - Day-Use Picnic Area | 17 | Keystone Dr. (end of road) boat launch | Kenai National Wildlife Refuge - Boat Launch | | |
| 8 | Big Eddy | Alaska State Parks - Day-Use Picnic Area | Q | SOUTH BANK/FUNNY RIVER | River mile 26.4 to 30.0 | | |

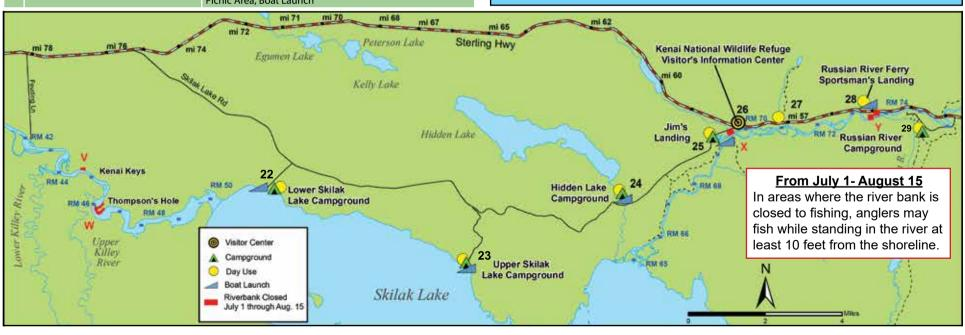
KENAI RIVER - LOWER KENAI RIVER RIVERBANK CLOSURES

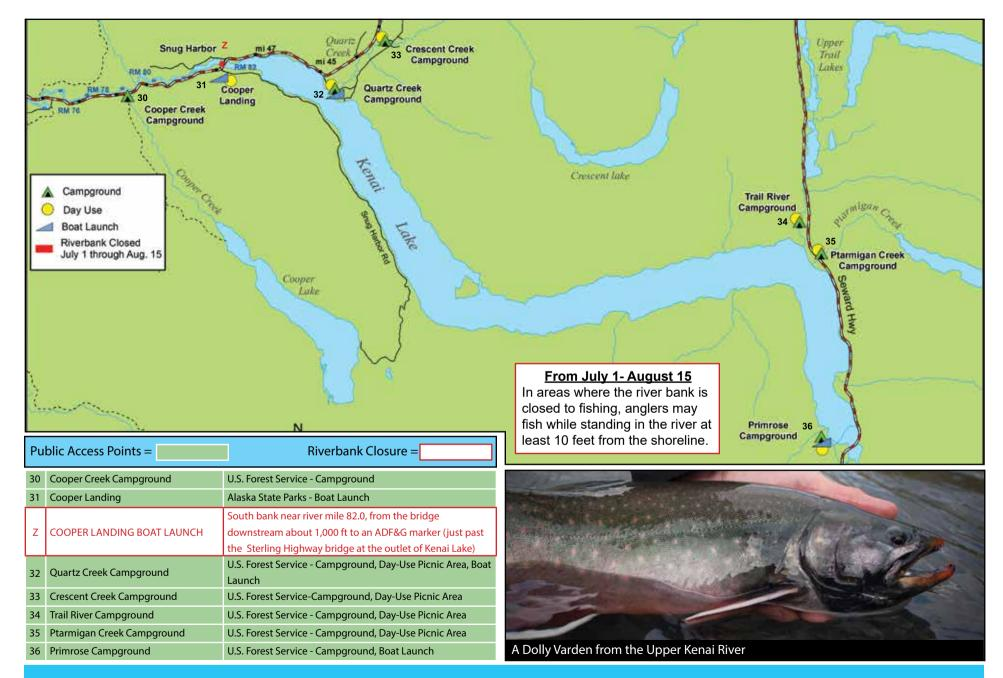
KENAI RIVER - LOWER & UPPER KENAI RIVER RIVERBANK CLOSURES

| 10 | | | | |
|---|--|---|------------------------|---|
| 18 | Funny River Campground | Alaska State Parks - Campground, Day-Use Picnic Area | 24 | Hidden Lake |
| 19 | Morgan's Landing | Alaska State Parks - Campground, Day-Use Picnic Area, Boardwalks | | |
| | | North bank from river mile 27.3 (upstream edge of boat | 25 | Jim's Landing |
| R | Near KEYSTONE DRIVE | ramp at the end of Keystone Drive) to the Kenai National Wildlife Refuge boundary at river mile 28 (near the | х | Near JIM'S LANDING |
| | | powerline) | 26 | Kanai National Wildlife De |
| S | HANSEN RIVER RANCH | South bank from river mile 31.5 to 32.5 | | Kenai National Wildlife Re |
| Т | CAYMAS SUBDIVISION | YMAS SUBDIVISION North bank, river mile 31.8 to 32.3 | | Sterling Highway Milepos |
| U | NILNUNQA South bank between river miles 36.0 and 36.6 | | 27 | ······································ |
| 20 | Izaak Walton State Recreation Site | Alaska State Parks - Campground, Day-Use Picnic Area, Boat Launch | 28 | Russian River / Sportsma |
| 21 | Bing's Landing | Alaska State Parks - Campground, Day-Use Picnic Area, Boat Launch | Y | RUSSIAN RIVER FERRY/ SPORTSMAN'S LANDING |
| V | Near KENAI KEYS | North bank between ADF&G markers at river mile 44.6 | 29 | Russian River Campgrour |
| W | / THOMPSON'S HOLE North bank between river miles 45.8 and 46.3 | | 2) | hussian niver campyrour |
| 22 | Lower Skilak Lake | Kenai National Wildlife Refuge- Campground, Day-Use Picnic Area, Boat Launch | | |
| 23 Upper Skilak Lake Kenai National Wildlife Refuge- Campground, Day-Use Picnic Area, Boat Launch | | Pu | Public Access Points = | |

| 24 | Hidden Lake | Kenai National Wildlife Refuge- Campground, Day-Use | | | |
|----|---|--|--|--|--|
| 27 | Though Lake | Picnic Area, Boat Launch | | | |
| 25 | Jim's Landing | Kenai National Wildlife Refuge-Day-Use Picnic Area, Boat | | | |
| 25 | | Launch | | | |
| х | Near JIM'S LANDING | North bank from river mile 69.7 to an ADF&G marker just | | | |
| | Near JIM S LANDING | downstream of the boat launch | | | |
| 26 | Kenai National Wildlife Refuge Visitor's Information Center | | | | |
| | | | | | |
| 27 | Sterling Highway Milepost 57 Pullout | | | | |
| | | U.S. Forest Service - Foot-Traffic Ferry, Boat Launch, Day-Use | | | |
| 28 | Russian River / Sportsman's Landing | Picnic Area | | | |
| Y | RUSSIAN RIVER FERRY/ | North bank, upstream of the ferry crossing, between river | | | |
| | SPORTSMAN'S LANDING | miles 73.5 and 73.6 | | | |
| 29 | Russian River Campground | U.S. Forest Service- Campground, Day-Use Picnic Area | | | |

Riverbank Closure =





KENAI RIVER - LOWER & UPPER KENAI RIVER RIVERBANK CLOSURES

Kenai River Boat and Motor Regulations: Alaska State Parks

The Alaska State Legislature created the Kenai River Special Management Area in 1984 and charged Alaska State Parks with its management. Here are their boating regulations for the Kenai River, summarized for your convenience.

For more information on boat motor regulations on the Kenai River, call the Donald E. Gilman River Center at (907) 714-2470.

Horsepower Restrictions

No one may operate a boat on the Kenai River upstream of a DNR marker located at approximately river mile 4.2 (downstream of the Warren Ames Bridge) with outboard or combination of outboards having a total propshaft rating greater than 50 HP. Propshaft horsepower rating means the boat motor's original manufacturer rated and labeled horsepower. Adding a jet drive unit to a motor does not change the propshaft horsepower rating of the motor powerhead and driveshaft configuration. These horsepower limitations do not apply to the operation of a boat on Kenai Lake, on Skilak Lake, and on the Kenai River between the Kenai Lake Bridge and river mile 80.7 (see maps on pgs. 50 and 59).

Four Stroke or Direct Fuel Inject Requirements

Regardless of time of year or motor horsepower, no one may operate a motorized boat on the Kenai River upstream of a DNR marker located at approximately river mile 4.2 (downstream of the Warren Ames Bridge) unless the motor is a four-stroke motor or a direct fuel injection motor. This includes boats operated on Kenai and Skilak Lakes.

Boat Length Requirements

Except on Kenai and Skilak lakes, no one may operate a motorized boat on the Kenai River upstream of a DNR marker located (at approximately river mile 4.0) downstream of the Warren Ames bridge that exceeds overall boat size to no more than 21 feet long and 106 inches wide.

Drift Areas, Motor Use Prohibited

- Operating a boat by use of a motor is prohibited year-round on the Kenai River, from Skilak Lake inlet upstream to river mile 80.7 (see maps on pages 50 and 59).
- From March 15 to June 14, operating a boat by use of a motor on the Kenai River is also prohibited from river mile 47 upstream to the outlet of Skilak Lake (see map on page 54).

Alaska's Boating Safety Law

REGISTRATION: In January 2011, the Department of Motor Vehicles (DMV) assumed boat registration from the U.S. Coast Guard (USCG).

• All motorized boats must be registered, either with the DMV or as a vessel meeting documentation requirements of the USCG.



58

• Registration card must be carried on board the boat.

SAFETY EQUIPMENT REQUIREMENTS: State safety and equipment requirements are identical to USCG federal requirements, with the addition of the following: "All persons under 13 years of age must wear a USCG approved life jacket while on the deck of a boat or in an open boat."

Obtain a complete list of safety and equipment requirements and other vital boating safety information from the State Office of Boating Safety at (907) 269-8705, or visit their website: <u>www.alaskaboatingsafety.org</u>.

Passenger Limits

No more than 6 persons are allowed on board, including operator (*except for guided vessels in July*, **below the outlet of Skilak Lake**, which may have no more than 5 persons on board).

Tying Up

No one may tie up a boat to state land, easement, or rights-of-way for more than 24 consecutive hours.

Anchoring

No one may anchor a boat on the Kenai River that obstructs a primary traffic channel or drift fishing channel.

General Regulations - Upper Kenai

Inclusive waters: The mainstem Kenai River, from waters of Skilak Lake within a ¹/₂-mile radius of the river inlet upstream to the Sterling Highway bridge at the outlet of Kenai Lake, including the Russian River drainage.

Fishing is open June 11 - April 30 unless otherwise noted below. Closed to all fishing May 1 - June 10.

KING SALMON

• Closed to king salmon fishing.

OTHER SALMON

- Coho salmon: See below for bag and possession limits.
 - Season: July 1-October 31.
 - A coho salmon 16 inches or longer that is removed from the water must be retained and becomes part of the bag limit of the person who originally hooked the fish. You must not remove a coho salmon 16 inches or longer from the water before releasing it.
- Pink, chum and sockeye (red) salmon:
- Season: June 11-April 30.
 - 16 inches or longer:
 - Pink salmon: 6 per day, 6 in possession.
 - Coho, Sockeye (red) and chum salmon:
 - 3 per day, 6 in possession, only 2 per day, 2 in possession may be coho salmon through August 31. (From September 1 through October 31, all 3 per day and 6 in possession may be coho).
 - Less than 16 inches: 10 per day, 10 in possession in combination.

RAINBOW/STEELHEAD TROUT

• 1 per day, 1 in possession, must be less than 16 inches long.

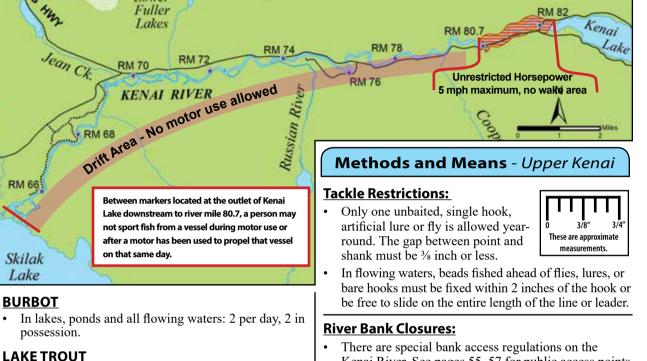
ARCTIC CHAR/DOLLY VARDEN

• 1 per day, 1 in possession, must be less than 16 inches long.

ARCTIC GRAYLING

• 5 per day, 5 in possession.





- 20 inches or longer: 2 per day, 2 in possession.
- Less than 20 inches: 10 per day, 10 in possession.

NORTHERN PIKE

- No limit.
- Live Release Prohibited. You are not allowed to release live pike back into the water. Pike not retained for personal use may be disposed of through lawful and safe methods, including returning dead pike to the water.
- For more regulations on northern pike that apply to the entire Kenai drainage, see page 62.

OTHER FINFISH

• No limit.

There are special bank access regulations on the Kenai River. See pages 55–57 for public access points on the Kenai River.

Gear Restrictions:

- Salmon may be landed only with the aid of a landing net or by hand. No gaffs are allowed.
- See page 58 for motorboat restrictions.

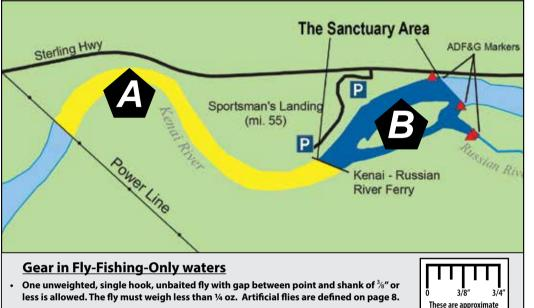
Fishing from an anchored vessel:

• Fishing from a vessel on the Kenai River when the anchor is dragging is prohibited. If an anchor should fail to hold the vessel in a fixed position, fishing must immediately stop until the anchor is pulled or reset to hold the vessel in a fixed position.

KENAI RIVER - UPPER KENAI RIVER

KENAI RIVER - UPPER KENAI RIVER

Upper Kenai River and Russian River Confluence



• If weights are used, they must be at least 18" ahead of the fly.

Area \Lambda

The Kenai River upstream of the Powerline to ADF&G markers placed just downstream of the ferry crossing:

- June 11–August 20: Only artificial flies are allowed in these waters. See description in map above.
- May 1–June 10: Closed to all fishing.
- Sockeye salmon:
 - June 11-August 20: Open to fishing. ٠
 - 16 inches or longer: 3 per day, 6 in possession.
 - Less than 16 inches: 10 per day, 10 in possession.
 - There is no retention of sockeye in this section after August 20.

- Coho salmon:
 - July 1–October 31: Open to fishing.
 - 16 inches or longer: 1 per day, 1 in possession.
 - From July 1–August 20 when sockeye and coho can be retained, the coho limit is **not** in addition to the sockeve limit. For example, an angler may retain 2 sockeye and 1 coho per day.
 - Less than 16 inches: 10 per day, 10 in possession in combination.

A section of the Kenai River upstream from ADF&G markers located downstream of the Kenai-Russian Ferry crossing, to ADF&G markers about 300 vards upstream of the public boat launch at Sportsman's Landing. This section includes the waters around the upstream end of the island in front of the Russian River mouth. The section also includes the Russian River, from its mouth upstream about 100 vards to ADF&G markers:

- May 1-July 14: Closed to fishing for all species.
- July 15-August 20: Only artificial flies are allowed in these waters. See description in map at left.
 - Sockeye or coho salmon: •
 - July 15-August 20: Open to fishing.
 - 16 inches or longer: 3 per day, 6 in possession in combination. Only 1 per day, 1 in possession may be coho salmon.
 - Less than 16 inches: 10 per day, 10 in possession.
 - There is no retention of sockeye in this section after August 20.
 - Coho salmon:
 - August 21-October 31: 16 inches or longer: 1 per day, 1 in possession.
 - Less than 16 inches: 10 per day, 10 in possession.

Kenai mainstem outside of areas A and B

The mainstem Kenai River, from the Powerline (downstream boundary of Area A) downstream to the waters of Skilak Lake within a $\frac{1}{2}$ -mile radius of the river inlet:

• General Regulations listed on page 59 apply in this section.

Kenai River upstream from ADF&G markers about 300 yards upstream of the public boat launch at Sportsman's Landing to the Sterling Highway Bridge at the outlet of Kenai Lake:

- General Regulations listed on page 59 apply in this section.
- Between markers located at the outlet of Kenai Lake ٠ downstream to river mile 80.7, a person may not sport fish from a vessel during motor use or after a motor has been used to propel that vessel on that same day. See map on page 59.



Russian River:

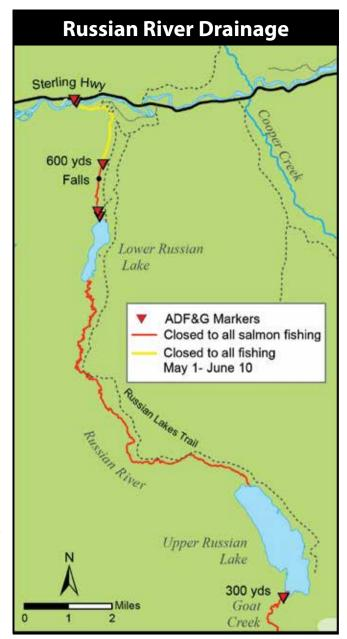
- The Russian River from an ADF&G marker located 100 yards upstream of its mouth to an ADF&G marker located 600 yards downstream of the falls:
 - May 1-June 10: Closed to all fishing.
 - June 11-August 20: Only artificial flies are allowed. See inset description on map on previous page for a description of allowable gear in fly-fishing-only waters.
- Coho salmon:
 - July 1–September 30: Open to fishing for coho.
 - 1 per day, 1 in possession.
 - A coho salmon 16 inches or longer that is removed from the water must be retained and becomes part of the bag limit of the person who originally hooked the fish. You must not remove a coho salmon 16 inches or longer from the water before releasing it.
- Sockeye salmon:
 - June 11-August 20: Open to fishing for sockeye.
 - 3 per day, 6 in possession.
 - Daily limits for other species are shown on page 59.
- The Russian River Upstream from an ADF&G marker about 600 yards downstream of the falls:
 - Closed to all salmon fishing.
 - June 11-April 30: Open to fishing for species other than salmon.
 - Only one unbaited, single hook, artificial lure or fly is allowed year-round. The gap between point and shank must be 3/8 inch or less.
 - Daily limits for other species are shown on page 59.

Lower and Upper Russian Lakes:

- Only one unbaited, single hook, artificial lure or fly is allowed year-round. The gap between point and shank must be 3/8 inch or less.
- · Lower and Upper Russian Lakes are closed year-round to all salmon fishing.
- Open season for all other species in Lower and Upper Russian Lakes is year-round.
- Rainbow/steelhead trout: 2 per day, 2 in possession, only 1 may be 20 inches or longer.
- Dolly Varden: 2 per day, 2 in possession, only 1 may be 20 inches or longer.

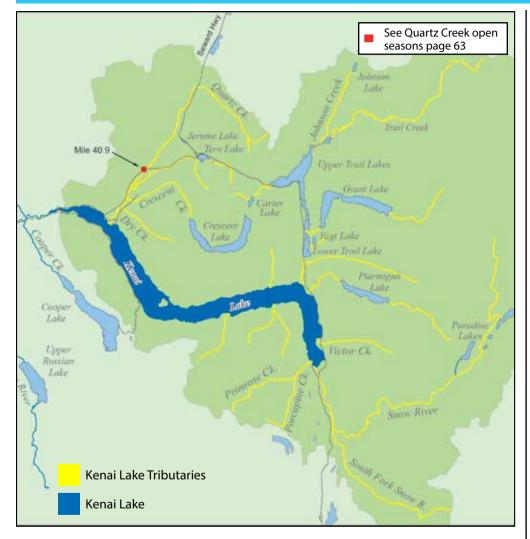
<u>Upper Russian/Goat Creek</u> — upstream from ADF&G markers about 300 yards upstream from its confluence with Upper Russian Lake:

- Only one unbaited, single hook, artificial lure or fly is allowed year-round. The gap between point and shank must be 3/8 inch or less.
- Fishing for all species is closed from May 1–June 10 and from August 1–August 31.
- Closed to all salmon fishing.
- Daily limits for other species are shown on page 59.



KENAI RIVER - UPPER KENAI RIVER

KENAI LAKE AND TRIBUTARIES



Inclusive waters: Kenai Lake and all other lakes of the Kenai Lake drainage, and all flowing waters tributary to Kenai Lake.

Fishing for all species is open year-round <u>in lakes and ponds</u> unless otherwise noted under Special Regulations.

Fishing for all species <u>is closed from May 1 - June 10 in all flowing waters</u> unless otherwise noted under Special Regulations

General Regulations - Kenai Lake and Tributaries

KING SALMON

Closed year-round to fishing for king salmon.

OTHER SALMON

Closed year-round to fishing for salmon.

RAINBOW/STEELHEAD TROUT

- In flowing waters: 1 per day, 1 in possession, must be less than 16 inches long.
- In unstocked lakes: 2 per day, 2 in possession, only 1 fish may be 20 inches or longer.
- In stocked lakes: 5 per day, 5 in possession, only 1 fish may be 20 inches or longer. See pages 88–89 for a list of stocked lakes in this section.
- 20 inches or longer:
 - There is a total annual limit of 2 rainbow/steelhead trout 20 inches or longer taken north of the latitude of Point Adam, from the waters of the following areas: West Cook Inlet, Susitna River Drainage, Knik Arm, Anchorage Bowl, Kenai Lake drainages, Kenai River tributaries, and Kenai Peninsula.
 - If you retain a rainbow/steelhead trout 20 inches or longer must immediately record that harvest. See page 5 for recording instructions.

ARCTIC CHAR/DOLLY VARDEN

- In flowing waters: 1 per day, 1 in possession, must be less than 16 inches long.
- In lakes and ponds: 2 per day, 2 in possession, only 1 fish may be 20 inches or longer.

ARCTIC GRAYLING

• In lakes, ponds and all flowing waters: 5 per day, 5 in possession.

NORTHERN PIKE

- No limit
- Live Release Prohibited. You are not allowed to release live pike back into the water. Pike not retained for personal use may be disposed of through lawful and safe methods, including returning dead pike to the water.
- Northern pike may be taken by spear, sport fishing gear, ice fishing gear, or by bow and arrow (the arrow must be attached to the bow with a line and the arrow must have a barbed tip).
- When fishing through the ice for northern pike, you may use two hooks on a single line, provided that both hooks are attached to one single piece of bait.

General Regulations (cont.) -Kenai Lake and Tributaries

LAKE TROUT

- In lakes, ponds and all flowing waters:
 - 20 inches or longer: 2 per day, 2 in possession.
 - Less than 20 inches: 10 per day, 10 in possession.

BURBOT

• In lakes, ponds and all flowing waters: 2 per day, 2 in possession.


OTHER FINFISH

In lakes, ponds and all flowing waters: No limit.

Methods and Means -Kenai Lake and Tributaries

Bait Restrictions:

- In Kenai Lake (except within ¼ mile of all inlet streams):
 - Bait and multiple hooks are allowed year-round.
- Within ¼ mile of all inlet streams of Kenai Lake and on the Kenai River from the Sterling Highway bridge upstream approximately ¼ mile to ADF&G markers located at the outlet of Kenai Lake:
 - Only one unbaited, single hook artificial lure or fly with a gap between point and shank of 3/8 inch or less is allowed year-round.
- In all flowing waters of the Kenai Lake drainages:
 - Beads fished ahead of flies, lures, or bare hooks must be fixed within 2 inches of the hook, or be free to slide on the entire length of the line or leader.
 - Only one unbaited, single hook artificial lure or fly with a gap between point and shank of 3/8 inch or less is allowed year-round.

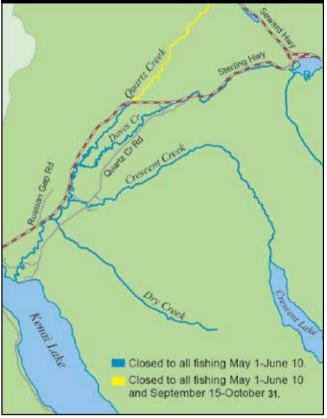


- In non-flowing waters:
 - Bait and multiple hooks are allowed year-round.

Special Regulations -

Kenai Lake and Tributaries

Kenai Lake and Tributaries



Kenai Lake (except within ¼ mile of all inlet streams):

- Open year-round to fishing for species other than salmon.
- Bait and multiple hooks are allowed year-round.

Kenai Lake within ¼ mile of all inlet streams:

• June 11–April 30: Open to fishing for species other than salmon.

Kenai Lake outlet:

- Kenai Lake within ¼ mile above the Sterling Highway bridge at the outlet of the lake:
 - June 11–April 30: Open to fishing for species other than salmon.

<u>**Crescent Creek drainage**</u>—including Crescent Lake:

- June 11–April 30: Open to fishing for species other than salmon.
- Arctic grayling: 2 per day, 2 in possession.

Quartz Creek:

- Upstream of the Sterling Hwy. bridge (Mile 40.9):
 - <u>June 11–September 14:</u> Open to fishing for species other than salmon.
 - <u>November 1–April 30:</u> Open to fishing for species other than salmon.
- Downstream of the Sterling Highway bridge:
 - June 11–April 30: Open to fishing for species other than salmon.

Snow River drainage:

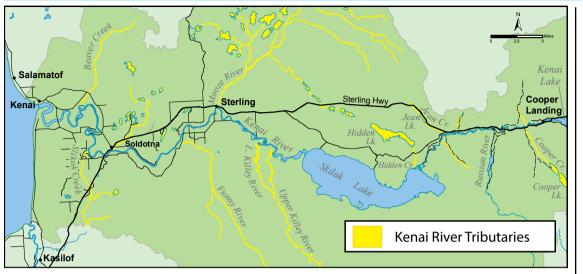
- South Fork:
 - June 11–September 14: Open to fishing for species other than salmon.
 - November 1-April 30: Open to fishing for species other than salmon.
- Remainder of drainage:
 - June 11–April 30: Open to fishing for species other than salmon.

Trail Lake:

- Open year-round to fishing for species other than salmon following daily bag and possession limits under General Regulations.
- Bait and multiple hooks are allowed year-round.

KENAI LAKE AND TRIBUTARIES

KENAI RIVER - KENAI RIVER TRIBUTARIES



General Regulations - Tributaries

Inclusive waters: Tributaries of the Kenai River between the outlet of Kenai Lake and the mouth of the Kenai River (except those noted below):

Fishing for all species is open year-round <u>in lakes and</u> <u>ponds</u> unless otherwise noted below. Fishing for all species <u>is closed from May 1 - June 10 in all flowing</u> <u>waters</u> unless otherwise noted below.

Upper Kenai River tributaries are those that join the Kenai River between Kenai Lake and Skilak Lake, and **DOES NOT** include the Russian River, the mainstem Kenai River, or Skilak Lake.

Lower Kenai River tributaries are those that join Skilak Lake and the Kenai River between Skilak Lake and Cook Inlet, and **DOES NOT** include the mainstem Kenai River or Skilak Lake.

KING SALMON

 Closed year-round to fishing for king salmon.

OTHER SALMON

- In flowing waters:
 - Closed year-round to fishing for all salmon.
- In lakes and ponds:
 - 10 per day, 10 in possession—must be less than 16 inches in length.

ARCTIC CHAR/DOLLY VARDEN

- In flowing waters:
 - 1 per day, 1 in possession, must be less than 16 inches long.
- In lakes and ponds:
 - 2 per day, 2 in possession, only 1 fish may be 20 inches or longer.

ARCTIC GRAYLING

- In lakes, ponds and flowing waters:
- 5 per day, 5 in possession.

RAINBOW/STEELHEAD TROUT

- In flowing waters: 1 per day, 1 in possession, must be less than 16 inches long.
- In lakes and ponds: 2 per day, 2 in possession, only 1 fish may be 20 inches or longer.
 - 20 inches or longer:
 - There is a total annual limit of 2 rainbow/steelhead trout 20 inches or longer taken north of the latitude of Point Adam, from the waters of the following areas: West Cook Inlet, Susitna River Drainage, Knik Arm, Anchorage Bowl, Kenai Lake drainages, Kenai River tributaries, and Kenai Peninsula.
 - If you retain a rainbow/steelhead trout 20 inches or longer, you must immediately record that harvest. See page 5 for recording instructions.

LAKE TROUT

- In flowing waters:
 - 20 inches or longer: 2 per day, 2 in possession.
 - Less than 20 inches: 10 per day, 10 in possession.

BURBOT

• In flowing waters, lakes and ponds: 2 per day, 2 in possession.

NORTHERN PIKE

- No limit.
- Live Release Prohibited. You are not allowed to release live pike back into the water. Pike not retained for personal use may be disposed of through lawful and safe methods, including returning dead pike to the water.
- For more regulations on northern pike that apply to the entire Kenai drainage, see page 62.

OTHER FINFISH

• In flowing waters, lakes and ponds: No limit.

Methods and Means - Tributaries

Tackle Restrictions:

- In all flowing waters of the Kenai River tributaries:
 - Only one unbaited, single hook, artificial lure or fly with a gap between point and shank of 3/8 inch or less is allowed year-round.
 - Beads fished ahead of flies, lures, or bare hooks must be fixed within 2 inches of the hook, or be free to slide on the entire length of the line or leader.



Special Regulations -

Lower Kenai River Tributaries

Lower Kenai River tributaries are those that join Skilak Lake and the Kenai River between Skilak Lake and Cook Inlet, and DOES NOT include the mainstem Kenai River or Skilak Lake.

Funny River

- May 1-July 31: Closed to all fishing.
- <u>August 1 April 30:</u> Open to fishing for all species except salmon.

Killey River:

- <u>May 1-July 31:</u> Closed to all fishing.
- <u>August 1 April 30:</u> Open to fishing for all species except salmon.

Moose River drainage:

- From its confluence with the Kenai River upstream to the upstream edge of the Sterling Highway bridge:
 - <u>May 1-July 31:</u> Only artificial flies are allowed in these waters. See page 8 for a description of allowable gear.
 - Closed year-round to fishing for king salmon.
 - Open to fishing for all other species following the Lower Kenai River Mainstem General Regulations.
- Remainder of drainage:
 - <u>May 1 June 10:</u> Closed to fishing in flowing waters.
 - June 11 April 30: Open to fishing for all species except salmon.

Slikok Creek:

- May 1-July 31: Closed to all fishing.
- <u>August 1 April 30:</u> Open to fishing for all species except salmon.

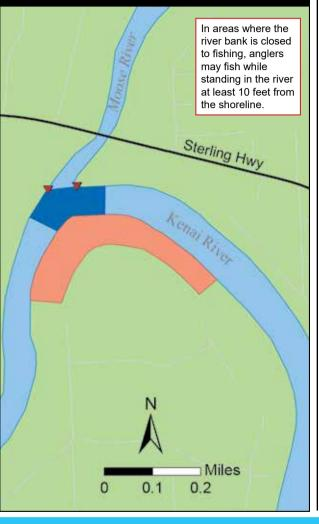


ADFG Markers

Closed riverbank

May 1 - July 31. No fishing from boats

Moose River & Confluence Area



Special Regulations -Upper Kenai River Tributaries

Upper Kenai River tributaries are those that join the Kenai River between Skilak Lake and Kenai Lake, and **DOES NOT** include the Russian River, the mainstem Kenai River, or Skilak Lake.

Cooper Creek:

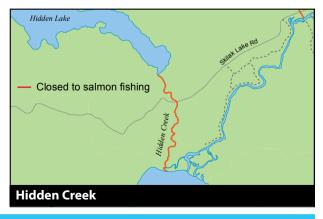
- June 11 -September 14: Open to fishing for all species except salmon.
- November 1-April 30: Open to fishing for all species except salmon.
- May 1-June 10 and September 15-October 31: Closed to all fishing.

Cooper Lake:

• Arctic char/Dolly Varden: 5 per day, 5 in possession, only 1 fish may be 20 inches or longer.

Hidden Lake drainage:

- Lake trout: 1 per day, 1 in possession— must be less than 16 inches in length.
- Closed year-round to salmon fishing.
- Closed year-round to burbot fishing.



KENAI RIVER - KENAI RIVER TRIBUTARIES