GENERAL REGULATIONS -KODIAK ISLAND FRESH WATER

Inclusive waters: All drainages of the Kodiak and Afognak Island groups.

- Kodiak Island Road Zone: All fresh waters of Kodiak Island that are east of a line extending south from Crag Point on the west side of Anton Larsen Bay to the westernmost point of Saltery Cove, including the waters of Woody and Long islands. See map on page 25.
- Kodiak Island Remote Zone: All drainages outside of the Kodiak Island Road Zone.

Fishing is open year-round for all species unless otherwise noted below or in special regulations.

Check for emergency orders online at www.adfg.alaska.gov/sf/EONR prior to fishing.

KING SALMON

- 20 inches or longer: 2 per day, 2 in possession. Annual limit of 5 fish. Harvest record required. See page 5 for recording instructions.
- Less than 20 inches: 10 per day, 10 in possession.

OTHER SALMON

- Kodiak Remote Zone:
 - 20 inches or longer (total combination of all species): 5 per day, 10 in possession.
 - Less than 20 inches: 10 per day, 10 in possession.

• Kodiak Road Zone:

- 20 inches or longer (total combination of all species):
 - 5 per day, 5 in possession, only 2 of which may be sockeye salmon.
 - January 1-September 15: Only 2 of which may be coho salmon.
 - September 16-December 31: Only 1 of which may be coho salmon.
- See special regulations for exceptions on pages 25-26.
- · Less than 20 inches: 10 per day, 10 in possession.

RAINBOW/STEELHEAD TROUT

• Kodiak Remote Zone:

- 2 per day, 2 in possession, only 1 of which may be 20 inches or longer.
 - There is an annual limit of 2 fish. Harvest record required. See page 5 for recording instructions.

Kodiak Road Zone:

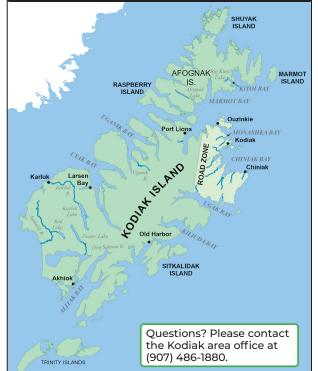
- Catch-and-release fishing for steelhead and rainbow trout only. All steelhead and rainbow trout caught must be released immediately.
- There are exceptions for stocked lakes, see special regulations for stocked lakes on pages 25-26.

DOLLY VARDEN AND ARCTIC GRAYLING •10 per day, 10 in possession.

OTHER SPECIES

• No limit.

KODIAK ISLAND REMOTE & ROAD ZONE



METHODS AND MEANS -Kodiak Island Fresh water

BAIT RESTRICTION:

• In all fresh waters of the Kodiak Road Zone: • November 1-April 30: Only unbaited,

artificial lures or flies may be used (this does not apply to Road Zone stocked lakes, and Chiniak and Barry lagoons).

Fly fishing for Dolly Varden at Salonie Creek.

SPECIAL REGULATIONS - KODIAK ISLAND ROAD ZONE STOCKED LAKES

The following special regulations apply to all the Kodiak Island Road Zone stocked lakes listed below:

- Open to sport fishing year-round.
- Rainbow trout: 10 per day, 10 in possession, only 1 of which may be 20 inches or longer. There is no annual limit.
 - · Abercrombie (Gertrude) Lake
 - Aurel Lake
 - Big Lake (Lilly Lake)
 - Bull Lake
 - Caroline Lake
 - Cicely Lake
 - Dark Lake
 - Dolgoi Lake
 - Dragonfly Lake
 - East Twin Lake
 - •Heitman Lake
 - Horseshoe Lake
 - Island Lake
 - •Lee Lake
 - · Lilly Pond (Nyman's Peninsula Lake)
 - Long Lake
 - Tanignak Lake

SPECIAL REGULATIONS -KODIAK ISLAND ROAD ZONE

ISLAND LAKE CREEK/MILL BAY:

- Open to sport fishing year-round for species other than salmon.
- Island Lake Creek:
- Closed year-round to all salmon fishing.
 Mill Bay:
- Coho salmon: 2 per day, year-round.
- <u>September 16-July 31</u>: Snagging is allowed.

KALSIN POND OUTLET STREAM - from the Chiniak Highway culvert downstream approximately 150 feet to an ADF&G marker:

Closed year-round to sport fishing.

LAKE MIAM DRAINAGE:

🌞 Coho salmon: 2 per day, year-round.

MISSION BEACH:


- \cdot Open to sport fishing year-round.
- · Coho salmon: 2 per day, year-round.
- September 16-July 31: Snagging is allowed.

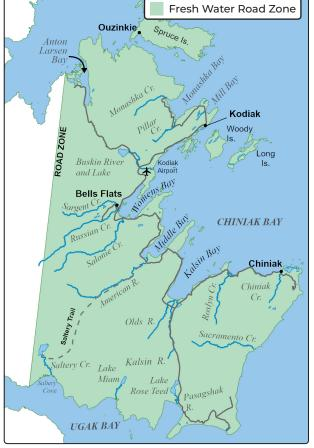
MONASHKA CREEK:

- Upstream of the ADF&G regulatory markers located approximately 50 yards upstream of the Monashka Highway:
 - Closed year-round to sport fishing.
- In all other waters of Monashka Creek: • Coho salmon: 2 per day, year-round.

PILLAR CREEK:

- Above the highway:
- Closed year-round to sport fishing.
 Below the highway:
 - · Coho salmon: 2 per day, year-round.





SACRAMENTO RIVER: ﷺ Coho salmon: 2 per day, year-round.

SALTERY COVE STREAMS:

· Open to sport fishing year-round.

Salmon (other than king salmon): 5 per day, 5 in possession, only 2 fish may be coho salmon, but all 5 fish may be sockeye salmon. continued



Fly fishing success at Saltery Creek.

SPECIAL REGULATIONS -KODIAK ISLAND REMOTE ZONE

AYAKULIK RIVER:

- Open to sport fishing year-round for species other than king salmon.
- January 1-July 25: Open to king salmon fishing.

DOG SALMON DRAINAGE (including Frazer Lake):

- Open to sport fishing year-round for species other than king salmon.
- January 1-July 25:
 - Catch-and-release fishing for king salmon only. All king salmon caught may not be removed from the water and must be released immediately.
 - The use of bait is prohibited for all species.
- Dog Salmon River from the Frazer Fish Pass Weir to an ADF&G marker 200 yards downstream:
 - June 1-August 31: Closed to all sport fishing.

KARLUK RIVER:

- Open to sport fishing year-round for species other than king salmon.
- January 1-July 25: Open to king salmon fishing.

LITTLE KITOI LAKE AND CREEK:

- Open to sport fishing year-round for species other than salmon.
- October 1-August 14: Open to all salmon fishing.

KODIAK ROAD ZONE SPORT FISHING ENHANCEMENT PROJECTS

The Alaska Department of Fish and Game annually funds numerous fisheries enhancement projects throughout Alaska in order to increase the abundance and diversity of fish species available to anglers. On Kodiak Island, several enhanced sport fisheries are maintained in Road Zone waters and include populations of anadromous king salmon, plus anadromous coho salmon and resident rainbow trout. Hatchery raised king salmon can be caught from mid-June through early August at the American and Olds river drainages and Salonie Creek. Anadromous coho salmon return to Monashka and Pillar creeks, Mill Bay and Mission Beach from early August through the end of September. Rainbow trout annually stocked in 17 Road Zone lakes are available to anglers year-round and can be fished through the ice when safe conditions exist.

Stocked location maps are available from the Kodiak ADF&G office and are also available online at www.adfg.alaska.gov/SF_Lakes/

Additional information on Kodiak and other sport fisheries enhancement activities can be found on the Division of Sport Fish website at http://www. adfg.alaska.gov/index.cfm?adfg=fishingSport.main

KODIAK ROAD ZONE STOCKED AREAS



SPECIES STOCKED SS = Silver (coho) salmon RT = Rainbow Trout KS = King (Chinook) salmon

STOCKED LAKES AND BEACHES ON THE KODIAK ROAD SYSTEM

LOCATION	SS	RT	KS
Monashka Creek	*		
Pillar Creek	*		
Abercrombie Lake		*	
Mill Bay	*		
Island and Dark Lakes		*	
Big/Lilly Lake		*	
Long Lake		*	
Tanignak Lake		*	
Dolgoi Lake		*	
Lilly Pond		*	
Lee Lake		*	
Caroline, Aurel, and Cicely Lakes		*	
Salonie Creek			*
Dragonfly Lake		*	
Horseshoe Lake		*	
Heitman Lake		*	
American River			*
Olds River			*
Bull Lake		*	
East Twin Lake		*	
Mission Beach	*		