#### General Regulations - Kodiak Island Fresh Water

Inclusive waters: All drainages of the Kodiak and Afognak Island groups.

- **Kodiak Island Road Zone:** All fresh waters of Kodiak Island that are east of a line extending south from Crag Point on the west side of Anton Larsen Bay to the westernmost point of Saltery Cove, including the waters of Woody and Long. See map on page 27.
- Kodiak Island Remote Zone: All drainages outside of the Kodiak Island Road Zone.

#### The fresh water fishing season for all species is open year-round unless otherwise noted below.

#### **KING SALMON**

- 20 inches or longer: 2 per day, 2 in possession. Annual limit of 5 fish. Harvest record required. See page 5 for recording instructions.
- Less than 20 inches: 10 per day, 10 in possession.

#### **OTHER SALMON**

- Kodiak Remote Zone:
  - 20 inches or longer (total combination of all species): 5 per day, 10 in possession.
  - Less than 20 inches: 10 per day, 10 in possession.
- Kodiak Road Zone:
  - 20 inches or longer (total combination of all species): 5 per day, 5 in possession.
    - Only 2 of which may be sockeye salmon
    - Only 2 of which may be coho salmon prior to September 16, and only 1 of which may be a coho salmon from September 16-December 31 (*see special regulations for stocked areas on pages 27-28*).
  - Less than 20 inches: 10 per day, 10 in possession.

#### **RAINBOW/STEELHEAD TROUT**

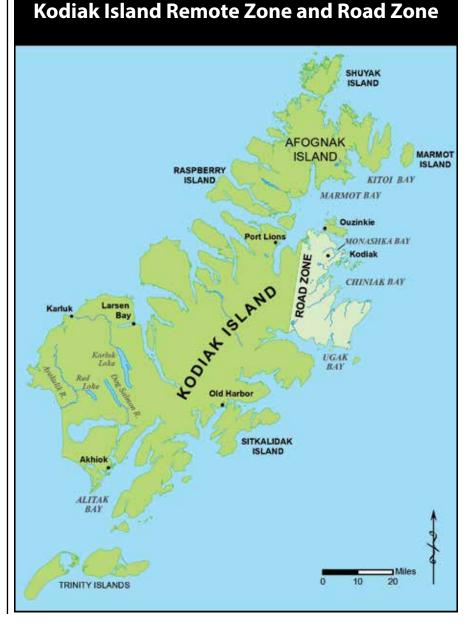
- Kodiak Remote Zone:
  - 2 per day, 2 in possession, only 1 of which may be 20 inches or longer.
    - 20 inches or longer: Annual limit of 2 fish. Harvest record required. See page 5 for recording instructions.
- Kodiak Road Zone:
  - No retention. All rainbow/steelhead trout caught must be released immediately (there are exceptions for stocked lakes, see special regulations that follow and the list of stocked lakes on page 29). Bait restrictions apply, see the special regulations.

#### **DOLLY VARDEN AND ARCTIC GRAYLING**

• 10 per day, 10 in possession.

#### **OTHER SPECIES**

No limit.



# \_ .\_ .\_

#### Methods and Means - Kodiak Island Road Zone

#### **Bait Restriction:**

- In all fresh waters of the Kodiak Road Zone:
  - November 1–April 30: Only unbaited, artificial lures or flies may be used (this does not apply to Road Zone stocked lakes and Chiniak and Barry Lagoons).

### Special Regulations - Kodiak Island Road Zone

#### Abercrombie (Gertrude) Lake:

- Open to fishing year-round.
- Rainbow trout limits: 10 per day, 10 in possession, only 1 of which may be 20 inches or longer. No annual limit.

#### Aurel Lake:

- Open to fishing year-round.
- Rainbow trout limits: 10 per day, 10 in possession, only 1 of which may be 20 inches or longer. No annual limit.

#### Big Lake (Lilly/Kings Diner):

- Open to fishing year-round.
- Rainbow trout limits: 10 per day, 10 in possession, only 1 of which may be 20 inches or longer. No annual limit.

#### Bull Lake:

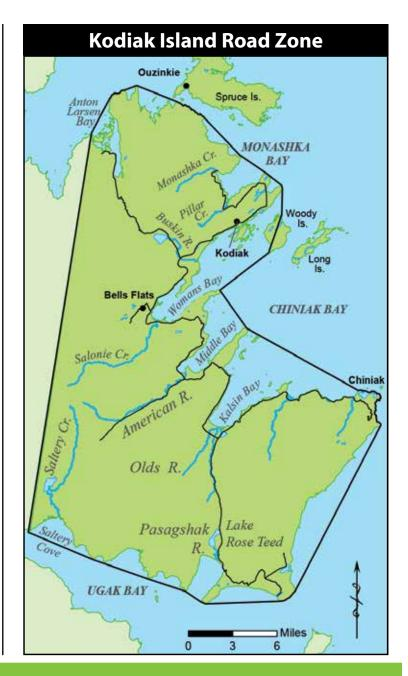
- Open to fishing year-round.
- Rainbow trout limits: 10 per day, 10 in possession, only 1 of which may be 20 inches or longer. No annual limit.

### Caroline Lake:

- Open to fishing year-round.
- Rainbow trout limits: 10 per day, 10 in possession, only 1 of which may be 20 inches or longer. No annual limit.

#### Cicely Lake:

- Open to fishing year-round.
- Rainbow trout limits: 10 per day, 10 in possession, only 1 of which may be 20 inches or longer. No annual limit.



## KODIAK ISLAND FRESH WATER

#### Dark Lake:

- Open to fishing year-round.
- Rainbow trout limits: 10 per day, 10 in possession, only 1 of which may be 20 inches or longer. No annual limit.

#### Dolgoi Lake:

- Open to fishing year-round.
- Rainbow trout limits: 10 per day, 10 in possession, only 1 of which may be 20 inches or longer. No annual limit.

### **Dragonfly Lake:**

- Open to fishing year-round.
- Rainbow trout limits: 10 per day, 10 in possession, only 1 of which may be 20 inches or longer. No annual limit.

## East Twin Lake:

- Open to fishing year-round.
- Rainbow trout limits: 10 per day, 10 in possession, only 1 of which may be 20 inches or longer. No annual limit.

### <u>Heitman Lake:</u>

- Open to fishing year-round.
- Rainbow trout limits: 10 per day, 10 in possession, only 1 of which may be 20 inches or longer. No annual limit.

## Horseshoe Lake:

- Open to fishing year-round.
- Rainbow trout limits: 10 per day, 10 in possession, only 1 of which may be 20 inches or longer. No annual limit.

## Island Lake:

- Open to fishing year-round.
- Rainbow trout limits: 10 per day, 10 in possession, only 1 of which may be 20 inches or longer. No annual limit.

## Island Lake Creek/Mill Bay:

- Open to fishing year-round for species other than salmon.
- Island Lake Creek is closed year-round to salmon fishing.
- Mill Bay coho salmon bag limit is 2 per day, year-round.
- <u>September 16–July 31:</u> Snagging is allowed in Mill Bay.

## Kalsin Pond Outlet Stream—from the Chiniak

Highway culvert downstream approximately 150 feet to an ADF&G marker:

Closed year-round to sport fishing.

#### Lee Lake:

- Open to fishing year-round.
- Rainbow trout limits: 10 per day, 10 in possession, only 1 of which may be 20 inches or longer. No annual limit.

### Lily Pond (Nyman's Peninsula Lake):

- Open to fishing year-round.
- Rainbow trout limits: 10 per day, 10 in possession, only 1 of which may be 20 inches or longer. No annual limit.

## Long Lake:

- Open to fishing year-round.
- Rainbow trout limits: 10 per day, 10 in possession, only 1 of which may be 20 inches or longer. No annual limit.

## Mission Beach:

- Open to fishing year-round.
- Coho salmon bag limit is 2 per day, year-round.
- September 16–July 31: Snagging is allowed.

## Monashka Creek:

- Closed year-round to sport fishing upstream of the ADF&G regulatory markers located approximately 50 yards upstream of the Monashka Highway.
- Coho salmon bag limit is 2 per day, year-round in all other waters of Monashka Creek.

# Pillar Creek:

- Closed year-round to all fishing above the highway.
- Coho salmon bag limit is 2 per day year-round below the highway.

## Saltery Cove streams:

- Open to fishing year-round.
- Only 2 fish of the 5 salmon bag limit (for salmon other than king salmon) may be coho salmon prior to September 15, and only 1 may be a coho salmon from September 16–December 31; all 5 may be sockeye salmon.

## <u> Tanignak Lake:</u>

- Open to fishing year-round.
- Rainbow trout limits: 10 per day, 10 in possession, only 1 of which may be 20 inches or longer. No annual limit.

## Kodiak Island Remote Zone -Special Regulations

## Ayakulik River:

- Open to fishing year-round for species other than king salmon.
- January 1–July 25: Open to fishing for king salmon.

## Dog Salmon drainage (including Frazer Lake):

- Open to fishing year-round for species other than king salmon.
- January 1–July 25:
  - Open to fishing for king salmon.
  - The use of bait is prohibited for any species.
- **Dog Salmon River** from the Frazer Fish Pass Weir to an ADF&G marker 200 yards downstream:
  - Closed to sport fishing June 1 August 31.

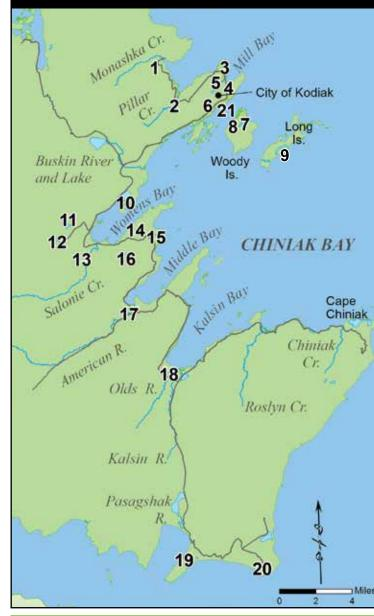
## Karluk River:

- Open to fishing year-round for species other than king salmon.
- January 1–July 25: Open to fishing for king salmon.

## Little Kitoi Lake and Creek:

- Open to fishing year-round for species other than salmon.
- October 1–August 14: Open to fishing for salmon.

# **Stocking Areas Kodiak Road Zone**



#### **Kodiak Road Zone Sport Fishing Enhancement Projects**

The Department of Fish and Game annually funds numerous fisheries enhancement projects throughout Alaska in order to increase the abundance and diversity of fish species available to anglers. On Kodiak Island, several enhanced sport fisheries are maintained in Road Zone waters and include populations of anadromous king salmon, plus anadromous coho salmon and resident rainbow trout. Hatchery raised king salmon can be caught from mid-June through early August at the American and Olds river drainages and Salonie Creek. Anadromous coho salmon return to Monashka and Pillar creeks, Mill Bay and Mission Beach from early August through the end of September. Rainbow trout annually stocked in 17 Road Zone lakes are available to anglers year-round and can be fished through the ice when safe conditions exist.

• Stocked location maps are available from the Kodiak ADF&G office and also online:

http://www.adfg.alaska.gov/index.cfm?adfg=fishingSport.region&StockingAreaID=8

 Additional information on Kodiak and other sport fisheries enhancement activities can be found at the Division of Sport Fish website: <u>http://www.adfg.alaska.gov/index.</u> <u>cfm?adfg=fishingSport.main</u>



Stocked Lakes and Beaches on the Kodiak Road System			
Location	SS	RT	KS
1) Monashka Creek			
2) Pillar Creek			
3) Abercrombie Lake			
4) Mill Bay			
5) Island and Dark Lakes			
6) Big/Lilly Lake			
7) Long Lake			
8) Tanignak			
9) Dolgoi Lake			
10) Lilly Pond			
11) Lee Lake			
12) Caroline, Aurel & Cicely Lake			
13) Salonie Creek			
14) Dragonfly Lake			
15) Horseshoe Lake			
16) Heitman Lake			
17) American River			
18) Olds River			
19) Bull Lake			
20) East Twin Lake			
21) Mission Beach			
SS = Silver (coho) Salmon RT = Rainbow T	rout KS	5 = King S	Salmon

KODIAK ISLAND FRESH WATER