


Governing general, subsistence, and commercial uses of Alaska's wildlife





The regulations in this publication are taken from Title 5, Alaska Administrative Code and Title 16 of Alaska Statutes, both available for inspection at any Alaska Department of Fish and Game office. Other sections of Title 5, Alaska Administrative Code are included in the following publications: Alaska Trapping Regulations, Alaska Migratory Bird Hunting Regulations, and Predator Control Supplements. These publications are also available at all Alaska Department of Fish and Game offices or at: https://doi.org/10.1007/journal.org/

This publication is an interpretive summary of the Alaska Hunting Regulations and contains rules, which affect most hunters, which have been simplified for your convenience. It is not a legal document and it is not quoted verbatim from state law. For further details, consult your local Alaska Department of Fish and Game (ADF&G), Division of Wildlife Conservation representative.

GOVERNOR OF ALASKA

Mike Dunleavy

COMMISSIONER OF FISH AND GAME

Doug Vincent-Lang

DIRECTOR OF WILDLIFE CONSERVATION

Ryan Scott

ADF&G BOARD OF GAME MEMBERS

Jake Fletcher	Talkeetna
Stosh Hoffman	Bethel
Al Barrette	Fairbanks
Dave Lorring	Fairbanks
Jim Baichtal	Thorne Bay
Jake Garner	Anchorage
Carri Ann Mueller	Palmer



Scan the QR code to download the ADFG Mobile App today!

Sport fishing and hunting regulations and much more!

Photo on the cover: Luke Hayes with his first big game animal, taken during the Fortymile Caribou Youth Hunt.

Photographs seen throughout this publication have been used with permission from the owners. Photographs submitted cannot always be used and must be accompanied by an accurate hunt description that can be verified, along with permission from the photographer for their use, and contact information for both the hunter and the photographer.

For information on submitting photos, see https://alaska.gov/go/OAM6.

This publication, released by the Alaska Department of Fish and Game, was produced at a cost of \$0.45 per copy to provide hunting regulations to the public, and was printed by Anchorage Printing. (AS 44.99.210).

The State of Alaska is an Affirmative Action/Equal Opportunity Employer. Contact the Division of Wildlife Conservation at (907) 465-4190 for alternative formats of this publication.

Comments or questions regarding this publication may be emailed to natalie.weber@alaska.gov.

Office Locations	ADF&G Wildlife Conservation:	ADPS Alaska Wildlife Troopers:
Anchor Point		(907) 235-8239
Anchorage	(907) 267-2257	(907) 352-5401
Aniak		(907) 675-4398
Bethel	(907) 543-2839	(907) 543-2294
Cantwell		(907) 768-4050
Coldfoot		(907) 678-5211
Cordova	(907) 424-3215	(907) 424-3184
Craig	(907) 826-2561	(907) 826-2291
Delta Junction	(907) 895-4484	(907) 895-4681
Dillingham	(907) 842-2334	(907) 842-5351
Douglas	(907) 465-4265	
Dutch Harbor		(907) 581-1432
Fairbanks	(907) 459-7206	(907) 451-5100
Galena	(907) 656-1345	
Girdwood		(907) 352-5401
Glennallen	(907) 822-3461	(907) 822-3263
Haines		(907) 766-2533
Homer	(907) 235-8191	
Hoonah		(907) 945-3620
Juneau		(907) 465-4000
Ketchikan	(907) 225-2475	(907) 225-5111
King Salmon	(907) 246-3340	(907) 246-3307
Kodiak	(907) 486-1880	(907) 486-4762
Kotzebue	(907) 442-3420	(907) 442-3241
Mat-Su West		(907) 352-5401
McGrath	(907) 524-3323	(907) 524-3222
Nome	(907) 443-2271	(907) 443-2429
Palmer	(907) 746-6322	(907) 745-4247
Petersburg	(907) 772-3801	(907) 772-3983
St. Marys		(907) 543-2294
Seward		(907) 224-3935
Sitka	(907) 747-5449	(907) 747-3254
Soldotna	(907) 262-9368	(907) 262-4573
Tok	(907) 883-2971	(907) 883-4471
Utqiagvik	(907) 852-3464	
Valdez		(907) 835-4307
Wrangell		(907) 874-3215

Alaska Wildlife Troopers in the Department of Public Safety enforce the hunting regulations outlined in this summary booklet. If you have witnessed a violation, please call the office nearest you from the list above or the Alaska Fish and Wildlife Safeguard toll-free at 1-800-478-3377 or text "AKTIPS" to 847411.

Dear Alaskan Hunters,

I came to Alaska in 1983, searching for opportunities and with a desire to explore our State's great wilderness. As your Governor and fellow hunter and outdoorsman, I am committed to supporting Alaskans' hunting opportunities.

The regulations in this book protect our resources so our children and grandchildren can grow up with the same outdoor opportunities we inherited. The licenses, tags, and permits we purchase fund game-management, conservation, and wildlife research programs that support hunting and recreation for all Alaskans, helping ensure

we can pass our traditions on to the next generation. The staff at Alaska's Department of Fish and Game are standing by to assist you, if you have any questions.

We are blessed to live in this State, and I hope you will join me in the field this fall for your own great Alaskan hunting adventure. Stay safe and look out for each other. Happy hunting!

Sincerely,

Mike Dunleavy

Governor



Governor Dunleavy with lifelong Alaskan Israel Payton's incredible 80 inch bull moose. Harvested in 2017, the moose placed #2 in the all-time record book.

Dear Fellow Alaskan Hunters,

It is that time of year again and the 2025-2026 Alaska Hunting Regulations are out and available. The regulations booklet is intended to assist you in understanding Alaska's hunting regulations by location, species, and season. Sometimes it can be daunting to sort out all the information, so I encourage you to stop by or call any of our Division of Wildlife Conservation Regional and Area wildlife offices for assistance (see page 2 for contact information).

Both Alaskan and visiting hunters are making plans for their fall hunting adventures. While waiting for hunting seasons to open I encourage all Alaskans to take advantage of the summer opportunities to see and enjoy our wildlife. As Alaskans we are truly fortunate to have world-class wildlife resources; so much so that hunters and wildlife enthusiasts from far and wide visit our state each year.

Hunters and trappers play a significant role in the success of wildlife management in Alaska. From observations in the field, mentoring new hunters, and providing funding from the purchase of licenses, locking tags, and firearms and ammunition, hunters and trappers are essential to wildlife management in Alaska. This funding is used to ensure

wildlife resources are appropriately managed through Survey & Inventory work, wildlife research, reintroductions such as wood bison, and to provide access to many locations across the state. Wildlife management and stewardship only happens with help from all Alaskans.

Whether you are hunting for moose, caribou, or deer for food for yourself, or others, or are embarking on that once in a lifetime hunt, I hope this season provides you with great memories and enjoyment.

Be Safe, Have Fun & Good Hunting!

Ryan Scott, Director

Division of Wildlife Conservation



Ryan Scott at the wood bison release and holding site, next to the Tanana River.

How Alaska's Hunting Regulations are Changed

Alaska has a very public process of setting hunting regulations. The Board of Game determines the hunting regulations and meets at least twice a year. The board deals with topics on a rotating basis. When the agenda for the next meeting is set, the board issues a "Call for Proposals," which is sent to various agencies, groups, individuals, and is published online and in Alaska newspapers.

Advisory committees were created to provide a local forum to discuss and make recommendations on fish and wildlife issues before the board. There are currently 84 local fish and game advisory committees. Advisory committees meet and develop proposals relating to the committee's concerns, and meet after all proposals are published to comment and provide reasons opposing or supporting proposals.

Any individual or group in the state can propose a change in a hunting regulation:

- You can submit a proposal online at https://www.adfg.alaska.gov/index.cfm?adfg=gameboard.main or use the printed proposal form available at local ADF&G offices or boards support section.
- Use clear and concise wording on your proposal.
- State the Alaska Administrative Code number (for example, 5 AAC 92.990)
 for the regulation you want to change, or provide the general heading and
 page number in the present regulation book.
- State the problem you are trying to correct and list the reasons why you want the regulation changed.
- · Submit your proposal before the deadline.
- Questions? Call Boards Support at (907) 465-4110 or (907) 267-2354.

Following is a list of species referenced in this book, together with the section of Alaska Administrative Code that addresses seasons and bag limits for each species (5 AAC 85.xxx; for example, 5 AAC 85.015 pertains to black bear.)

bison(.010)
black bear(.015)
brown/grizzly bear(.020)
caribou(.025)
deer(.030)
elk(.035)
goat(.040)
moose(.045)
musk oxen(.050)
Dall sheep(.055)
wolf(.056)
wolverine(.057)
fur animals(.060)
small game(.065)
unclassified game(.070)
deleterious exotic wildlife(.075)

Join the email list to receive notices for meetings, regulation changes, proposals, and other information from the Board of Game. Visit hunt.alaska.gov to sign up!

If an Alaska Wildlife Trooper, Alaska State Trooper, police officer, or authorized Alaska Department of Fish and Game (ADF&G) employee asks to see your license, locking-tags, harvest tickets, permits, game, or any equipment used to take game, you must show any or all of these items.

Plan ahead now - what's happening and when?

July

- New hunting regulation books are available
- New harvest tickets for the regulatory year are available

November

- Drawing and Subsistence supplements are available
- Agenda Change Requests are due November 1 for the upcoming Board of Game meetings

December

 Online permit applications (Drawing and Subsistence) due by 5 p.m. (AKST) on December 15, 2025

January

- Board of Game work session, January 22, 2026 in Wrangell
- Board of Game meeting, Southeast Region, January 23-27, 2026 in Wrangell

January (continued)

 New hunting licenses and big game locking-tags are available

February

• Drawing and Subsistence permits awarded

March

- Undersubscribed Drawing permits announced
- Board of Game meeting, Southcentral Region, March 20-25, 2026 in Kodiak

April

 Proposals for winter 2026-2027 Board of Game meetings (Western Arctic, and Interior and Eastern Arctic regions) are due by end of the month

MAJOR CHANGES IN 2025-2026 REGULATIONS

This is a summary of changes adopted by the Alaska Board of Game for regulatory year 2025-2026. This is not a comprehensive list of all the detailed changes. It is your responsibility to read the Alaska Hunting Regulations carefully for complete information. Changes to existing hunts and new hunts are shown in red throughout this regulation book.

BROWN BEAR

Units 9D and 9E, RB368: lengthened season.

Units 9D and 9E, RB370: lengthened nonresident season.

Unit 13: increased bag limit to two bears every regulatory year.

Units 14A and 14B: lengthened season.

Unit 17: lengthened season.

CARIBOU

Unit 9D: lengthened season.

MOOSE

Unit 17A, DM570: lengthened season.

SHEEP

Statewide: extended the dates that prohibit the use of aircraft to locate sheep or direct hunters to sheep to Aug 1-Sept 20.

Unit 19C: closed the resident general season.

WOLVERINE

Unit 9: shortened season.

FUR ANIMALS

Unit 10, Pribilof Islands: shortened season and reduced nonresident bag limit for Arctic fox.

SMALL GAME

Unit 9 and 17, Alaska hare: closed season Unit 13B, ptarmigan: shortened season.

GAME MANAGEMENT UNITS & AREAS

Units 25: changed the boundary of Units 25C and 25D to the Steese Hwy between milepost 147 and Circle.

Unit 20E, Ladue Controlled Use Area: defined the beginning and end of the Nine Mile trail.

HUNTER EDUCATION

Statewide: added requirement for nonresident moose hunters to successfully complete a Nonresident Moose Hunting Orientation course prior to hunting.

Statewide: added requirement for goat hunters to successfully complete the Mountain Goat Identification quiz prior to hunting.

Statewide: beginning July 1, 2026, a person must have successfully completed a department-approved hunter orientation course before sheep hunting in any general season harvest ticket hunt from Aug 10-Sept 20, where the bag limit is one ram with full-curl horn or larger.

MISCELLANEOUS

Statewide: allowed proxy hunting for bison.

Statewide: allowed the Transfer of Possession Form to be captured digitally.



Table of Contents

How Alaska's Hunting Regulations are Changed4
Major changes in 2025-2026 Regulations5
Hunting seasons, types of hunts, and other resources7
Know who owns the land where you plan to hunt8
Licenses and big game locking-tags: Alaska resident
Proxy hunting12
Hunter Education Requirements
Youth Hunting13
General season hunts - harvest tickets and reports14
Permit hunts - permit tickets and reports15
Bag limit16
Sealing requirements
Emergency taking of game16
Use of game17
Hunting restrictions: General hunting restrictions for all game
Weapons restricted hunts
Exporting meat or other wildlife parts21
Transporting requirements21
Transfer of Possession
Firearms advisory for nonresident aliens21
Canadian firearms restrictions21
Meat care and salvage:22Salvage and possession of game.22Proper meat care.23Wildlife Parasites and Diseases.23
Bears:
Important information for all bear hunters
Brown/grizzly bear subsistence hunting25
Other bear regulations
Black bear salvage requirements
Deer in Alaska28
Identifying legal animals: 29 Moose
Definitions
Common violations
Illegal take of game
Maximum Weights of Alaska Species

Map of Alaska Game Management Units	37
How to Read the Unit Pages Correctly	38
Game Management Unit maps, seasons, and bag limits:	
Unit 1: Southeast Mainland	39
Unit 2: Prince of Wales Island	
Unit 3: Petersburg-Wrangell	
Unit 4: Admiralty-Baranof-Chichagof Islands	50
Unit 5: Yakutat	
Unit 6: North Gulf Coast-Prince William Sound	55
Unit 7: Seward	58
Unit 8: Kodiak-Shelikof	61
Unit 9: Alaska Peninsula	64
Unit 10: Aleutian Islands	68
Unit 11: Wrangell Mountains-Chitina River	69
Unit 12: Upper Tanana-White River	
Unit 13: Nelchina-Upper Susitna	
Unit 14A,14B: Matanuska-Susitna Valley	79
Unit 14C: Anchorage-Eagle River	
Unit 15: Kenai	
Unit 16: Lower Susitna	
Unit 17: Bristol Bay	94
Unit 18: Yukon-Kuskokwim Delta	
Unit 19: McGrath	
Unit 20: Fairbanks-Central Tanana	
Wing Collection information.	
Unit 21: Middle Yukon	
Unit 22: Seward Peninsula-Norton Sound	
Unit 23: Kotzebue Sound-Chukchi Sea-Arctic Ocean	
Unit 24: Koyukuk	
Unit 25: Upper Yukon	132
Unit 26: Arctic Slope	136
Seasons and bag limits for:	
Fur Animals	140
Small Game	141
Unclassified Game	142
Deleterious Exotic Wildlife	142
Transfer of Possession Form	143
Alaska Fish and Wildlife Safeguard	144



Natalie and Korey Holland on a moose hunt.

Hunting seasons, types of hunts, and other resources

Hunting seasons and bag limits for big game are listed by unit on pages 39-139 of this book. Hunting seasons and bag limits for other game are listed on pages 140-142. If the species is not listed, you MAY NOT hunt that species.

Sometimes seasons need to be changed on short notice. When this happens, ADF&G issues emergency orders to protect a wildlife resource. Emergency orders are as legally binding as regulations adopted by the Board of Game and statutes adopted by the legislature. Emergency orders are posted at ADF&G offices and at: hunt.alaska.gov

Not familiar with this book?

First, read the statewide general information on pages 7-38.

Game Management Unit (unit) descriptions for each area of the state are listed beginning on page 39. In each unit listing, you will find the big game species you may hunt as well as the bag limits and seasons for each species. A map of each unit is included for your reference. At the beginning of each set of unit pages, or on the map for that unit, restricted areas are clearly listed. Here you will learn which areas of that unit have restrictions, or are closed to hunting, or where methods of access are controlled by state Board of Game regulation. Remember, these restrictions are in addition to any restrictions imposed by landowners (e.g., private or federal).

Make your hunt a legal hunt

When planning a hunt, you should determine the following details and be certain you understand the ADF&G definition of each, as all these components play a factor in ensuring your hunt is legal.

- Who is going to hunt? (Are you a resident, nonresident, nonresident alien, youth hunter, or a disabled hunter?)
- Where do you plan to hunt? (Which unit, which subunit? Is your hunt in a restricted area?)
- How are you going to hunt? (Are there weapons restrictions or access restrictions?)
- What species do you want to hunt? (Is there an open season for that species in the area you wish to hunt?)
- When do you plan to hunt? (Seasons)
- What is the legal animal? (Bull, cow, horn or antler restrictions?)

Hunting seasons

There are hunting seasons for residents and nonresidents. Hunts are open to residents (R), nonresidents (N), and both residents and nonresidents (B), as shown in the far left column of the unit pages. See page 38 for an example of the format.

Nonresidents are allowed to hunt when there is enough game to allow everyone to participate. When there isn't enough game, nonresident hunters are restricted or eliminated first. If more restrictions are necessary, seasons and bag limits may be reduced or eliminated for some residents.

Types of hunts:

General Season
Drawing
Registration
Tier I/II
Community Subsistence Harvest
Targeted

More information on each type of hunt can be found on pages 14 and 15.

Reporting your harvest

To protect, conserve, and enhance our wildlife populations in Alaska, ADF&G needs to know how many animals are taken by hunters. ADF&G collects harvest information using a variety of methods.

Harvest reports are used in some general season hunts, permit reports are used in permit hunts, and sealing information is collected for certain species.

ADF&G requires hunters to return harvest and permit reports even when they did not hunt or no game was taken, in order to help measure hunting pressure and hunter effort. You can find more information regarding harvest and permit tickets and reports on pages 14 and 15.

Remember, ignorance is no excuse; YOU MUST KNOW THE LAW! Read and understand the hunting regulations BEFORE YOU HUNT. If you violate a game law, YOU ARE RESPONSIBLE FOR YOUR ACTIONS.

Other information sources

Each fall, we publish additional information regarding Drawing and Subsistence (Tier I/II and Community Subsistence Harvest) hunts in separate supplements available online, at ADF&G offices, and vendors. For more information on these hunts, see page 15.

Migratory game bird (waterfowl) hunting regulations are available in mid-August at ADF&G offices and vendors. To take waterfowl, if you are 18 years of age or older, you must have a hunting license, state and federal duck stamps (some exceptions apply, see the current waterfowl regulations for duck stamp requirements), and follow the seasons, bag limits, and methods and means permitted.

Marine mammal harvest is controlled by the federal government. For information on hunting walrus, polar bears, and sea otters, contact the U.S. Fish and Wildlife Service at (907) 786-3311. For information on hunting seals, sea lions, and beluga whales, contact the National Marine Fisheries Service at 1-800-853-1964.

For information on obtaining a copy of the federal subsistence regulations, see page 8.

Hunter Harassment Law

It is against state law (AS 16.05.790) to intentionally obstruct or hinder another person's lawful hunting, fishing, trapping or viewing of fish and game. Illegal activities include positioning one's self in a location where human presence may alter the behavior of fish or game another person is pursuing. It is also illegal to create a sight, sound, smell, or physical stimulus to alter the behavior of fish and game another person is attempting to take.

The law does not prohibit lawful competitive practices among hunters, fishermen, or trappers. Violators of this statute are subject to a fine of up to \$500 and/or up to 30 days in jail.

Know who owns the land where you plan to hunt

Land ownership and public access information

The U.S. Bureau of Land Management (BLM) and the Alaska Department of Natural Resources (DNR) maintain general land status records. Both also maintain records agencies indicating the availability of public access (roads, trails, campsites) that can be used to reach public lands and waters. Access and use of the State of Alaska's navigable and public waters is protected under the state constitution and statutes. Use of these waters, below the ordinary high-water mark, does not require a permit from the upland owner. For more information on land status and access contact: BLM Public Information Center (907) 271-5960; DNR Public Information Center (907) 269-8400 or visit DNR's website at https://mapper.dnr.alaska.gov/

Digital maps that display land ownership are also available commercially for GPS units and mobile devices.

State lands

State lands are open to hunting unless they are closed by state, local, or municipal laws.

State Park lands

Parts of the state park system are open to hunting. Laws about the discharge of firearms and land use regulations vary from park to park. For information call the DNR Public Information Center at (907) 269-8400.

State Refuge lands

Most state refuge lands are open to hunting, but there may be access or registration requirements. For more information call the ADF&G office nearest the refuge where you plan to hunt

Federal public lands

Subject to federal restrictions and closures, most federal public lands are open to hunting under state regulations; however, National Parks and National Park Monuments are closed to hunting except by those eligible under National Park Service regulations.

Additionally, a symbol in this book indicates other federal regulations may apply, and can be found in the Unit pages when applicable. If you are planning to hunt on federal lands consult the federal

subsistence regulations. Calling federal agencies is also advised as in-season closures can occur at any time and may not be reflected in their biennial regulatory publication.

For more information or a copy of the federal subsistence regulations, contact the U.S. Department of Interior, Office of Subsistence Management by phone 1-800-478-1456, by email

<u>subsistence@ios.doi.gov</u>, or visit their website at

https://www.doi.gov/subsistence/osm You may also contact the following agencies by phone:

National Parks and Preserves: National Park Service (907) 644-3509

> National Wildlife Refuges: U.S. Fish and Wildlife Service 1-800-478-1456

National Recreation Areas: Bureau of Land Management (907) 271-5960

National Forests: U.S. Forest Service (907) 586-8806

Local restrictions

Local, municipal, or federal governments may prohibit the discharge of firearms or access to an area. Check with the agency with jurisdiction for more information.

Private lands

State hunting regulations apply to private land, but do not guarantee access. Most of Alaska's land is in public ownership and managed by federal or state agencies. However, a significant portion of the state is in individual or corporate ownership. If you intend to hunt on private lands in Alaska, make sure you have permission from the landowner.

Regional Native Corporation lands

The largest private landowners in the state are Native village and regional corporations. If you wish to hunt on these private lands, you must contact the appropriate land management office to determine if a land use permit and/or fees are required. Some of these lands are closed to use by non-shareholders. Many corporations have land status maps available. See table below:

Native Corporation lands contact information		
		1
Unit	Corporation	Phone
1-5	Sealaska	(907) 586-1512
6-7	Chugach	(907) 563-8866
8	Koniag	(907) 486-2530
0	Afognak	(907) 486-6014
9, 17	Bristol Bay	(907) 278-3602
10	Aleut	(907) 561-4300
11, 13	Ahtna	(907) 822-3476
14-16	Cook Inlet	(907) 274-8638
18-19, 21	Calista	(907) 279-5516
12, 19-21 & 24-25	Doyon	(907) 459-2030
22	Bering Strait	(907) 443-5252
23	NANA	(907) 442-3301
26	Arctic Slope	(907) 852-8633

Military lands

Civilians are allowed to hunt on some military lands. Hunters must obtain a recreation access permit prior to entering military lands. Access may be closed on short notice, and an access fee may be charged. All designated impact areas are permanently closed to access because unexploded ordnance (UXO) may be present in the area. Contact the Alaska State Troopers at (907) 451-5100 to report potential UXO. See box below for more information.

Military contact information Eielson AFB(907) 377-5182
Ft. Wainwright and Donnelly Training Area information can be found at: https://usartrak.isportsman.net
Joint Base Elmendorf Richardson (JBER)(907) 552-9453
(907) 552-8609 https://jber.recaccess.com/

Alaska resident licenses and big game locking-tags
Big game locking-tags, not to be confused with harvest tickets (shown on page 14), are numbered metal locking objects that must be purchased prior to hunting. Resident locking-tags are not required for most species. In areas where a locking-tag is required, it must be locked on a part of the animal required to be salvaged (skull, hide, or meat) prior to leaving the kill site and must remain there until the animal is prepared for storage, consumed, or exported. Harvest tickets or permits may also be required prior to hunting.

An Alaska resident is...

- •a person (including an alien) who is physically present in Alaska with the intent to remain indefinitely and make a home here, has maintained that person's domicile in Alaska for the 12 consecutive months immediately preceding the application for a license, and is not claiming residency or obtaining benefits under a claim of residency in another state, territory, or country; OR
- •a member of the military service or U.S. Coast Guard who has been stationed in Alaska for the 12 consecutive months immediately preceding the application for a license: OR
- •a dependent of a resident member of the military service or U.S. Coast Guard who has lived in Alaska for the 12 consecutive months immediately preceding the application for a license.

A person who does not otherwise qualify as a resident may not qualify by virtue of an interest in an Alaska business.

If you have any questions about your residency call your local Alaska Wildlife Troopers (phone numbers on page 2).

Alaska residents ages 17 years or younger are not required to possess a license to hunt. Alaska residents ages 18 years or older must possess a valid license to hunt. Alaska residents ages 60 years or older may apply for a free permanent identification card in lieu of a license. In addition to a license, all hunters must carry any required harvest tickets, permits, lockingtag(s) and duck stamps while hunting. Children under 10 years old are not allowed to have their own harvest tickets or permits. (See youth hunting information, page 13.)

Resident license fees	
Hunting	\$45
Trapping	\$25
Hunting/trapping	
Hunting/sportfishing	\$60
Hunting/trapping/sport fishing	\$85
Low-income	
Waterfowl stamp	\$10
-	

Licenses and big game locking-tags are available online at: hunt.alaska.gov

Resident license requirements:

<u>vou</u> <u>will need...</u> If you are... 17 or under... no license required 18-59... license required free permanent ID 60 or over...

Resident locking-tags

Residents hunting for most species are not required to obtain a locking-tag. but may be required to obtain a harvest ticket or permit.

Residents must possess a locking-tag before hunting brown/grizzly bears some locations (see locking-tag requirements for bears, page 24).

Residents must possess a lockingbefore hunting muskox nonsubsistence hunts; residents hunting muskox in Units 18, 21D, 24D, and 26B must pay the appropriate locking-tag fee. A locking-tag is not required for residents hunting muskox in subsistence hunts in Units 22, 23, and 26.

Resident locking-tag fees

Brown/grizzlybear.....\$25

Muskox nonsubsistence hunts:

• Unit 18 Drawing......\$500 Registration.....\$25

• Unit 21D, 24D, 26B Drawing.....\$500

Buying your licenses and locking-tags

Licenses and big game locking-tags must be purchased and are available from most license vendors and online at hunt.alaska.gov. Hunting licenses and big game locking-tags are only valid for the calendar year printed on the license or locking-tag. Check with your local sporting goods or hardware store to see if they sell licenses and locking-tags.

Low-income licenses

You can buy a low-income license for \$5 if your family or household income is equal to or less than the most recent poverty guidelines for the state set by the U.S. Department of Health and

Human Services for the year preceding the application. The \$5 license is for hunting, trapping, and sport fishing; it is not a "subsistence" license. Lowincome license holders do not need a king salmon or a state duck stamp; however, you must still obtain any required harvest tickets, permits, or locking-tags.

Alaska residents 60 or older

Resident hunters 60 years or older may apply for a free permanent identification card (PID) that replaces the annual licenses for hunting, trapping, and sport fishing. A PID is valid as long as Alaska residency is maintained. If you hold a PID, you no longer need to buy an annual king salmon or state duck stamp. However, you must still obtain any required locking-tags, harvest tickets, and permits.

Disabled Alaska veterans

Disabled veterans who are Alaska residents may qualify for a free hunting, sport fishing, and trapping license that is valid as long as Alaska residency is maintained. This replaces the annual licenses for hunting, sport fishing and trapping, as well as king salmon and state duck stamps. To receive this license you must have been honorably discharged from military service, be eligible for a loan under AS 18.56.101, and be certified by the U.S. Department of Veterans Affairs (VA) as having incurred a 50 percent or greater disability during military service. Written proof from the VA is required at the time of application.

To obtain a license

Licenses for Alaska residents 60 years and older or disabled veterans are available online at hunt.alaska.gov and at any ADF&G office. Licenses for Alaskan residents who are 70 percent physically disabled, or developmentally disabled are available at any ADF&G office.

For applications and (907) 465-2376 (phone) ADF&G Licensing Section information, contact: PO Box 115525 (907) 465-2440 (fax) Juneau, AK 99811-5525 adfg.license@alaska.gov

Nonresident/nonresident alien licenses and locking-tags

Big game locking-tags, not to be confused with harvest tickets (shown on page 14), are numbered metal locking objects that must be purchased prior to hunting and are required for big game species. The locking-tag must be locked on a part of the animal required to be salvaged (skull, hide, or meat) prior to leaving the kill site and must remain there until the animal is prepared for storage, consumed, or exported. Harvest tickets or permits may also be required prior to hunting.

A nonresident...

- is anyone who is not a resident of Alaska, but is a U.S. citizen; or an alien who maintains a permanent place of abode in the United States.

-who hunts for brown/grizzly bear, Dall sheep, or mountain goat, must be accompanied in the field by an Alaskalicensed guide or resident relative within second-degree of kindred age 19 or older** who possesses a valid Alaska hunting license. The guide or resident relative must be within 100 yards of the nonresident when they attempt to take

See guide information on right side of page.

A nonresident alien...

- is anyone who is a citizen of a foreign country and who is not a resident of Alaska.
- must be accompanied in the field by an Alaska-licensed guide to hunt any big game animal. The guide must be within 100 yards of the nonresident alien when they attempt to take game.

All nonresidents, regardless of age, must have appropriate licenses and big game locking-tags. Hunting licenses and big game locking-tags are valid for a specific calendar year. In addition to licenses and locking-tags, all nonresidents 10 years or older must also have appropriate harvest tickets or permits. Nonresidents under the age of 10 will not be issued harvest tickets or permits. (See youth hunting information, page 13.)

Nonresident big game locking-tags Nonresident and nonresident alien hunters must buy the appropriate locking-tag before hunting a big game animal. Prior to leaving the kill site, the locking-tag must be locked on a part of the animal required to be salvaged. The locking-tag must remain on the animal until the animal is prepared for storage, consumed, or exported.

A big game locking-tag may be used for a species of equal or lesser value. You must have obtained a harvest ticket or a permit for the other species prior to hunting. For example, if you purchase a \$1,000 brown bear locking-tag, but do not take a brown bear, and take a moose instead, you may use the bear locking-tag on the moose, because the moose has a lesser locking-tag value.

A locking-tag may not be used more than once. The value of two or more lockingtags may not be combined.

Nonresident license fees

Small game hunting.....\$60 Small game: grouse, hare (other than Belgian hare), ptarmigan, waterfowl, crane, and snipe

Hunting (all game)	.\$160
Hunting and trapping	.\$405
Alien hunting	
Waterfowl stamp	\$10

Nonresident locking-tag fees

(Prices are for one locking-tag	each)
Black bear	\$450
*Brown/grizzly bear\$	1,000
Bison	
Caribou	\$650
*Dall sheep	\$850
Deer	\$300
Elk	
Moose	.\$800
*Mountain goat	.\$600
Muskox\$	2,200
Wolf ¹	
Wolverine	

Nonresident alien locking-tags fees: (Prices are for one locking-tag each)

*Black bear	\$600
*Brown/grizzly bear	\$1,300
*Bison	
*Caribou	\$850
*Dall sheep	\$1,100
*Deer	
*Elk	\$800
*Moose	\$1,000
*Mountain goat	
*Muskox	
*Wolf1	\$100

*guide required

¹a locking-tag is not required for wolves in Units 1, 3, 9-10, 12-13, 15-21, and 24-25; however, a guide is still required for nonresident aliens

*Wolverine.....\$500

See Unit pages 39-139 for harvest ticket and permit requirements.

Vendors:

You may issue harvest tickets whether or not a locking-tag has been purchased for a particular species. Contact any ADF&G office if you have questions.

Guide & Transporter information

Nonresidents who hunt brown/grizzly bear, Dall sheep, or mountain goat must be personally accompanied in the field by an Alaska-licensed guide OR an Alaska resident relative 19 years or older within second-degree of kindred** holding a current Alaska hunting license. The guide or relative must be within 100 yards of the nonresident when they attempt to take

Nonresident aliens (non-U.S. citizens) hunting any big game must be accompanied in the field by an Alaskalicensed guide and the guide must be within 100 yards of the nonresident alien when they attempt to take game.

It is illegal for anyone, except an Alaskalicensed guide, to be compensated for any supplies, equipment, or services (other than transportation) provided to a big game hunter in the field. Transporters and individuals cannot legally be compensated for vehicles, fuel, bait, camping, hunting, bear baiting, or game processing equipment, or any hunting services such as cleaning of game, glassing, packing, etc. from a permanent, or nonpermanent structure in the field, or on a boat on saltwater.

Licensed transporters may provide transportation services accommodations (room and board) only at a personally-owned permanent structure in the field, or on a boat on saltwater. It is illegal for a transporter to accompany or remain in the field at a nonpermanent structure with a big game hunter who is a client of the transporter except as necessary to perform transportation services. Unlicensed individuals may not legally provide transportation or accommodations for compensation.

**Second-degree of kindred:

father, mother, brother, sister, son, daughter, spouse, grandparent, grandchild, brother/sister-in-law, son/ daughter-in-law, father/mother-inlaw, stepfather, stepmother, stepsister, stepbrother, stepson, or stepdaughter.

Military licenses and locking-tags

All military personnel must comply with Alaska regulations, regardless of where they hunt. License and locking-tag requirements are explained below; however, harvest tickets or permits may also be required prior to hunting.

Resident military personnel

Active members of the Alaska National Guard, U.S. Army Reserve, U.S. Air Force Reserve, U.S. Navy Reserve, U.S. Marine Corps Reserve, or U.S. Coast Guard Reserve may qualify for a free hunting license. The application for this license may be completed online at hunt.alaska.gov and can only be issued by the Licensing Section in Juneau.

Nonresident military personnel on all lands

Active duty members of the U.S. military or the U.S. Coast Guard and their dependents, who do not qualify as residents and who are permanently stationed in Alaska (with Permanent Change of Station) may obtain a special nonresident military hunting license. Nonresident military license holders must follow nonresident seasons and bag limits until they qualify as a resident (see page 9). Active duty nonresident military personnel and their dependents that receive this nonresident military hunting license are required to purchase locking-tags for brown/grizzly bear and muskox at the resident rates. Locking-tags for sheep and goat are also required but may be obtained at no cost. Locking-tags are not required for the other big game species, however guides are still required for brown/grizzly bear, Dall sheep, and mountain goat. (See pg. 10 for more guide information.)

Nonresident military license fees

Hunting	\$45
Hunting/sport fishing	\$60

Nonresident military locking-tag fees (Prices are for one locking-tag each)

*Brown/grizzly bear	\$25
*Dall sheep	
*Mountain goat	
Muskox	
Drawing hunt	\$500
Registration hunt	

^{*}guide required

Deployed military personnel permit transfers and reissues

Active duty military personnel <u>deployed for official business</u> who are unable to use their Drawing or Tier II permit may qualify for the following permit provisions:

- Drawing permit holder may be reissued a permit for the same hunt the following regulatory year.
- Tier II permit holder may transfer their permit to a substitute hunter who is a resident of Alaska. The person originally issued the permit has all rights to the game harvested under this permit transfer.

Forms and additional information are available online at hunt.alaska.gov or by contacting your nearest ADF&G office.

Completed forms should be emailed to dfg.dwc.huntpermit.reissue@alaska.gov or mailed to:

Alaska Department of Fish and Game Division of Wildlife Conservation ATTN: Permit Hunt Administrator 1801 S Margaret Dr, Ste 4 Palmer, AK 99645

Hunters: You can help fight hunger in Alaska

Hunters have donated thousands of pounds of wild meat to charitable organizations in recent years. Such donations of unprocessed meat are legal and can represent a significant contribution to their programs. Hunters are encouraged to consider donating surplus or unneeded moose, caribou, or deer carcasses to Food Bank of Alaska. With prior notification, some air carriers will fly donated carcasses to Anchorage at no cost to the hunter. Check with air carrier(s) in your hunt area before taking the carcass to an airport for flight information and other details. Food Bank of Alaska will pay for processing costs in Anchorage. The finished product will be donated to shelters, soup kitchens, and more than 250 other agencies serving the needy statewide. Use the Transfer of Possession Form on the inside back cover of this publication, or create your own to donate the meat to Food Bank of Alaska. For further information on donating unprocessed game, call the Food Bank of Alaska at (907) 272-3663.

A current list of licensed guides, transporters, and general information on guiding is available online at: https://www.commerce.alaska.gov/web/cbpl/ProfessionalLicensing/BigGameCommercialServicesBoard.aspx or may be obtained by mail for \$5 from:

Alaska Department of Commerce, Community & Economic Development (ADCCED) Division of Corporate, Business & Professional Licensing P.O. Box 110806

Juneau, AK 99811-0806

(907) 465-2543

Proxy hunting provisions for disabled and elderly Alaskans

An Alaska resident (the beneficiary) may obtain an authorization allowing another Alaska resident (the proxy) to hunt bison, caribou, deer, moose, or muskox, for them if they are blind, 70-percent physically disabled, 65 years of age or older, or are developmentally disabled. A person may not be a proxy for more than one beneficiary at a time.

Proxy hunting is allowed for bison hunts, most caribou hunts, most deer hunts, some moose hunts, and some muskox hunts. See below for details:

You may proxy hunt for bison in all units.

You may proxy hunt for caribou EXCEPT:

• Mulchatna Caribou Herd (RC503) hunts before Nov 1 in Units 9A, 9B, 9C within the Alagnak River drainage, 17B, 17C, 18, 19A, 19B, and 19E.

You may proxy hunt for deer EXCEPT:

• in Unit 5A, Youth Hunt Mgmt. Area from Oct 15-Oct 31.

You may proxy hunt for moose in:

- Tier II hunts:
- bull hunts with no antler restrictions;
- · antlered bull hunts with no antler restrictions:
- · antlerless moose hunts;

EXCEPT, you may NOT proxy hunt moose in:

- 20D moose (DM795);
- Unit 20E moose (RM865);
- Units 21B, 21C, 21D, and 24 if either the proxy hunter or the beneficiary holds a Drawing permit for moose in Units 21B, 21C, 21D, and 24.

You may proxy hunt for muskox in Tier II hunts.

Antler destruction in proxy hunts:

- · Consists of removing at least one antler from the skull plate, or cutting the skull plate in half to destroy the trophy value.
- · Is required for moose, caribou, and deer.
- · Is required for each animal taken by the proxy hunter (both the proxy hunter's animals and the beneficiary's animals).
- Must occur at the kill site unless uncut antlers must be submitted to ADF&G for measuring. Antler destruction will be completed after measuring by ADF&G.

Additional special restrictions:

- Unit 13, you may not be a proxy hunter more than once per season per species.
- Units 20B, 20D, 20E, 20F, and 25C caribou Registration hunts (RC860 and RC867) you may not be a proxy hunter more than once per regulatory year.
- Units 20A and 20B, you may not be a proxy hunter more than once per season for moose.

Either party may obtain the Proxy Hunting Authorization form to be completed and signed by both parties. Both beneficiary and proxy must have obtained licenses, regardless of age, and any necessary harvest tickets and/ or permits, before applying for a Proxy Hunting Authorization at any ADF&G office or other issuing location. Resident hunters age 10–17 may proxy hunt, but must obtain a current hunting license. In order for the beneficiary to qualify based on a physical or developmental disability, a physician's affidavit is required. The affidavit must document a 70-percent or greater physical disability, or a qualifying developmental disability, and must be signed by an Alaska-licensed physician. Physician's affidavits and definitions of qualifying physical and developmental disabilities may be obtained online at hunt.alaska.

Once validated, this authorization will allow the proxy to hunt for the beneficiary until the end of the regulatory year. As a proxy, you may hunt for the beneficiary and yourself at the same time, as long as the appropriate licenses, harvest tickets and/or permits for both hunters are in your possession. The beneficiary may not hunt while the proxy is hunting for them.

The beneficiary is responsible for all harvest and permit reporting, whether or not the proxy is successful. The proxy is responsible for providing the beneficiary with the information necessary for the beneficiary properly report. The Proxy Hunting Authorization may not be used in federal subsistence Registration hunts.

Complete details of proxy hunting are available at ADF&G offices; see page 2 for phone numbers.

To ensure the efficient and timely completion of your proxy paperwork, please verify your physician's affidavit clearly states a developmental disability or a 70-percent or greater physical disability.

Other disability provisions

Those who are at least 70-percent physically disabled qualify for the special provisions outlined below:

A person with physical disabilities may obtain a permit to shoot big game from a boat in Units 1-5, or black bear from a boat in Unit 6D. Permit holders may only shoot from a boat when the motor is turned off and when progress from the motor has ceased. Applications are available at the ADF&G office nearest the hunt area.

A person with physical disabilities may take game from a motorized vehicle in portions of Units 7 and 15 within the Kenai National Wildlife Refuge. This person must require a wheelchair for mobility, obtain a permit from ADF&G, and be in compliance with Kenai National Wildlife Refuge regulations. ADF&G may require that the permit holder be accompanied by another hunter with a valid hunting license capable of assisting with the retrieval of game taken by the permit holder. For more information on acquiring a permit to hunt within the Kenai National Wildlife Refuge, contact ADF&G in Soldotna at (907) 262-9368.

For further information on disability provisions, contact ADF&G by phone at (907) 465-4148 or by email at dfg.dwc.permits@alaska.gov.

Hunter Education Requirements

ADF&G offers four types of certification courses: Basic Hunter Education, Bowhunter Education, Crossbow Education and Muzzleloader Education. If certification is required, proof of that certification is required in the field. For more information, call (907) 267-2187, visit the Hunter Education web site at http://huntereducation.alaska.gov, or email dfg.dwc.hitprogram@alaska.gov.

Requirements for all hunters:

Hunter education is mandatory in most states. In Alaska, all hunters must successfully complete a Basic Hunter Education course before hunting in the following areas:

- Eagle River Management Area (14C bears and small game)
- Eklutna Lake Management Area (14C bears)
- Anchorage Coastal Wildlife Refuge (14C)
- Joint Base Elmendorf-Richardson Management Area (JBER) (14C small game and big game)
- Mendenhall Wetlands State Game Refuge (1C; hunters under 13 years old may complete Basic Hunter Education or hunt under the direct supervision of an adult 21 years old or older who has completed Basic Hunter Education.
- Palmer/Wasilla Management Area (14A shotgun for big game)

In addition, hunters wishing to hunt in a weapons restricted area must successfully complete a course for the weapon with which they will be hunting. Weapons specific courses do not satisfy the Basic Hunter Education certification, and Basic Hunter Education does not satisfy bowhunter, crossbow, or muzzleloader certifications. See page 20 for information on restricted weapons.

Classes fill up quickly, do not wait until the last minute. If you have successfully completed a hunter education course elsewhere, check to see if you need to attend the Alaska course. ADF&G recognizes approved hunter education courses from other states.

Requirements for hunters before hunting in Units 7, 13, 14, 15, and 20:

If you were born after January 1, 1986 and are 18 years old or older, you must have successfully completed a Basic Hunter Education course before you hunt in the units listed above.

If you are under 18 years of age, you must have either successfully completed a Basic Hunter Education course or be under the direct immediate supervision of a licensed hunter who:

- (a) is 18 years of age or older and has successfully completed a Basic Hunter Education course, OR
- (b) was born on or before January 1, 1986.

Hunter Education contact numbers:

Statewide (907) 267-2373 Southeast (907) 465-4345 Southcentral (907) 267-2241 Interior/Arctic (907) 459-7211



Youth Hunting

Big game bag limit for hunters under age 10, all hunts:

Hunters under age 10 may not have their own big game bag limit, so they may not obtain harvest tickets or permits. They may only take big game on behalf of a licensed hunter at least 18 years of age, and they must be under the direct, immediate supervision of that hunter. The supervising adult hunter is responsible for ensuring all legal requirements are met, and must comply with big game locking-tag requirements, if applicable, and validate required harvest tickets or permits.

Big game *general season* hunts for hunters age 10 and older:

Hunters age 10 and older have their own big game bag limit and must obtain their own harvest tickets. Adult supervision is not a requirement for hunters with their own harvest tickets.

Big game youth hunts only:

Basic Hunter Education is required for all youth hunters participating in "youth hunts." See page 35 for "youth hunt" definition and additional information, and see page 16 for bag limit information.

Big game *permit* hunts for hunters age 10 and older:

Hunters age 10 and older are allowed their own big game bag limit and may obtain their own permits. Adult supervision is not a requirement for hunters with their own permits (except youth hunts).

Hunters age 10–17 who have successfully completed a Basic Hunter Education course are allowed to hunt on behalf of an adult permit holder, under the direct, immediate supervision of that adult. The adult permit holder must be a licensed hunter, 18 or older, and is responsible for ensuring all legal requirements are met. This does not apply to harvest tickets.

In all cases, if a youth is hunting big game on behalf of an adult, the bag limit and responsibility to report belongs to the adult.

Hunter Education volunteers

Each year, ADF&G trains volunteer instructors to provide quality training and education to thousands of Alaskans, teaching Hunter, Bowhunter, Crossbow, and Muzzleloader education certification courses. Common themes taught in each of these courses are hunter responsibility, ethics, wildlife conservation, management and the safe handling of firearms, muzzleloaders, crossbows, and archery equipment. During calendar year 2024, volunteer instructors around the state provided 4,629 hours of valuable instruction to 2,394 students. The 2024 Hunter Education Instructor of the Year was Ralf Lysdahl of Wasilla. The 2024 HIT Program Outstanding Educator of the Year was Sarah Stallone of Anchorage. The 2024 Apprentice Instructor of the Year was Rylee Lemons of Ninilchik. Larry Boyle of Anchorage was given a Lifetime Achievement Award. Greg Jacobs of Palmer and Randy Pitney of Fairbanks were recognized with a Legacy Award. Heather Thomas of Anchorage was given a Rookie of the Year Award.

General Season Hunts - Harvest tickets and reports

General season hunts are the least restrictive hunts. These hunts are generally open to most people and require less preplanning than permit hunts. They are not managed as conservatively as permit hunts and are subject to fewer emergency closures. These hunts are indicated in the unit sections with the letters "HT" in the "permit/hunt #" column. Reporting your harvest is mandatory for most big game species. You must submit a harvest report for every harvest ticket you possess, even if you did not hunt. Information below explains how to complete harvest tickets and reports.

Harvest tickets

Harvest tickets are required in general season hunts for caribou, Sitka blacktailed deer, moose, and sheep in all units. Harvest tickets are also required in general season hunts for black bear in Units 1-7, 11-16, and 20. Harvest tickets are free and available online, from license vendors, and at ADF&G offices. They are valid from the date issued through June, or until the season ends. The harvest ticket number must be written on your hunting license. Harvest ticket numbers issued during the previous calendar year which are still valid must be recorded on your new hunting license.

Harvest tickets are not required or valid for hunts where permits are required.

Your harvest ticket(s) must be carried in the field and must be validated by cutting out the month and day immediately upon killing game. You must keep each validated harvest ticket(s) in your possession until that animal has been delivered to the location where it will be processed for human consumption.

You must use your deer harvest tickets in sequential order, and you must carry any unused deer harvest tickets on your person whenever you are hunting deer. Do not use deer harvest tickets to report any mule or white-tailed deer harvested (see page 28).

Harvest reports

Harvest reports are attached to your harvest tickets. All hunters who obtain a harvest ticket are required to report.

The report need not be carried in the field, but must be completed and returned within 15 days of taking the bag limit, or within 15 days after the close of the season, even if you did not hunt or did not take an animal.

For sheep, the harvest report must accompany the horns at the time of sealing. See page 33 for sealing information.

Reports of personal harvest locations are confidential.

Reporting your hunt online


In many cases, hunters may now report their hunting activities

online at hunt.alaska.gov.

Filing your hunt reports electronically many advantages over

reporting by mail. Using this system, you can be sure we have received your report. Online reporting also allows you to verify which reports you have filed and which you have not.

When you file online, you will immediately see a confirmation number, and you will receive a certified receipt by email. If there is ever a question, we will accept this receipt as proof you filed your report. When you file electronically, you'll help save printing, postage, and labor costs. Not all hunts have this option available.



If you give false information when applying for or reporting on a license, permit, locking-tag or harvest ticket, these documents are void and you have broken the law. It is illegal to alter, change, loan, or transfer any license, permit, locking-tag, or harvest ticket issued to you, and you may not use anyone else's license, locking-tag, permit or harvest ticket. There is an exception provided for Alaska residents who are blind, physically disabled, 65 or older, or developmentally disabled (see proxy hunting, page 12). A person whose hunting license privileges have been revoked/suspended in any other state may not purchase an Alaska hunting license during the period of the revocation/suspension.

Permit hunts

When hunter demand is higher than a game population can sustain, harvest is often restricted by permits. Six kinds of permit hunts are used: Drawing, Registration, Targeted, Tier I, Tier II, and Community Subsistence Harvest. These hunts may close early by emergency order. It is your responsibility to check with the department for hunt closure information prior to hunting. Hunt information can be found at hunt.alaska.gov. Each type of hunt is described below:

Drawing permit hunts

These hunts limit harvest by restricting the number of hunters. Hunters apply for permits in November and December and pay a nonrefundable application fee. Permits are awarded by random lottery.

Prior to applying for Drawing permits, the applicant must obtain or have applied by mail or internet for the appropriate hunting license. This license requirement does not apply to residents under the age of 18. If you have a hunting license, the license number must appear on the Drawing permit application or the application will become void.

Details about permit hunts and applications are included in a Drawing permit hunt supplement available at hunting license vendors and ADF&G offices or online at hunt.alaska.gov.

One Drawing application period is held each year in November and December with a mid-December deadline.

Tier II subsistence permit hunts (residents only)

These hunts are held when there is not enough game to satisfy all subsistence needs. Hunters must answer questions on the application concerning their dependence on the game for their livelihood and availability of alternative resources. Applications are scored based on responses to the questionnaire and permits are issued to those with the highest scores. Details are included in a subsistence supplement which is available in offices or online at hunt.alaska.gov during November and December.

Registration permit hunts

These hunts do not generally limit the number of permits, although a few Registration hunts limit the number of permits on a first-come first-serve basis. Registration permits are available as listed for each Registration hunt as described in this booklet. Seasons will be closed by emergency order if a harvest quota is met. In most cases you must apply in person, but some hunts allow application by mail or online. Registration hunts have very specific hunt boundaries. A person may be limited to one big game Registration permit at a time in Units 1, 7, 15, 17, 19A, 19E, 20E, 22, and 23.

Tier I hunts

Some Registration hunts are Tier I subsistence hunts and limited to residents only. In the Unit 13 Tier I caribou hunt, each household is limited to one permit. An application is required for each household during November and December for hunts occurring the following regulatory year. See subsistence supplements for further details.

Targeted hunts

Targeted hunts are similar to Registration hunts but require hunters to apply only during a specific time. A random lottery is then held and permits are awarded based on order drawn.

Community Subsistence Harvest hunts

Community Subsistence Harvest hunts are established to accommodate traditional subsistence hunting practices and create group bag limits rather than individual bag limits. Hunters who sign up for a Community Subsistence Harvest hunt during a regulatory year cannot hunt for the same species under other regulations during the same regulatory year, except in specific circumstances. Other people can hunt in a Community Subsistence Harvest hunt area, however, they will have individual bag limits.

The Board of Game will consider proposals to establish Community Subsistence Harvest hunt areas during regularly scheduled meetings to consider seasons and bag limits for affected species in a hunt area. If the Board of Game has established a Community Subsistence Harvest hunt area for a big game population, either a group or community must then apply to the department, designating a hunt coordinator. Currently, there are three Community Subsistence Harvest hunt areas:


- · Chalkyitsik moose
- · Yukon Flats black bear
- Copper Basin moose and caribou

Permit tickets and reports

Conditions and procedures applicable to permit tickets and reports for all permit hunts:

- A permit ticket is not valid until you sign it.
- You must carry the permit ticket while hunting.
- In most cases, you may not transfer your permit to another hunter.
- Special conditions allowing transfer apply to military personnel deployed for official business (see page 11).
- For Drawing hunts, you may apply for a permit as an Alaska resident (see page 9) only if you qualify as a resident by the start date of the hunt.
- You must validate the permit ticket by cutting out the month and day immediately upon killing game.
- You must keep the validated permit ticket in your possession until the animal has been delivered to the location where it will be processed for human consumption.
- All permit holders must complete the permit report, including those who did not hunt, those who were unsuccessful, and those who were successful.
- You must complete and return the permit report to ADF&G within the time period specified on the permit.
- If you fail to report, you will be ineligible for any permits the following regulatory year, and you may be cited.

and date.



Bag limit

The bag limit is the maximum number of animals of any one game species a person may take during a regulatory year.

Bag limits are assigned by unit or portions of units. A bag limit applies to a regulatory year (July 1-June 30) unless otherwise specified, and includes animals taken for any purpose, including subsistence.

You may hunt a species if the number of animals in the bag limit in your hunt area is greater than the number of animals of that species (regardless of legal animal definition) you have already taken anywhere in the state. If the limit is greater, you may take the number of animals needed to reach the limit.

For example: if you took one black bear from Unit 6 (which has a limit of one black bear) and then go to Unit 9 (which has a limit of three black bears), you may take up to two more black bears in Unit 9.

But if you hunt in Unit 9 first (limit of three black bears) and kill one black bear, you may not hunt black bear in Unit 6 (limit of one black bear) within the same regulatory year because you have attained the bag limit for that unit.

When there is a hunting season and a trapping season for the same species, the bag limit under hunting regulations is separate from the bag limit for trapping.

For example: the hunting bag limit in Unit 16A is one wolverine. The trapping bag limit is two wolverine. If you buy both a hunting and trapping license, you may take three wolverine in Unit 16A, one by hunting and two by trapping.

A person who has wounded game should make every legal effort to retrieve and salvage that game. Animals disturbed while hunting do not count against your bag limit; however, bears wounded in Units 1-5, and 8, and elk wounded in Unit 8 do count toward your bag limit for the regulatory year.

A big game animal taken under a youth hunt, except for deer in an area where the bag limit is one, will count against the bag limit for both the youth and the accompanying adult. See page 35 for "youth hunt" definition.

All hunters, regardless of age, have their own small game bag limit.

Sealing requirements

Sealing means having an authorized ADF&G representative place a seal on an animal hide and/or skull.

When sealing is required, hunters must present, in person, the required items unfrozen: for bears, hide if required (with claws and evidence of sex naturally attached), and skull; for lynx, wolf, and wolverine, hide only; for moose, antlers attached to the uncut skull plate; for sheep, horns attached to the skull plate. The sealing officer asks questions about when, where and how the animal was taken, and may measure the skull and take some biological samples. The seal must remain on the hide and/or skull until it has been transported from Alaska or until the tanning process has begun (for hide) or cleaned for display (skull).

In units where sealing is required, wolves, wolverine, lynx, brown bears, and black bears must be sealed within 30 days of the kill, or a lesser time if designated (see bear information, pages 24-27).

Where sheep horn sealing is required, the horns must be presented for sealing and will be **permanently** sealed by an ADF&G representative within 30 days of the kill, or a lesser time if designated. The harvest report must be presented at the time of sealing.

If you are unable to bring in an animal for sealing within the required time, you must complete and sign a temporary sealing form (available at ADF&G offices) so another person can have the animal sealed. This form must be presented at the time of sealing.

Sealing is required for:

- Brown/grizzly bears, except those taken in and not removed from the brown bear subsistence areas under a subsistence Registration permit, see page 25.
- Black bears taken in Units 1-7, 14A, 14C, 15-17, and 20B.
- Any untanned bear hide or skull transported or exported from Alaska.
- Black and brown bear hides and skulls intended for sale.
- Sheep taken in Units 7, 9, 11-16, 19-20, and 24.
- Sheep rams with horn restrictions in Units 23, and 25-26 (except RS595).
- Lynx, wolf, and wolverine.

Check the information relative to your particular hunt to see the specific sealing requirements.

REMEMBER, ALL HIDES AND SKULLS MUST BE UNFROZEN AT THE TIME OF SEALING.

Emergency taking of game

In defense of life or property

You may kill game animals in defense of your life or property if you did not provoke an attack or cause a problem by negligently leaving human food, animal food, mineral supplements, or garbage in a manner that attracts wildlife and if you have done everything else you can to protect your life and property.

Property means your dwelling, means of travel, pets or livestock, fish drying racks, or other valuable property necessary for your livelihood or survival.

The meat of a game animal you have legally taken becomes your property, but you may not kill another wild animal to protect the meat unless the meat is necessary for your livelihood or survival. In this situation you still must do everything possible to protect the meat by storing meat properly, scaring off scavengers, etc. before you may kill the scavenger.

Game animals taken in defense of life or property belong to the state. If you kill a bear, wolf, wolverine, coyote, beaver, fox, lynx, mink, weasel, muskrat, marten or river otter, you must salvage the hide and skull and surrender them to the state.

For bear hides, the claws must remain naturally attached. A surrendered hide and skull must have been completely removed from the carcass.

If you kill a bison, caribou, deer, elk, moose, muskox, sheep, or mountain goat in defense of life or property, you must salvage horns or antlers and the meat.

You must immediately notify ADF&G or Alaska Wildlife Troopers of the kill and surrender what you salvaged. Within 15 days, you must also complete and submit a questionnaire explaining the circumstances of the incident. If you attempted to take an animal, but it escaped and may have been wounded, you should also report the incident to ADF&G or Alaska Wildlife Troopers immediately.

For food in a dire emergency

If you are in a remote area and unintentionally run out of food and cannot expect to get food from another source soon enough, you may kill wildlife for food to save your life or prevent permanent health problems. If this happens, you must salvage all meat and surrender what is left to the state after your rescue. You will be asked to fill out a statement about the circumstances.

Use of game

Game taken under a hunting license <u>MAY NOT</u> be used for the following purposes: (exceptions noted)

Buying or selling of game meat, EXCEPT hares.

Buying, selling, or bartering of any part of a bear gall bladder.

Buying or selling of any part of a brown/grizzly bear, *EXCEPT*:

- an article of handicraft made from the fur of a brown bear (see definition of handicraft, page 34);
- brown bears taken in a brown bear control area with a control permit, where ADF&G will issue permits allowing permittees to sell untanned hides (with claws attached) and skulls, after sealing;
- brown bear hides (with claws attached) and skulls from bears harvested in areas with a two brown bear bag limit per regulatory year may be sold after sealing; a permit is required. Hides and skulls will be permanently marked by ADF&G;
- trophies may be sold; a permit is required.

Buying or selling of any unsealed beaver taken in Units 1-11 and 13-17, lynx, wolf, or wolverine pelt.

Buying or selling of any big game animal skulls, EXCEPT black bear, wolf, and wolverine, taken under a hunting license.

Buying, selling, or bartering horns or antlers, UNLESS they have been naturally shed or have been completely removed from any part of the skull. HOWEVER, in Unit 23:

- you <u>MAY NOT</u> remove caribou antlers from the skull and buy, sell or barter them, UNLESS they have been transformed into a handicraft (see definition, page 34);
- you <u>MAY</u> buy, sell, or barter naturally shed, unmodified caribou antlers, AS LONG AS the pedicle is still attached to the antler;
- you <u>MAY</u> remove caribou antlers from the skull for your own use, but you <u>MAY NOT</u> sell them before they are transformed into a handicraft.

You <u>MAY NOT</u> barter, advertise, or otherwise offer for barter a big game trophy, including any trophy made from any part of a big game animal.

You MAY barter subsistence taken game meat, EXCEPT: individuals or businesses licensed under AS 43.70 or AS 43.75, or if you are an Alaska resident employed by an individual or business holding a license under AS 43.70 or AS 43.75 to engage in the commercial sale of the food items or nonedible items provided by the barter exchange, or to engage in providing the services provided by the barter exchange.

Using the meat of game as bait or food for pets and livestock. *HOWEVER*, you <u>MAY</u> use the following as bait or food for pets or livestock:

- the skin, guts, heads, or bones of game legally taken or killed by vehicles, after the salvage of edible meat,
- brown bear meat (EXCEPT taken under a subsistence brown bear management permit),
- black bear meat taken June 1 Dec 31 (as long as the black bear hide is salvaged),
- the skinned carcasses of furbearers and fur animals, and the meat from small game (other than birds) and unclassified game, and
- game that died of natural causes <u>MAY</u> be used as bait, AS LONG AS the game is not moved from where it was found. Natural causes do not include death caused by humans.

Illegally taken game

Any game animal taken illegally is the property of the state. If you mistakenly take an animal you thought was legal, you must comply with salvage requirements for that species. (See page 36.)

You may transport game taken illegally only if your purpose is to salvage and transport the game to the nearest office of ADF&G or Alaska Wildlife Troopers and surrender it.

If you comply with this regulation, you will not be prosecuted for illegally possessing the animal, and you are less likely to be punished severely for illegally taking the animal. You may not possess, transport, give away, receive, or barter any illegally taken game or game parts.

Roadkills

Any wildlife killed or injured by a vehicle belongs to the state. If your vehicle hits and injures or kills a big game animal, you must notify the Alaska Wildlife Troopers as soon as possible.

Marked or tagged game

Unless otherwise prohibited, it is legal to harvest marked or tagged game, however, data provided by that animal is important and the department asks hunters to avoid taking marked or tagged game. If you do take a marked or tagged animal, you must notify ADF&G when and where you took it, and return the identification equipment to ADF&G. If sealing is required, any tag, collar, tattoo, or other identification must be retained until sealed. Even if you just find any of these items, returning them to ADF&G provides biologists with valuable insight into the animal's movements, habitat, and lifespan.

General hunting restrictions for all game:

Please see page 19 for additional requirements specific to big game. You MAY NOT take any game by:

- Shooting on, from, or across the driveable surface of any constructed road or highway.
- ·Driving, herding, harassing, or molesting game with any motorized vehicle such as an aircraft, airboat, snowmachine, motor-driven boat, etc.
- A motor-driven boat or motorized land vehicle, unless the motor has been shut off and the progress from the motor's power has ceased (see page 19 for additional restrictions in Units 1-5 and Unit 6D), EXCEPT:
- »A motor-driven boat may be used as follows:
- -in Units 23 and 26 to take caribou;
- -in Unit 22 to position hunters to select individual wolves for harvest;
- -under the authority of a permit issued by the department.
- »A motorized land vehicle may be used as follows:
- -under the authority of a permit issued by the department;
- -in Units 7 and 15 with a permit, see page 12;
- -A **snowmachine** may be used to position a caribou for harvest, and a caribou may be shot from a stationary snowmachine in Units 22, 23, and 26A;
- -A **snowmachine** may be used in Unit 17 to assist in the taking of a caribou and caribou may be shot from a stationary snowmachine. In Unit 17, "Assist in the taking of a caribou" means a snowmachine may be used to approach within 300 yards of a caribou at speeds under 15 miles per hour, in a manner that does not involve repeated approaches or that causes a caribou to run. A snowmachine may not be used to contact an animal or to pursue a fleeing caribou;
- -A **snowmachine** may be used to approach and pursue wolves and wolverine, but the snowmachine may not come in contact with a live animal;
- -A snowmachine may be used to position hunters to select a bear for harvest in bear control areas and bears may be shot from a stationary snowmachine, see predator control supplement online at hunt.alaska.gov for area descriptions:
- -An ATV may be used to position hunters to select individual wolves for harvest, and wolves may be shot from a stationary ATV in Units 9B, 9C, 9E, 17, 22, and 25C, except on any National Park Service or National Wildlife Refuge lands not approved by the federal agencies.
- ·Using an electronic control Taser-type device that temporarily incapacitates wildlife, EXCEPT under the authority of a permit issued by the department.
- •Using poison or other substances that temporarily incapacitates wildlife, without written permission from the Board of Game.
- Using a bow that shoots more than one arrow at a time.
- · Using a machine gun, set gun, or shotgun larger than 10
- Pursuing with a vehicle an animal that is fleeing.
- ·Using a helicopter for hunting or for transporting hunters, hunting gear, game meat, trophies, or any equipment used to pursue or retrieve game, EXCEPT helicopter use may be authorized to rescue hunters, gear, or game in a life-threatening situation.

- Using a crossbow in a hunt restricted to bow and arrow only. You may use a crossbow in any hunt that does not restrict weapons. For big game, minimum standards are listed on page 19.
- · Using a pit, fire, laser sight (excluding rangefinders), electronically-enhanced night vision, any forward looking infrared device, any device that has been airborne, controlled remotely, or communicates wirelessly, and used to spot or locate game with the use of a camera or video device, any camera or other sensory device that can send messages through wireless communication, artificial salt lick, explosive, expanding gas arrow, bomb, smoke, or chemicals (excluding scent lures), EXCEPT:
- »Electronic calls may be used for all game animals except moose;
- »Scent lures, without urine from the deer (Cervidae) family, may be used for ungulates, and for bears ONLY under a black bear baiting permit.
- · Using or being in immediate possession of urine from any species of the deer (Cervidae) family, including scent lures.
- · Using wireless communication to take a specific animal by a person until after 3:00 a.m. following the day after the use of the device, *EXCEPT*:
- »Communications equipment may be used for safety but may not be used to aid in taking of game;
- »In the Unit 20D bison hunt, the use of ground-based wireless communications to locate bison is allowed;
- »In Targeted moose hunts, the use of ground-based wireless communication to locate individual moose for harvest is allowed.

• Using artificial light, EXCEPT:

- »Artificial light may be used while tracking and dispatching a wounded game animal; however, a hunter may not be on or in a motorized vehicle while using artificial light; »Artificial light may be used by resident hunters taking black bear under customary and traditional use activities at a den site Oct 15-Apr 30 in Unit 19A, Unit 19D upstream from the Selatna and Black River drainages,
- · Using a trap or a snare to take big game, fur animals, or small game, EXCEPT: you may use a trap or snare to take grouse, hare, and ptarmigan (see definitions of fur animals and small game, pages 34-35).

Unit 19E, and Units 21B, 21C, 21D, 24, and 25D.

- · Intentionally or negligently feeding deer, elk, moose, bear, wolf, covote, fox, wolverine, sheep, or deleterious exotic wildlife (see page 142), or intentionally leaving human food, animal food, mineral supplements or garbage in a manner that attracts these animals, EXCEPT: you may hunt wolves, fox, and wolverine with game parts that are not required to be salvaged. (See page 17 for list of game parts that are allowed to be used for bait.) Use of any type of bait other than those allowed on page 17 will be considered a violation of the feeding regulation.
- · Wearing foot gear with felt soles or other absorbent fibrous material while wading in freshwater streams.

Additional hunting restrictions specific to big game:

Big game includes black bear, brown/grizzly bear, bison, caribou, Dall sheep, Sitka black-tailed deer, elk, mountain goat, moose, muskox, wolf, and wolverine.

In addition to general hunting restrictions listed on page 18, you MAY NOT:

- Hunt big game using a firearm other than a shotgun, muzzleloader, or rifle or pistol using a center-firing cartridge, EXCEPT: in Units 23 and 26, swimming caribou can be taken with a firearm using rim fire cartridges.
- Hunt big game with a muzzleloader unless it is a shoulder mounted long gun, .45 caliber or larger, with a barrel that is either rifled or smooth bore, and discharges a single projectile.
- Hunt big game with a muzzeloader equipped with a scope, or a muzzleloader using smokeless powder as a charge, during any permitted, registered or special season hunt for muzzleloaders only.
- · Hunt big game with a bow, UNLESS:
- »the bow is at least:
- -40 pounds peak draw weight when hunting caribou, wolf, wolverine, black bear, Dall sheep, and deer;
- -50 pounds peak draw weight when hunting mountain goat, moose, elk, brown bear, muskox, and bison;
- »the arrow is at least 20 inches in overall length, tipped with a broadhead, and at least 300 grains in total weight;
- »the broadhead is a fixed, replaceable or mechanical/ retractable blade type and not barbed.
- Hunt big game with a crossbow, UNLESS:
 - -the crossbow is at least 100 pounds peak draw weight;
 - -the bolt is at least 16 inches in overall length, tipped with a broadhead, and at least 300 grains in total weight;
 - -the broadhead is a fixed, replaceable or mechanical/ retractable blade type and not barbed;
 - -no electronic devices are attached to the crossbow, except scopes or electronic sights that do not project light externally;
 - the crossbow is shoulder-mounted.

Same day airborne:

It is against the law to hunt or help someone else take big game until 3:00 a.m. the day following the day you have flown. This does not apply if you have flown on a regularly scheduled commercial or commuter airplane. *EXCEPTIONS*:

- You may hunt deer the same day airborne (provided you are 300 feet from the airplane).
- •In Units 7, 9, 11-13, 14Å, 14B, 15-21, 23-25, 26B, and 26C black bears may be taken at permitted bait stations the same day you have flown, provided you are at least 300 feet from the airplane. Same day airborne take is not allowed on National Park Service lands.
- •In Units 7, 11-13, 14A, 14B, 15-16, 18, 19, 20A, 20B, 20C, that portion of 20D north of the Tanana River, 20E, 20F, 21, 23, 24B, 24C, 24D, and 25D, brown bears may be taken at permitted bait stations the same day you have flown, provided you are at least 300 feet from the airplane. Same day airborne take is not allowed on National Park Service lands. ♠
- You may hunt black bear in Unit 16 from Oct. 1-Aug. 9 the same day you have flown, provided you are at least 300 feet from the airplane

From Aug 1-Sept 20, aircraft may only be used by and for sheep hunters to place and remove hunters and camps, maintain existing camps, and salvage harvested sheep. A person may not use or employ an aircraft to locate sheep or direct hunters to sheep during the open sheep hunting season.

- Hunt big game with a slingbow, airbow, or airgun; however, you may hunt deer and caribou with an airgun provided the airgun is at least .35 caliber or larger and pre-charged pneumatic, including an arrow shooting airgun capable of producing 250 feet per second with broadheads 7/8 inches or greater.
- Take a cub bear or a sow accompanied by cub(s), EXCEPT: black bear cubs and sows accompanied by cubs, may be taken by resident hunters Oct. 15-Apr. 30 under customary and traditional use activities at a den site in Unit 19A, Unit 19D upstream of the Selatna and Black River drainages, Unit 19E, Units 21B, 21C, 21D, and 24; in Unit 25D, black bear cubs and sows accompanied by cubs may be taken year-round. Cub bear means a brown/grizzly bear in the 1st or 2nd year of life, or a black bear (including the cinnamon and blue color phases) in the 1st year of life.
- Shoot big game from a boat in Units 1-5 or black bear in Unit 6D, UNLESS you have obtained a Permit to Hunt From a Boat, see page 12.
- Shoot big game animals while they are swimming, EXCEPT caribou in Units 23 and 26.
- Use bait, EXCEPT for:
- » bears under specific conditions, see page 26 or online at hunt.alaska.gov;
- » wolves and wolverines under specific conditions, see page 18. See the definition of bait, page 34.
- · Hunt moose with the use of electronic calls.
- Hunt sheep, mountain goat, or muskox using domestic goats or domestic sheep as pack animals.
- Hunt big game with the aid or use of a dog, EXCEPT: dogs may be used to hunt black bears under a permit issued by ADF&G. A single, leashed dog may be used in conjunction with tracking and dispatching a wounded big game animal.

Fur animal restrictions

Beaver, coyote, Arctic fox, red fox, lynx, and squirrel are fur animals; further restrictions are listed on page 140.

Furbearer restrictions

Fisher, marten, marmot, mink, muskrat, river otter, and weasel are furbearers and <u>may be taken only under trapping regulations with a trapping license.</u>

Wolf and wolverine are also furbearers and may be taken with a trapping license during trapping seasons.

See trapping regulations online at:

www.adfg.alaska.gov/index.cfm?adfg=trapping.main

Water Body Crossings

A fish habitat permit is required for the operation of motorized vehicles within catalogued anadromous water bodies (e.g. those that support migratory fishes such as salmon). For more information, visit: https://www.adfg.alaska.gov/index.cfm?adfg=uselicense.main or call the nearest ADF&G Habitat Section office:

Anchorage(907)) 267-2342
Craig(907	
Douglas(907	
Fairbanks(907)	459-7289
Palmer(907	
Soldotna(907	

Weapons restricted hunts

A bow and arrow, crossbow, or muzzleloader may be used to hunt during any open season unless otherwise restricted. Hunts or areas may be restricted to "Certified bowhunters only", or "bow and arrow only", or "crossbow only", or "muzzleloader only", or specifically exclude the use of other weapons, including crossbows. If certification is required, proof of that certification is required in the field. ADF&G recognizes approved bowhunter and hunter education courses from other states. See page 13 for course information.

Archery/Bow and Arrow

In any hunt or area specifically restricted to bow and arrow only, you MAY NOT:

- · Hunt with a crossbow.
- Hunt with a bow designed to shoot more than one arrow at a time.
- · Hunt with expanding gas arrows.
- · Hunt using poisons or substances that temporarily incapacitate wildlife.

Equipment:

You MAY NOT hunt big game with a bow, UNLESS:

- the bow is at least:
 - » 40 pounds peak draw weight when hunting black bear, Dall sheep, caribou, Sitka black-tailed deer, wolf, wolverine;
 - » 50 pounds peak draw weight when hunting bison, brown/grizzly bear, elk, moose, mountain goat, muskox;
- the arrow is at least 20 inches in overall length, tipped with a broadhead, and at least 300 grains in total weight;
- the broadhead is a fixed, replaceable or mechanical/retractable blade type and not barbed.

You MAY NOT use electronic devices or lights attached to the bow, arrow, or arrowhead with the exception of a nonilluminating camera or a lighted nock on the end of the arrow or a battery-powered sight light.

You **MAY NOT** use scopes or other devices attached to the bow or arrow for optical enhancement.

You **MAY NOT** use any mechanical device that anchors a nocked arrow at full or partial draw unaided by the bowhunter.

Muzzleloader

You MAY NOT use a muzzleloader for big game:

- UNLESS it is a shoulder-mounted long gun and is at least .45 caliber or larger with a barrel that is either rifled or smooth bore and discharges a single projectile.
- that is equipped with a scope or uses smokeless powder during any permitted, registered, or special season hunt for muzzleloader only.

Crossbow

You MAY NOT use a crossbow for big game UNLESS:

- the crossbow is at least 100 pounds peak draw weight;
- the bolt is at least 16 inches in overall length, tipped with a broadhead, and at least 300 grains in total weight;
- the broadhead is a fixed, replaceable or mechanical/retractable blade type and not barbed:
- no electronic devices are attached to the crossbow, except scopes or electronic sights that do not project light externally;
- the crossbow is shoulder-mounted.

Education Requirements:

Bowhunters

If you:

- were born on or after January 1, 1986 and are hunting big game; OR
- are participating in an archery-only hunt for big game (regardless of age);

you must have successfully completed a bowhunter certification course.

International Bowhunter Education Program (IBEP) or equivalent certification is required to hunt big game with a bow and arrow in weapons restricted hunts.

A hunter who applies for a "certified bowhunter only" permit hunt must have successfully completed an ADF&G approved bowhunter certification course prior to submitting a permit application.

Muzzleloader Hunters

You may not hunt with a muzzleloader in any hunt or area with weapon restrictions for the taking of big game unless you have successfully completed a muzzleloader hunter education course that includes ballistic limitations of muzzleloading weapons and a proficiency test.

A hunter who applies for a "certified muzzleloader hunter only" permit hunt must have successfully completed a muzzleloader certification course prior to submitting a permit application.

Shotgun Hunters

You may not hunt for big game with a shotgun in a weapons restricted hunt unless you have successfully completed a Basic Hunter Education course.

Crossbow Hunters

If you:

- · were born on or after January 1, 1986; OR
- · are participating in a crossbow-only hunt (regardless of age);

you must have successfully completed a crossbow certification course.

A hunter who applies for a "certified crossbow only" permit hunt must have successfully completed an ADF&G approved crossbow certification course prior to submitting a permit application.

Definitions:

Bow - a longbow, recurve bow, or compound bow; that is, a device for launching an arrow which derives its propulsive energy solely from the bending and recovery of two limbs. The device must be handheld and hand-drawn by a single and direct pulling action of the bowstring by the shooter with the shooter's fingers or a hand-held or wrist-attached release aid. The energy used to propel the arrow may not be derived from hydraulic, pneumatic, explosive, or mechanical devices, but may be derived from the mechanical advantage provided by wheels or cams so long as the available energy is stored in the bent limbs of the bow. No portion of the bow's riser (handle) or an attachment to the bow's riser may contact, support, or guide the arrow from a point rearward of the bowstring when strung and at rest. "Bow" does not include a crossbow or any device which has a gun-type stock or incorporates any mechanism that holds the bowstring at partial or full draw without the shooter's muscle power:

Barbed - an arrowhead with any fixed portion of the rear edge of the arrowhead forming an angle less than 90 degrees with the shaft when measured from the nock end of the arrow; a notch or space of no more than two millimeters between the base of the blade and the shaft shall not be considered a barb;

Broadhead - a fixed, replaceable, or mechanical/retractable bladetype arrowhead that is not barbed, with two or more sharp cutting edges having a minimum cutting diameter of seven-eighths inch

Bow peak draw weight - the peak poundage at which a bow is drawn through or held at full draw by the shooter at the shooter's draw length;

Muzzleloader - any firearm where firing components are loaded into the muzzle end of the firearm.

Exporting meat or other wildlife parts

State export requirements

Raw furs

You may not transport or export any untanned fur or hide from Alaska until sealing requirements have been met (see pg. 16).

Federal shipping and export requirements Shipping between states

If you ship any wildlife parts between states, packages must be clearly marked on the outside with both the name and address of the shipper and consignee, and an accurate list of the package contents by species and number of each species.

Shipping outside the United States

As well as the above requirements if you ship any wildlife parts or products out of the United States, federal regulations require that you complete a "Declaration of Importation or Exportation of Fish and Wildlife" (Form #3-177), available online at http://www.fws.gov/le/declaration-form-3-177.html. In addition, if you ship hides, skulls, meat, or products of brown/grizzly bears, black bears, wolves, lynx, or river otters out of the United States, you must first obtain a federal CITES permit. These forms are not available through ADF&G, but are available at the U.S. Fish and Wildlife offices listed in the green box below.

Transporting to or through Canada

If you take any wildlife parts or products out of the United States, federal regulations require that you complete a "Declaration of Importation or Exportation of Fish and Wildlife" (Form #3-177) available online at http://www.fws.gov/le/declaration-form-3-177. html. You are also required to obtain a federal CITES permit for brown/grizzly bears, black bears, wolves, lynx, or river otters. However, an exception has been made for residents of Canada and the U.S. to transport their own legally harvested untanned black bear hides (fresh, frozen, or salted with paws and claws attached) accompanied by the meat or skull using only Form #3-177. This will allow you to transport these items as noncommercial items accompanying personal baggage into or through Canada to other states. For more information and forms, contact the Duty Wildlife Officer at (907) 271-6198, U.S. Fish and Wildlife Service offices listed below, or Canadian border stations. Canadian federal wildlife legislation requires that CITES controlled wildlife entering Canada from the USA be accompanied by a U.S. Fish and Wildlife Service CITES export or re-export permit and be accompanied by a Canadian issued CITES re-export permit at the time of export out of Canada. For more information on how to obtain a Canadian CITES permit please contact (819) 997-2800 or visit http://www.ec.gc.ca/cites/.

U.S. Fish and Wildlife Service

Inspection Office in Anchorage.....(907) 271-6198

Tetlin National Wildlife Refuge in Tok(907) 883-5312 (Form #3-177 only, not CITES)

Transporting requirements

You must transport all meat to your departure point from the field (landing strip, trail head, road, river, etc.) before transporting antlers, horns, or bear hides and skulls (when required to be salvaged) from the kill site. Antlers, horns, bear hides and skulls may be transported simultaneously with the last load of meat. After leaving the field, antlers or horns being transported must be accompanied by all edible meat unless possession of the meat has been transferred to and accepted by someone else (see *Transfer of Possession* below).

"Field" means an area outside established year-round dwellings, businesses, or other developments usually associated with a city, town, or village. "Field" does not include permanent hotels or roadhouses on the state road system or state or federally maintained airports.

Transfer of Possession

A Transfer of Possession Form can be found on the inside back cover of this booklet.

Unprocessed meat and other game parts may be transferred to others permanently (given as a gift) or may be transferred temporarily for the purpose of transport. In doing so, both you and the person taking possession must be able to provide a signed statement including: both of your names and addresses, signatures, when and where the game was taken, what specific game or parts of game changed hands, and hunting license number of the person who harvested the game. You must show this statement and the meat to an ADF&G representative if asked.

It is your responsibility to make sure that game was legally taken before you accept or transport it. If you accept game or parts of game from someone else, either permanently as a gift or temporarily in order to transport that game, it becomes your responsibility to salvage all edible meat for human consumption.

Firearms advisory for nonresident aliens

Federal regulations are in effect for temporarily importing firearms and ammunition into the United States.

Nonresident aliens (someone who is neither a citizen nor a permanent resident of the United States) must provide U.S. Customs with a pre-approved U.S. import permit and evidence they fall into an exemption category (e.g., by providing a valid Alaska hunting license/permit) before they will be allowed to import firearms or ammunition.

The Bureau of Alcohol, Tobacco and Firearms (ATF) issues the required import permit. This permit can be obtained by completing a form (Form 6 Part 1, Application and Permit for Importation of Firearms, Ammunition and Implements of War), which is available from ATF or on the ATF website. It can take 6 to 12 weeks to process the application so the permit should be applied for well in advance.

The application form for the import permit must be accompanied by a copy of an Alaska (or other U.S.) hunting license.

Contact Information:
Bureau of Alcohol, Tobacco and Firearms
Firearms and Explosives Imports Branch
Telephone: 1-800-800-3855
Website: http://www.atf.gov

Canadian firearms restrictions

Canadian laws significantly restrict transportation of firearms. To transport firearms through Canada, you must pay a \$25 fee (Canadian) and fill out a firearms declaration form. To transport a handgun through Canada, you must also receive an "Authorization to Transport" (ATT) permit; this permit must be authorized BEFORE you arrive at the border. If not, your handgun may be confiscated. An ATT permit is free, however you will still have to pay the \$25 fee and fill out a firearms declaration form. For more information or to order a copy of the Firearms Act, its regulations, application forms and other Canadian Firearms Centre publications, contact them at:

1-800-731-4000 or http://www.remp-grc.gc.ca or email: cfp-pcaf@remp-grc.gc.ca

Salvage and possession of game

Salvage of meat means to transport the edible meat to the location where it will be processed for human consumption. Successful hunters must validate their harvest ticket or permit immediately upon taking game. Once you have validated your harvest ticket or permit, you can begin to salvage. Edible meat in all cases must be salvaged, and the following information will help you understand what other requirements may be necessary for salvaging game.

Meat Salvage

Wanton waste of big game meat is an extremely serious offense punishable by a fine of up to \$10,000 and 1 year in jail.

You must salvage all the edible meat of bison, caribou, Dall sheep, deer, elk, moose, mountain goat, muskox, and spring black bear, for which seasons and bag limits exist.

You must salvage either the hide or meat of Alaska hare (in Units 18, 22, and 23), snowshoe hares, beaver, pika, and ground squirrel; for small game birds, the breast meat must be salvaged, except for geese, cranes, and swans; for these you must salvage the meat of the breast, legs, and upper wings. Additional salvage requirements for Copper Basin Community Subsistence Harvest hunts exist, see the CSH hunt conditions online at hunt.alaska.gov.

You must salvage meat unless it has been stolen, taken, or destroyed by a wild animal, lost to unanticipated weather conditions or other acts of God, or transferred to someone who accepts responsibility for salvaging and removing the meat from the field.

Big game meat you must salvage (excluding bear) includes:

- · all of the neck meat;
- all of the chest meat (brisket);
- all of the meat of the ribs:
- front quarters as far as the distal joint of the radius-ulna (knee);
- hindquarters as far as the distal joint of the tibia-fibula (hock);
- all of the meat along the backbone between the front and hindquarters (backstraps and tenderloins).

When the salvage of bear meat is required, you must salvage the meat of the front quarters and hindquarters and meat along the backbone (backstraps). When the salvage of brown bear meat is required under a subsistence permit, you must also salvage all of the meat of the neck, brisket and ribs (see bear information, pages 24-27). The meat is required to be salvaged first, and bear hides and skulls (when required to be salvaged) may be transported simultaneously with the last load of meat.

You are not required to salvage the meat of the head, guts, bones, sinew, and meat left on the bones after close trimming, or meat that has been damaged and made inedible by the bullet or arrow. These portions of the animal may be left in the field because they are not included in the definition of edible meat that must be salvaged.

Hide Salvage

You must salvage the hide of a wolf, wolverine, coyote, fox, or lynx. You must salvage either the hide or meat of Alaska hare (in Units 18, 22, and 23), snowshoe hare, beaver, pika, and ground squirrel.

You must salvage the entire hide (with claws attached) and skull of a brown/grizzly bear unless it was taken in (and not removed from) one of the subsistence hunt areas under a subsistence Registration permit (see page 25). Salvage requirements for black bear are listed on page 26.

Antler/Horn Salvage

In hunts with antler/horn restrictions, antlers/horns must be salvaged and may not be altered unless required by permit conditions. Antlers must remain naturally attached to the unbroken/uncut skull plate if the required number of brow tines aren't present.

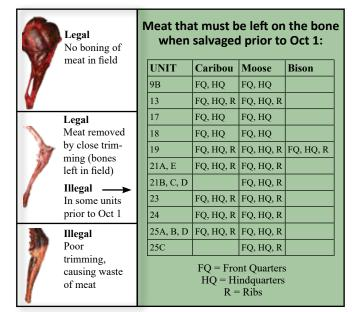
In big game hunts with antler/horn restrictions, antlers/horns may only be transported from the kill site when all edible meat salvage has been completed. The antlers/horns may accompany the last load of meat.



Horn and Antler Possession

You may not possess the horns or antlers of hunter harvested big game animals unless you also salvaged and removed the meat from the field.

You may possess horns or antlers if they were given to you by someone who salvaged and removed the meat from the field, or if you have already eaten the meat of the animal you killed.



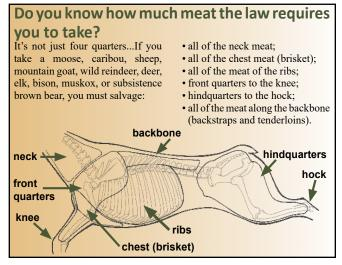
Evidence of Sex

If you take a brown/grizzly bear anywhere in the state, evidence of sex (penis sheath or vaginal orifice) must remain naturally attached to the hide until sealing requirements have been met.

If you take a black bear in Units 1-7, 14A, 14C, 15-17, or 20B, evidence of sex (penis sheath or vaginal orifice) must remain naturally attached to the hide or meat (see Black bear salvage requirements on page 26) until sealing requirements have been met.

If you kill a big game animal (other than a sheep) where the bag limit is restricted to one sex, you must keep enough of the sex organs (penis, scrotum, testicles, udder, teats, vaginal orifice) naturally attached to part of a hind quarter to show the sex of the animal, until the animal is processed for human consumption. Antlers are not proof of sex, except for deer when the antlers are naturally attached to the entire carcass with or without the viscera.

Horns are evidence of sex for Dall sheep, and they must be kept with sheep meat until it is processed for human consumption, unless a person has completed and maintains in their possession a transfer of possession form. Horns may be transported simultaneously with the final load of meat.



Proper meat care

After you have harvested an animal, it is your responsibility to follow salvage requirements, see page 22.

Never eat raw game meat. Always cook game meat thoroughly to prevent disease. Some parasites cannot be seen but may be present in the meat of any mammal. Cooking meat thoroughly eliminates risk from disease or parasites.

Field dressing

Hunters should know how to field dress and care for game meat. Some hunters waste a lot of nutritious, tasty meat because they do not know how to properly field dress game. You will be successful with any method of field dressing as long as you remember these keys to meat care: keep the meat cool, clean, and dry.

Always keep meat cool, clean, and dry

Heat is the greatest threat to game meat. To cool meat, remove the hide as quickly as possible and get the meat away from internal organs. The warmer the weather, the more urgent this becomes. Meat around the hip joint in the ham (hind leg) spoils most quickly. In weather over 60 degrees, it may be necessary to actually place the meat in cool water for 30-45 minutes to reduce the heat. A nearby creek, river, or lake will do the job. If this is necessary, the meat must be immediately dried after removing it from the water.

Boned meat is difficult to keep clean and dry

Some hunters bone the meat, that is, remove all edible meat from the bones to reduce the weight to be packed. The problem with boning is that chunks of meat placed together in a game bag are harder to keep cool and dry. In some management units in Alaska it is illegal to bone the meat in the field. The fewer cuts you make in the field, the more meat you'll get at home.

After the meat is removed from the animal it should be placed in cotton game bags. Good game bags allow air to circulate to the meat but are tough enough to hold heavy loads. The game bags also help keep the meat clean.

Game care at camp

Back at camp hang the bagged meat off the ground to help keep the meat clean and cool.

A tarp should be loosely placed over the meat pole to keep rain off the game bags. All meat should be checked daily. Any loose pieces of meat in the "hamburger" bag should be moved around each day to ensure the meat remains cool and dry. If you don't have access to a meat pole, gather branches and layer them in a grid to keep the meat off the ground. The goal is to provide good air circulation. Loosely cover the pile with a tarp to keep the meat dry.

Spray meat with citric acid to slow bacterial growth

Once all the meat is hung, remove the bags and spray the meat with a citric acid/water mixture. The meat should be sprayed until the mixture begins to run off the meat. About two ounces of citric acid for each quart of water will do the job.

Food grade citric acid can be purchased at most pharmacies or feed stores. The citric acid will slow down bacterial growth that spoils meat. It also creates a dark outer crust that makes it harder for flies to lay their eggs on the meat. Don't worry about the citric acid mixture getting the meat too wet. The mixture will dry quickly.

River float/winter hunt meat care

If you are on a river float hunt it is very difficult to keep the meat dry and cool when it is stacked inside the raft. You must remove the meat from the raft every night before you camp and hang it where it can stay cool. REMEMBER, A RAFT IS NOT A REFRIGERATOR!

If participating in a winter hunt, a phenomenon called cold shortening may affect the quality of your meat. If the meat is allowed to freeze too quickly, before the rigor-relaxation process can occur, the muscle can shrink due to loss of water, vitamins, minerals, and water soluble proteins.

Cold shortening also results in tough meat. Depending on the temperature, you may want to leave the skin on the meat or pack it with snow to prevent it from chilling too quickly until you are ready to process it.

Wildlife Parasites and Diseases

Never eat raw game meat. Microscopic parasites such as toxoplasmosis and bacteria such as Brucellosis, can be present in the meat and cause severe illness. Always cook game meat to an internal temperature of 160°F and game birds to 165°F. **If you harvest an animal you believe sick or diseased, you are still required by Alaska law to salvage the meat.** You must transport all required meat from the field to fulfill salvage requirements, even if you think the meat is not fit for consumption. ADF&G appreciates reports of diseases to better understand the health of the wildlife populations. Contact the local office with information on location, description, photographs, etc. of abnormalities you encounter while hunting or observing wildlife, or submit a report by email at dfg.dwc.vet@alaska.gov.

High risk to humans

- Trichinosis This roundworm, Trichinella nativa, occurs most commonly in the muscle of bears, lynx, and walrus. It cannot be seen so all bear, walrus, and lynx meat should be treated as if infected, and cooked to an internal temperature of at least 160°F to be safe. Freezing, smoking, drying, salting, or microwaving do not kill this parasite.
- Brucellosis A distinct, raised swelling on the knee, hock, or swollen testes of caribou is filled with this bacteria that causes stillbirths. Do not cut into swellings as this bacteria can make people very sick. Wash knives, hands and cutting boards after butchering game. Do not eat raw bone marrow and cook roasts to 160°F.

No known risk to humans

- Tapeworm cysts These are common and different types are found in the muscle, liver, and lungs of ruminants, including moose, caribou, deer, etc. They are oblong, semi-clear, fluid-filled sacs with a white spot 'head' at one end. People cannot get the adult tapeworm directly from the animal. Simply cut the cysts from the meat or cook the meat thoroughly.
- Legworm This roundworm is a white worm up to eight inches long under the skin of the legs or brisket and is found in moose and caribou.
 It does not affect humans, or the edibility of meat. For details and more information on moose or caribou health and diseases, look for our pocket field guides at any ADF&G office.

Under surveillance

- Respiratory diseases in wild sheep and goats If harvested animals have
 abnormal lung tissue (lungs should be spongy and uniform pink, except
 for bloodshot areas), call the nearest ADF&G office and send an email to
 dfg.dwc.vet@alaska.gov. Record the location, take photos of the carcass
 and abnormal tissue, and collect a lung for submittal to your nearest
 ADF&G office.
- Moose winter tick No risk to humans, high risk to moose. Hair loss in a triangle pattern on the neck is a sign of moose winter tick. Present in B.C. and the Yukon Territories but has not been detected in Alaska. Report signs of 'ghost moose' or neck hair loss November-March and submit ticks from big game only to ADF&G.
- Chronic Wasting Disease (CWD) No risk to humans, high risk to deer, elk, and moose. To date, CWD has NOT been detected in free ranging Alaska wildlife. Elsewhere, infected deer species show signs including extreme weight loss, excessive salivation, stumbling, and tremors. Report these signs to ADF&G with an exact location/waypoint.
- Brain worm/moose sickness No risk to humans. Carried by mule and white-tailed deer. Causes moose to hold head tilted, walk in circles, and appear to be blind. Report these signs to ADF&G with an exact location/waypoint.
- Highly Pathogenic Avian Influenza this infection has been deadly in some birds and wild carinvores in Alaska. It is a concern for domestic animals and human health. Do not consume animals that behave abnormally or were found dead and do not let pets scavenge dead birds/wildlife.

Go to www.adfg.alaska.gov and search "Parasites and Diseases" for links to additional information and hot topics.

Important information for all bear hunters

Nonresident brown/grizzly bear hunters must be accompanied in the field by an Alaska-licensed guide or a resident relative within second-degree of kindred. (See guide info, page 10.)

Locking-tag requirements

Nonresidents must purchase a locking-tag in addition to their license to hunt either a black or brown/grizzly bear. Harvest tickets and permits may also be required.

Resident hunters do not need a locking-tag to hunt black bears.

Resident hunters must possess a \$25 lockingtag to hunt brown/grizzly bear in Units 1-10, 14, and 15 (however, no locking-tag is required for Registration hunt RB525 in Units 9 and 10 or subsistence hunt RB502 in Unit 9).

Big game locking-tags are valid from the date of purchase through December 31 of that year. Locking-tags must be locked on a part of the animal required to be salvaged prior to leaving the kill site and must remain there until the animal is prepared for storage, consumed, or exported.

Bear locking-tags may not be transferred to another hunter. A nonresident bear lockingtag may be used for any other species for which the locking-tag fee is of equal or lesser value, but you must have a harvest ticket or permit (if required) for that species.

A hunter less than 10 years old is not allowed to kill a bear, except under direct, immediate supervision of a licensed hunter at least 18 years old. The bear is then counted against the licensed hunter's bag limit. (See youth hunting information, page 13.)

In Units 1-5, and in Unit 8, bears wounded by a hunter count toward the bag limit for the regulatory year, but do not count toward the every four regulatory year bag limit. "Wounded" means there is a sign of blood or other sign that the bear has been hit by a hunting projectile.

You may not transport or export any untanned bear hide or skull from Alaska until it has been sealed.

All bear hides intended for sale must be sealed.

Evidence of sex

If you take a brown/grizzly bear anywhere in the state, evidence of sex (penis sheath or vaginal orifice) must remain naturally attached to the hide until sealing requirements have been met.

If you take a black bear in Units 1-7, 14A, 14C, 15-17, or 20B, evidence of sex (penis sheath or vaginal orifice) must remain naturally attached to the hide or meat (see Black bear salvage requirements on page 26) until sealing requirements have been met.

Salvage for brown/grizzly bears

You must salvage the entire hide (with claws attached) and skull of a brown/grizzly bear unless it was taken in (and not removed from) one of the subsistence hunt areas under a subsistence Registration permit (see

Salvage for black bears

Meat: In all areas of the state during Jan 1-May 31, edible meat must be salvaged and removed from the field. This meat may not be used for pet food or bait.

In Units 19A, 19D upstream from the Selatna and Black River drainages, 19E, 21B, 21C, 21D, 24, and 25D, the edible meat of black bears, taken under customary and traditional use activities at a den site, must be salvaged.

The hide and skull may not be transported from the field until the edible meat has been salvaged.

Skull AND Hide or Skull AND Meat: In Units 1-7, 14A, 14C, 15-17, and 20B, the skull must be salvaged and removed from the field year round for sealing; during June 1-Dec 31, either the hide with claws attached (for sealing) or the meat must also be salvaged and removed from the field. If salvaging the meat, the hide and/or skull may not be transported from the field until the edible meat has been salvaged.

Hide or Meat: In Units 9-13, 14B, 18-19, 20 (except 20B), and 21-26 during June 1-Dec 31, either the hide (with claws attached) or the meat must be salvaged and removed from the field.

(See definition of edible meat, page 34.)

Sealing requirements

All brown/grizzly bears must be sealed. Black bears taken in Units 1-7, 14A, 14C, 15-17, and 20B must be sealed. Sealing means taking the skull and hide (with claws and evidence of sex attached) of the bear you killed to an officially designated "sealing officer." The skull must be skinned from the hide and both must be unfrozen. Sealing must be completed within 30 days of kill, or less as required by permit conditions. During June 1-Dec 31, if the hide is not salvaged, only the skull will be sealed.

The sealing officer asks questions about when, where, and how the bear was taken, measures the skull and may pull a small tooth or take other biological samples. Then the officer locks a metal or plastic seal on the hide and on the skull. The seal must remain on the hide until the tanning process begins and on the skull until it is cleaned for display. Part of the sealing requirement is that you sign the sealing certificate. If you can't get your bear to a sealing officer in person, you must complete and sign a temporary sealing form available from any ADF&G office. You must also make sure someone takes the bear and the temporary certificate to the sealing officer within the time required.

If you are a nonresident and kill a bear while on a guided hunt or while hunting with an Alaska-licensed resident relative within second-degree of kindred, both you and your guide or resident relative must sign the sealing certificate or temporary sealing certificate.

Special sealing requirements apply within the brown bear subsistence Registration permit (see subsistence hunt areas on page

If you kill a brown/grizzly bear in Unit 8, you may not take the bear out of that unit until it has been sealed.

Black bear hides and skulls may be sold after sealing.

Brown bear hides (with claws attached) and skulls from bears harvested in areas with a two brown bear bag limit per regulatory year may be sold after sealing; a permit is required. Hides and skulls will be permanently marked by ADF&G.

Important information regarding the use of motorized vehicles:

You may **not** drive, harass, herd, or molest a bear with any motorized vehicle, such as a snowmachine. While you may use a motorized vehicle to locate a bear, you may **not** use a motorized vehicle to pursue a bear that is fleeing. In addition, you may **not** use a motorized vehicle to drive a bear to another hunter. See page 18 for exceptions.

Brown/grizzly bear bag limits

Depending on where you hunt, brown/grizzly bear bag limits are either one bear every four regulatory years, one bear every regulatory year, or two bears every regulatory year. A regulatory year is July 1 through June 30. See the unit you intend to hunt for bag limit information.

One bear every four regulatory years

If you kill a bear in any "one bear every four regulatory years" area you may kill a bear in any "one bear every regulatory year" or "two bears every regulatory year" areas during the next regulatory year, but you <u>MAY NOT</u> kill a bear in any "one bear every four regulatory years" area for four regulatory years.

One bear every regulatory year

If you kill a bear in any "one bear every regulatory year" area, you may kill a bear in any legal area of the state during the next regulatory year.

Two bears every regulatory year

You may kill two bears in any "two bears every regulatory year" area. If you have already killed a bear in any other legal area of the state, you may kill one more bear in areas where the bag limit is "two bears every regulatory year" during the same regulatory year. You may kill a bear in any legal area of the state during the next regulatory year.

Brown/grizzly bear subsistence hunting

Resident hunting by subsistence Registration permit for brown/ grizzly bears used for food is allowed in Units 9B, all drainages in 9E that drain into the Pacific Ocean between Cape Kumlium and the border of 9E and 9D, 17, 18, that portion of 19A and 19B downstream of and including the Aniak River drainage, 21D, 22-24, and 26A. Hunters may hunt under an alternate set of regulations adopted to better allow subsistence use of brown bears. General brown bear hunting seasons remain in effect in these areas.

Registration subsistence hunts in Units 9B, 9E, 18, 19B, 22C, and 24, have a bag limit of one bear every regulatory year. Registration subsistence hunts in Units 17, 18, 19A, 19B, 21D, 22A, 22B, 22D, 22E, 23, 24B, 24C, 24D, and 26A have a bag limit of two bears every regulatory year. Taking a brown bear in one of these areas under a subsistence permit does not count in the "one bear every four regulatory years" bag limit restriction in other units.

Subsistence regulations versus general regulations within the brown bear subsistence areas:

Subsistence hunting

- see units for bag limits
- meat must be salvaged for human consumption and may not be used as bait
- •no locking-tag required but you must register to hunt
- hide and skull need not be sealed unless removed from subsistence area or presented for commercial tanning; if sealing is required, it must be completed by a designated sealing officer; at the time of sealing, the skin of the head and front claws are removed and kept by ADF&G
- •no use of aircraft for subsistence hunting in Units 21D, 22-24, and 26A
- see units for season dates.

General hunting

- see units for bag limits
- meat need not be salvaged
- •\$25 locking-tag may be required for residents
- see units for seasons
- hide and skull must be sealed by a designated sealing officer

See unit pages (39140) for information
on where subsistence
permits are available.
For specific
information on hunts
listed in unit pages,
please call the ADF&G
office in or nearest the
subsistence area where
you want to hunt.

In units with a brown/grizzly bear bag limit of one bear every four regulatory years...

last successful hunt was:	next opportunity to hunt is:
fall '21 - spring '22	fall '25 - spring '26
fall '22 - spring '23	fall '26 - spring '27
	fall '27 - spring '28
	fall '28 - spring '29
	, ,

Other bear regulations

Bears taken under a predator control permit do not count against the statewide bag limit for bears.

You MAY NOT take black or brown/grizzly bear cubs or sows accompanied by cubs; however, black bear cubs and sows accompanied by cubs may be taken by resident hunters Oct 15-Apr 30 under customary and traditional use activities at a den site in Unit 19A, that portion of Unit 19D in the Kuskokwim River drainage upstream from the Selatna and Black River drainages, Unit 19E, Units 21B, 21C, 21D, 24, and 25D. In addition, black bear cubs and sows accompanied by cubs may be taken by resident hunters year-round in Unit 25D.

"Cub bear" means a brown/grizzly bear in the 1st or 2nd year of life, or a black bear (including cinnamon and blue color phases) in the 1st year of life.

You MAY NOT buy or sell any part of a brown/grizzly bear *EXCEPT*:

- •an article of handicraft made from the fur of a bear;
- •for brown/grizzly bears taken in brown bear control areas with a control permit, ADF&G will issue permits allowing permittees to sell untanned hides (with claws attached) and skulls, after sealing. See predator control supplement online;
- brown bear hides (with claws attached) and skulls from bears harvested in areas with a two brown bear bag limit per regulatory year may be sold after sealing; a permit from ADF&G is required. Hides and skulls will be permanently marked by ADF&G.

You MAY NOT hunt or kill brown/grizzly bears within one-half mile of garbage dumps or landfills.

You <u>MAY</u> use the carcass of a skinned brown/grizzly or a black bear taken June 1–Dec 31, as animal food or bait as long as the black bear hide was salvaged. (See *Use of Game*, page 17.)

If you take a brown/grizzly bear in a brown bear subsistence area under a Registration permit for subsistence purposes, you are required to salvage all meat for human consumption; salvage of the hide or skull is optional.

If you wish to hunt black bears with dogs, you must first obtain a permit from the ADF&G office nearest the area you wish to hunt. You may not hunt brown/grizzly bears with dogs.

Bears killed in defense of life or property must be skinned and the hide (with claws and evidence of sex attached) and skull turned over to an ADF&G representative. (See *Emergency taking of game*, page 16.)

Brown/grizzly bears <u>MAY NOT</u> be taken over bait or scent lures *EXCEPT under conditions of a bear baiting permit in Units 7, 11-13, 14A, 14B, 14C remainder, 15-16, 18-21, 23, 24B, 24C, 24D, 25C, and 25D.*

Bear baiting seasons and requirements

Bear bait stations may be established in certain areas. All bait stations must be registered with ADF&G in person or by phone (see page 2). All persons who wish to register a bait site must have successfully completed an ADF&G-approved bear baiting clinic. Clinics are available in person or online at http://www.adfg.alaska.gov/index.cfm?adfg=bearbaiting.main

Bait stations may be registered 15 days prior to the start of the season. Bait may not be placed at the site until the season is open.

TO REGISTER A BAIT STATION YOU MUST:

- Be at least 18 years old.
- Have successfully completed an ADF&G-approved bear baiting clinic.
- Provide ADF&G with a specific description of the location where you will place bait.

ADF&G may prohibit bear baiting in certain areas.

You will be given a sign to post at your bear bait site. You may use this sign or make your own, but the sign must clearly identify the site as a "Bear Bait Station" and display:

- 1. the bear bait site number assigned by ADF&G, and
- 2. your hunting license number and hunting license numbers of others who hunt over that bait station.

You **MAY**:

- Place bait at only 2 bait stations at the same time. Only biodegradable materials may be used for bait. Scent lures may also be used. The skinned carcasses of furbearers, fur animals, unclassified game, and small game (other than birds) may be used as bait. If fish or big game is used, only the head, bones, guts, and skin may be used; however, in Units 7 and 15, fish or fish parts may not be used for bait.
- Other hunters may use, place bait at, or maintain your bait station with your written permission. Written permission must be carried in the field.
- In Units 6-7, 9, 11-13, 14A, 14B, 15-17, 19-21, and 24-25, a registered guide may operate up to 10 bait stations at a time in each guide use area they are registered to operate in. A guide contract is required for each hunter.
- In Units 7, 9, 11-13, 14A, 14B, 15-21, 23-25, 26B, and 26C, black bears (and brown bears where allowed-see units listed below, but not including 14C remainder, 20D south of the Tanana River, and 25C) may be taken at permitted bait stations the same day you have flown provided you are at least 300 feet from the airplane. This is **NOT** allowed on National Park Service lands.
- In Units 7, 11-13, 14A, 14B, 14C remainder, 15-16, 18-21, 23, 24B, 24C, 24D, 25C, and 25D brown/grizzly bears may be taken at bear bait stations. Hunters must comply with seasons, bag limits, salvage, and sealing requirements for brown/grizzly bears (Registration permits and locking-tags may be required in some areas, contact ADF&G for details).

You **MAY NOT**:

- Set up a bait station within 1 mile of a:
 - »house (including your own home), »school.

 - »business.
 - »developed recreational facility,
 - »campground, or
 - »permanent dwelling including a seasonally-occupied cabin (including your own). Establishing bait stations within 1 mile of a seasonally occupied cabin is allowed in some areas. (See page 27 for the list of places this is allowed.)
- Set up a bait station within one-quarter mile of: »a publicly maintained road or trail,
 - »the Alaska Railroad.
 - »the Unit 14 shorelines of the Susitna River and Little Susitna River south of the Parks Highway bridge, or »the Unit 7 or 15 shorelines of the Kenai River (including Kenai Lake and Skilak Lake),
 - »the Unit 15 shorelines of the Kasilof and Swanson rivers.
- Take money, bartered goods, or services from someone who uses your bait station. This does not apply to a registered guide-outfitter, master guide-outfitter or employee of the contracting guide for providing big game hunting services.
- Use another's bait station without their written permission. You must write your hunting license number on the permit at each site you intend to hunt over and written permission must be carried in the field.
- · Use game cameras that can send messages through wireless communication.

Black bear salvage requirements

= Sealing required, skull must be salvaged = Sealing not required				
Units	Jan 1 - May 31 *Evidence of sex must remain naturally attached to the hide.	June 1 - Dec 31 *Evidence of sex must remain naturally attached to salvaged meat or hide.		
1-7, 14A, 14C, 15-17, 20B	Meat, Hide*, Skull	Skull AND Meat* or Skull AND Hide*		
9-13, 14B, 18-19, 20A, 20C, 20D, 20E, 20F, 21-26	Meat	Meat or Hide		

Bowhunters wishing to hunt bears over bait in Units 7 and 14-16 are required to complete an IBEP or equivalent course, and proof of certification must be carried in the field.

All bait, litter, and equipment must be removed from the bait site when hunting is completed. This includes all attractants. In this section, "equipment" means barrels, tree stands, game cameras, and other items associated with a bear bait station. Tree stands may be left in the field year-round with permission of the landowner or such other person authorized to give permission.

Areas Open for Bear Baiting	Dates
Units 1A, 1B, 1C*, 2-3, 5, 6A, 6B, 6C	Apr 15-June 15
Unit 6D*	Apr 15-June 10
Units 1D*, 7*, 9, 11-13*, 14A*, 14B*, 14C remainder*, 15*, 20**, 23, 24A, 25A, 25B, and 25C	Apr 15-June 30
Unit 16*	July 1-Oct 15 Apr 15-June 30
Unit 17	Apr 15-May 31
Unit 18	Apr 1-June 30
Units 19, 21A, and 21E	Aug 1-Oct 31 Apr 15-June 30
Units 21B, 21C, 21D, 24B, 24C, 24D, and 25D	Aug 1-Sept 30 Apr 15-June 30

*Bait MAY NOT be used and bait stations MAY NOT be registered in the following areas:

- Unit 1C, those portions within the City and Borough of Juneau.
- Unit 1D, that portion of the Chilkat Peninsula south of the Haines Hwy and within 1 mile of the Haines Hwy, Lutak Road, the Porcupine Mine road to the confluence of the Porcupine and Klehini rivers, and the Chilkat Lake road from the Porcupine Bridge to Chilkat Landing on the Tsirku River.
- Unit 6D, Blackstone Bay and Harriman Fiord.
- Unit 7, Resurrection Creek and tributaries and within one-quarter mile of the shoreline of the Kenai River (including Kenai Lake).
- Unit 13, within one-quarter mile of the Alyeska pipeline and pipeline access road from mile 75 of the Richardson Hwy (where the pipeline crosses the Tonsina River) north to the unit boundary at mile 227 of the Richardson Hwy (Black Rapids).
- Units 14A, 14B within one-quarter mile of the shorelines of the Susitna River, and Little Susitna River south of the Parks Hwy Bridge.
- Unit 14C remainder, the Glacier Creek drainage outside of Chugach State Park.
- Unit 15, within one-quarter mile of the shoreline of the Kenai River (including Skilak Lake), Kasilof River, and Swanson River.
- Units 13E and 16A in Denali State Park.

**Chena River State Recreation Area: additional hunting, shooting, and off-road vehicle use restrictions apply. Call DNR at (907) 451-2695 for specific information.

Bait \underline{MAY} be used within 1 mile of seasonally occupied cabins, provided the cabin is on the opposite side of the river from the bait site, in the following areas:

- 11 and 13, the Copper River north of Miles Lake.
- 16, the Beluga, Susitna, and McArthur rivers, the Deshka River (Kroto Creek) below its confluence with Trapper Creek, the Yentna River below its confluence with the Skwentna River, and Alexander Creek.
- 12, 20, 21, and 25, the Tanana and Yukon Rivers
- Unit 19, the Kuskokwim River
- Unit 25, the Porcupine River

It is legal to take a wolf at a bear bait station during an open wolf hunting season, provided the hunter has a hunting license, and the following are not present at the bait site: chemicals, scent lures, human food, animal food, mineral supplements, or garbage. In addition, if game parts are used as bait, only those parts not required to be salvaged may be used. (See page 26 for game that may be used as bear bait.)

Deer in Alaska


Hunters now have the opportunity to harvest mule and white-tailed deer in Alaska. In order to learn more about mule and white-tailed deer entering the state, the Board of Game made it possible for hunters to harvest those deer in Units 1, 5, 11-13, 20, and 25. There is no closed season, no harvest ticket/permit required, and no bag limit. Hunters who harvest these deer are required to salvage the entire carcass. Hunters do not have to contact an ADF&G office prior to harvest, but should understand which samples are requested. Hunters may submit the following samples at a local office such as Anchorage, Delta Junction, Douglas, Fairbanks, Palmer, and Tok: head with brain and skull plate intact, heart with lungs attached, liver, hide, one hoof, pellets (1/4 cup).

Go online for more information: hunt.alaska.gov

Mule deer

Does: 110-165 lbs Bucks: 150-250 lbs

Not common in Alaska. Narrow white tail with a black tip. Large, mule-like ears. Bucks grow bifurcated antlers (each beam forks) that are commonly larger than Sitka black-tailed deer antlers.





White-tailed deer

Does: 100-160 lbs Bucks: 150-225 lbs

Not common in Alaska. Wide tail; outside of tail is brown, underside is bright and visible while nervous or fleeing. Bucks grow antlers with individual tines diverging off the main beam.





Sitka black-tailed deer

Does: 80-120 lbs Bucks: 120-200 lbs

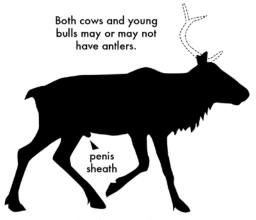
Common in Southeast Alaska, Prince William Sound, and Kodiak. Outside of tail is entirely black or dark brown. Bucks grow bifurcated antlers (each beam forks) that are commonly smaller than mule deer antlers.





Identifying a legal caribou

In all hunts limited to one sex, evidence of sex must remain naturally attached to the meat.



penis sheath, peeing forward = bull caribou

Bull

- 1. The best method to identify bulls is to determine the presence of a penis sheath. On young bulls (1- to 3-years-old) the sex organs are less apparent. The white rump patch is narrower on bulls than cows.
- 2. Antlers are well developed (3+ feet) in mature bulls. Young bulls typically have smaller antlers with relatively small brow tine/shovel development, and often cannot be distinguished from a cow using antler development alone.
- 3. Bull caribou have antlers from May through part of the winter. The oldest bulls drop antlers first, sometimes as early as November, while young bulls (yearlings and 2-year-olds) may not drop their antlers until April.



vulva patch, peeing backward = cow caribou

Cow

- 1. The vaginal opening (the lower and larger of two dark oval areas) is apparent when viewed carefully from the rear. The white rump patch is wider on cows than bulls.
- 2. The antlers of cows are smaller than those of most bulls, with the exception of many yearling bulls and a small percentage of 2-year-old bulls.
- 3. Most cow caribou have antlers from June through April of the following year.

Cows and young bulls may look alike when their tails are down.

Special meat salvage requirements:


Edible meat must be salvaged. In addition, for caribou taken before October 1:

- In Units 9B, and 17-18, the edible meat of the **front quarters** and **hindquarters** must remain naturally attached to the bone until the meat has been transported from the field or is processed for human consumption (see page 22).
- In Units 13, 19, 21A, 21E, 23, 24, 25A, 25B, and 25D the edible meat of the **front quarters**, **hindquarters**, and **ribs** must remain naturally attached to the bone until the meat has been transported from the field or is processed for human consumption (see page 22).

Additional salvage requirements for Copper Basin Community Subsistence Harvest hunts exist, see the CSH hunt conditions online at hunt.alaska.gov.

Caribou Hunters:

Know Your Targets! Be sure to check out the caribou identification guide online at:
http://www.adfg.alaska.gov/index.cfm?adfg=caribouhunting.resources

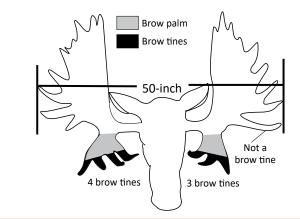


Identifying a legal moose in antler restricted hunts

In many units, regulations restrict the harvest of bull moose to a specific antler size or configuration. The accompanying illustrations provide general assistance to hunters in field identification of moose antler size and configuration. It must be emphasized that moose antlers vary considerably. Each hunter is responsible for determining if a moose is legal before attempting to take it.

Legal bull moose in areas with a 50-inch antler OR number of brow tines restriction:

Antler restrictions are defined by both an antler spread and a brow tine restriction. The brow tine portion of the 50-inch antler restriction is intended to help verify a legal moose if the hunter is uncertain about antler spread. If uncertain about the antler spread, count brow tines. If uncertain about the number of brow tines, don't shoot!



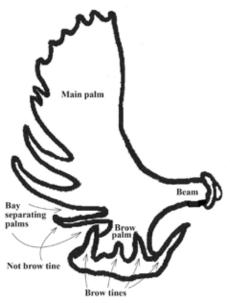
50-inch antlers means the antlers of a bull moose with a spread of 50 inches or more measured in a straight line perpendicular to the centerline of the skull.

In some areas of the state, bulls with antlers less than 50 inches wide are legal if they have at least 3 brow tines on EITHER side. In other areas, bulls with antlers less than 50 inches wide must have at least 4 brow tines on EITHER side to be legal. Be sure to check the regulations for the brow tine minimum requirement in the area you are hunting.

However, if the antlers are 50 or more inches wide, it doesn't matter how many brow tines are present, the moose is legal. Likewise, if the moose has the required number of brow tines, it is legal regardless of the antler spread.

To accurately identify and count brow tines, bulls must be viewed from the front; viewing from the side runs a risk of counting main palm points as brow tines. Distinguishing legal brow tines can be difficult. Brow tines emerge from the brow palm or near the base of the antler and typically project forward.

Antlers must be salvaged where there are antler restrictions; such antlers must remain naturally attached to the unbroken or uncut skull plate if the required number of brow tines are not present. If antlers must be salvaged, they may not be altered prior to completion of all salvage requirements.




"Brow tine" means a tine emerging from the first branch or brow palm on the main beam of a moose antler; the brow palm is separated from the main palm by a wide bay; a tine originating in or after this bay is not a brow tine.

Identifying a point or tine: not a point

A point or tine is an antler projection at least one inch long, and longer than it is wide, with the width measured one inch or more from the tip; an antler point or tine originating within 2 inches from the base, and less than 3 inches in length will not be counted as a brow tine or point.

The use of electronic calls for moose hunting is prohibited.

Legal bull moose in areas with a spike-fork restriction



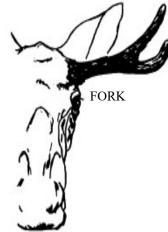
"Spike" means antlers of a bull moose with only one tine on at least one side; male calves are not spike bulls.

Legal bull moose in areas with a spike restriction (only in Units 7 and 15)


A spike-fork bull is legal if it has one antler on either side that is a SPIKE (1 point) or a FORK (2 points). The antler on the other side can be any configuration. Male calves are not considered spike bulls. Bulls with palmated antlers (paddles) seldom are legal under the "spike or fork" requirement.

A spike bull is legal if it has one antler on either side that is a SPIKE (1 point). The antler on the other side can be any configuration. Bulls with palmated antlers (paddles) seldom are legal under the "spike" requirement.

In Units 7 and 15, hunters must successfully complete the Moose Hunter Orientation prior to hunting moose. The orientation is available online at hunt.alaska.gov, and proof of certification must be carried in the field. See page 88 for more details.



"Fork" means antlers of a bull moose with only two tines on at least one antler.



Some male calves have a small amount of antler growth covered with hair and skin. These are still calves and are not legal in a spike, spike-fork, or antlered bull hunt. Male calves are only legal in antlerless, any moose, or any bull hunts that do not specifically prohibit the taking of calves.

If antlers must be salvaged, they may not be altered prior to completion of all salvage requirements. A damaged, broken or altered antler is not considered a spike-fork antler in Units 1B, that portion of 1C south of Point Hobart, including all Port Houghton drainages, and 3.

Special meat salvage requirements:

Edible meat must be salvaged. In addition, for moose taken before October 1:

- In Units 9B, and 17-18, the edible meat of the **front quarters** and **hindquarters** must remain naturally attached to the bone until the meat has been transported from the field or is processed for human consumption (see page 22).
- In Units 13, 19, 21, and 23-25, the edible meat of the **front quarters**, **hindquarters**, and **ribs** must remain naturally attached to the bone until the meat has been transported from the field or is processed for human consumption (see page 22).

Additional salvage requirements for Copper Basin Community Subsistence Harvest hunts exist, see the CSH hunt conditions online at hunt.alaska.gov.

To better understand the spike-fork 50-inch antler restriction, check out the DVD 'Is This Moose Legal?' at your nearest ADF&G office or online: www.legalmoose.adfg.alaska.gov
For some hunts, viewing of this video is required prior to hunting.

Attention all Nonresident Moose Hunters!

Nonresident moose hunters are required to successfully complete a Nonresident Moose Hunter Orientation course prior to hunting, proof of completion is required in the field. The orientation is available online at hunt.alaska.gov.



3-year-old bull in spring (left) 3-year-old cow in spring (right)



2-year-old bull in spring (center left) 3-year-old bull in spring (center right)



3-year-old bull in fall



Mature bull in fall



Mature cow in fall



Bull muskox horn characteristics:

- Young bulls have larger horn mass than cows, but incomplete growth of a horn boss. (Figs. 1 & 2)
- By fall, 3-year-old bulls have a thin, but developed horn boss. (Fig. 3)
- Mature bulls (4 years old and older) develop a thick horn boss at the base of each horn. (Fig. 4)
- All mature bulls have horns that are thicker and more massive than mature cows (Figs. 4 & 5)
- It is unreliable to identify sex based solely on the color of horn tips or presence of white hair between horns.

Cow muskox horn characteristics:

- Cows do not have a horn boss at any age. Mature cows (4 years old and older) have horn bases that are small, dark, and visible. (Fig. 5)
- Cow horn diameter is smaller and less massive than bulls. From a distance, the length of the hook may be similar to bull horns.
- Young cows have incomplete growth of horn bases and considerable white hair between the horns.

How many animals do you see in Fig. 6?

- Know what is behind your target before you shoot.
- Muskox cluster together as herd animals making separate individuals hard to see.
- Calves, yearlings, and 2-year-olds often stand behind larger animals for protection.
- Take your time! The group will eventually disperse giving you a clear shot.

Trophy destruction required in some consists which of removing the horns within 2 inches of the eve level at the kill site. See permit for details.



Photos courtesy of:

Figs. 2,4,6: Patrick Jones

Identifying a legal ram

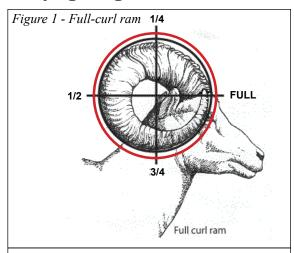
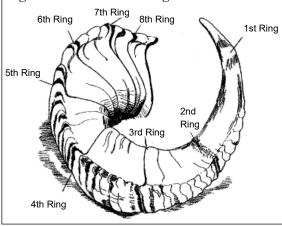


Figure 2 - Ram with both horns broken



Figure 3 - Annual horn rings



Attention all Sheep Hunters!

Beginning July 1, 2026, a person must have successfully completed a department-approved hunter orientation course before hunting sheep in any general season harvest ticket hunt from Aug 10-Sept 20, where the bag limit is one ram with full-curl horn or larger. Course materials will be posted at hunt.alaska.gov when they become available.

A legal ram under a full-curl regulation is:

- A full-curl ram, whose tip of at least one horn has grown through 360° of a circle described by the outer surface of the horn, as viewed from the side (**Figure 1**).
- A ram with the tips of both horns broken which means the lamb tip is completely absent. Horn tips that are chipped or cracked are not considered broken if any portion of the lamb tip is present (**Figure 2**).

Lamb tip characteristics:

- »a length of less than four inches;
- »the inside surface of the lamb tip is distinctly concave when compared to the remainder of the horn;
- whe lamb tip is the section of a horn grown during the first six months of a sheep's life and is the section of horn distal of the first annulus, which is the swelling of the horn that forms during the first winter of life.
- A ram at least 8 years old as determined by counting annual horn rings and segments (**Figure 3**). If a ram's horns are not legal based on degree of curl or broken tips, you are responsible for counting at least 8 true annuli before attempting to take the ram. It is difficult and ill-advised to age a ram in the field by only counting horn rings because of false annuli and narrow horn segments on older rams.

For more tips on judging legal sheep visit: <u>hunt.alaska.gov</u>

A legal ram under an any ram hunt is:

Any ram. It can be difficult to tell the difference between ewes and young rams.

Ram horn sealing requirements:

Horns from rams harvested in areas where sealing is required must be **permanently** sealed prior to exporting from Alaska; it is illegal to transport sheep horns outside the state before sealing. **The horns, along with the harvest or permit report, must be presented to an ADF&G representative for sealing** within 30 days of the date of kill, or sooner if permit or harvest ticket requires. Horns must be attached to the skull plate for sealing purposes. If the hunter is unable to present horns in person for sealing, another individual must provide the hunter's completed harvest report with horns at the time of sealing.

NOTE: Sheep sealing is available at most ADF&G offices Monday through Friday, except holidays. Sheep sealing is not available anywhere in Arctic or Western Alaska, so plan accordingly.

In areas where sheep horns must be sealed, they may not be altered prior to sealing.

From Aug 1-Sept 20, aircraft may only be used by and for sheep hunters to place and remove hunters and camps, maintain existing camps, and salvage harvested sheep. A person may not use or employ an aircraft to locate sheep or direct hunters to sheep during the open sheep hunting season. This prohibition does not prohibit any flight maneuvers necessary to make an informed and safe landing in the field.

More information on sheep, including the 'Dall Sheep Hunting Full-Curl Identification Guide', is available at http://www.adfg.alaska.gov/index.cfm?adfg=sheephunting.resources

Definitions

airport - an airport listed in the current Federal Aviation Administration Alaska supplement and aviation chart.

antler - the annually cast and regenerated bony growth originating from the pedicle portion of the skull in members of the deer

antlerless - the absence of antlers.

ATV (all-terrain vehicle) - a motorized tracked vehicle, or a vehicle with four or more wheels operated on land weighing less than 1,000 pounds dry weight, except for snowmachines.

bag limit - the maximum number of animals of any one game species a person may take in the unit or portion of a unit in which the taking occurs. Animals disturbed in the course of legal hunting do not count toward the bag limit.

bait - any material, excluding scent lures, placed to attract an animal by its sense of smell or taste; bait does not include those parts of legally taken animals that are not required to be salvaged as edible meat if the parts are not moved from the kill site.

big game - black bear, brown/grizzly bear, bison, caribou, Sitka black-tailed deer, elk, mountain goat, moose, muskox, Dall sheep, wolf, and wolverine.

boat - a vehicle, vessel, or watercraft operated in or on water deep enough to float it at rest; includes hovercraft, airboats, personal watercraft, amphibious vehicles.

bow - see page 20.

brow tine - a tine emerging from the first branch or brow palm on the main beam of a moose antler; the brow palm is separated from the main palm by a wide bay; a tine originating in or after this bay is not a brow tine; an antler point or tine originating within 2 inches from the base, and less than 3 inches in length, will not be counted as a brow tine; see pages 30-31.

brown bear - Ursus arctos, including grizzly bears; the terms brown bear and grizzly bear are synonymous.

buck - a male deer.

bull moose - a male moose.

calf - a moose, caribou, elk, muskox, or bison less than 12 months old.

crossbow - a bow, mounted on a stock, which mechanically holds the string at partial or full draw, that shoots projectiles which are generally called bolts or quarrels.

cub bear - a brown/grizzly bear in 1st or 2nd year of life, or a black bear (including the cinnamon and blue color phases) in the Ist year of life.

dire emergency - a situation in which a person:

- (A) is in a remote area;
- (B) is involuntarily experiencing an absence of food required to sustain life;
- (C) will be unable to perform the functions necessary for survival, leading to high risk of death or serious and permanent health problems, if wild game food is not immediately taken and consumed; and
- (D) cannot expect to obtain other food sources in time to avoid the consequences described in (C) above.

domestic mammals - muskox, bison, elk, and reindeer, if lawfully owned.

domicile - the true and permanent home of a person from which the person has no present intention of moving and to which the person intends to return when the person is away.

drainage - the area of land drained by a creek, stream, or river unless further defined in regulation.

Drawing permit - a permit issued to a limited number of people selected by means of a lottery held for people who have submitted a valid application for the permit and who agree to abide by the conditions specified for each hunt.

edible meat -

big game (except bear): the meat of the ribs, neck, brisket, front quarters as far as the distal joint of the radius-ulna (knee), hindquarters as far as the distal joint of the tibia-fibula (hock), and the meat along the backbone between the front and hindquarters;

bear: the meat of the front quarters and hindquarters and meat along the backbone (backstrap);

small game birds (except cranes, geese, and swan): the meat of the breast;

cranes, geese, and swan: the meat of the breast, the meat of the legs (femur and tibia-fibula), and the meat of the upper wings (humerus);

However, edible meat of big game or small game birds does not include: meat of the head, meat that has been damaged and made inedible by the method of taking; bones, sinew, and incidental meat reasonably lost as a result of boning or a close trimming of the bones; or viscera.

field - an area outside of established year-round dwellings, businesses, or other developments associated with a city, town, or village; "field" does not include permanent hotels or roadhouses on the state road system or state or federally maintained airports.

front quarter - the front leg and shoulder, including the scapula, as far as the distal joint of the radius-ulna.

full-curl horn - see page 33.

fur animal - beaver, coyote, Arctic fox, red fox, lynx, flying squirrel, ground squirrel, or red squirrel that has not been domestically raised; fur animal is a classification of animals subject to taking with a hunting license.

furbearer - beaver, black bear, coyote, Arctic fox, red fox, lynx, fisher, marten, mink, weasel, muskrat, river otter, squirrel, marmot, wolf, or wolverine; furbearer is a classification of animals subject to taking with a trapping license.

game - any species of bird, reptile, or mammal, including a feral domestic animal, found or introduced in the state, except domestic birds and mammals; game may be classified by regulation as big game, small game, furbearers or other categories.

grizzly bear - the terms brown bear and grizzly bear are synonymous.

handicraft - a finished product in which the shape or appearance of the natural material has been substantially changed by skillful use of hands, such as sewing, carving, etching, scrimshawing, painting, or other means and which has substantially greater monetary and aesthetic value than the unaltered natural material alone.

harass - to repeatedly approach an animal in a manner which results in the animal altering its behavior.

hide - see skin.

highway - the driveable surface of any constructed road.

hindquarter - means the hind leg, excluding the pelvis, as far as the distal *joint of the tibia-fibula (hock).*

household - that group of people domiciled in the same residence.

hunting area - that portion of a game management unit where a season and a bag limit for a species are set.

inboard motor - any motor located within the confines of the boat.

meat-on-bone - meat remains naturally attached to the bone. Requirements vary by area or type of hunt. Check specific hunt requirements.

Continued...

Definitions (continued)

moose antler - see pages 30-31.

motorized vehicle - a motor-driven land, water, or air conveyance.

motorized land vehicle - any motorized vehicle operated on land; includes hovercraft and airboats.

muzzleloader - see page 20.

naturally shed antler - any portion of an antler which has the base (burr) intact and has not been physically removed by cutting, sawing, or breaking from the skull.

nonresident - a person who is not a resident of Alaska.

nonresident alien - a person who is neither a citizen nor a permanent resident of the United States.

peace officer - a police officer of the state or a person authorized by the Commissioner of Fish and Game.

permit hunt - a hunt for which permits are issued on a Drawing, Registration, Targeted, or Tier II hunt basis.

processed for human consumption - prepared for immediate consumption or prepared in such a manner, and in an existing state of preservation, as to be fit for human consumption after a 15-day period.

Registration permit - a hunting permit issued to a person who agrees to the conditions specified for each hunt; permits are issued in the order applications are received, and are issued:

- (A) beginning on a date announced by the department and continuing throughout the season, or until the season is closed by emergency order when a harvest quota is reached:
- (B) beginning on a date announced by the department and continuing until a predetermined number of permits have been issued.

regulatory year - July 1 through June 30 of the following calendar year.

resident -

- a person (including an alien) who is physically present in Alaska with the intent to remain indefinitely and make a home here, has maintained that person's domicile in Alaska for the 12 consecutive months immediately preceding application for a license, and is not claiming residency or obtaining benefits under a claim of residency in another state, territory, or country; or
- a member of the military service or U.S. Coast Guard who has been stationed in Alaska for the 12 consecutive months immediately preceding this application for a license; or

- a dependent of a resident member of the military service or U.S. Coast Guard who has lived in Alaska for the 12 consecutive months immediately preceding this application for a license; or
- a person who does not otherwise qualify as a resident may not qualify by virtue of an interest in an Alaska business.

salvage - to transport the edible meat, heart, liver, kidneys, head, skull or hide, as required by statute or regulation, of a game animal or small game bird to the location where the edible meat, heart, liver, or kidneys will be consumed by humans or processed for human consumption in a manner which saves or prevents the edible meat from waste, and the head, skull or hide will be put to human use.

sealing - the placement of an official marker or seal by an authorized representative of the ADF&G on an animal hide and/or skull, and may include:

- (A) collecting and recording biological information concerning the conditions under which the animal was taken;
- (B) measuring the specimen submitted for sealing:
- (C) retaining specific portions of the animal for biological information such as a pre-molar tooth from a bear.

second-degree of kindred - a father, mother, brother, sister, son, daughter, spouse, grandparent, grandchild, brother-or sister-in-law, son- or daughter-in-law, father- or mother-in-law, stepfather, stepmother, stepsister, stepbrother, stepson, or stepdaughter.

skin, hide, and pelt - are all the same, and mean any untanned external covering of any game animal's body; but does not include a handicraft or other finished product; skin, hide, or pelt of a bear means the entire external covering with claws attached.

small game - all species of grouse, hare (other than Belgian hare), ptarmigan, waterfowl, cranes, and snipe.

snowmachine - a motor vehicle of 850 pounds or less gross vehicle weight, primarily designed to travel over snow, and supported, in part by skis, belts, or tracks; snowmachine and snowmobile are synonymous.

take - taking, pursuing, hunting, fishing, trapping, or in any manner disturbing, capturing, or killing or attempting to take, pursue, hunt, fish, trap, or in any manner capture or kill fish or game.

Targeted permit - a permit issued on short notice and a lottery basis to an applicant who has previously registered and is willing to participate in a hunt under short notice.

Tier I - when the board has identified a game population that is customarily and traditionally used for subsistence and where it is anticipated that a reasonable opportunity can be provided to all residents who desire to engage in that subsistence use.

Tier II - when the board has identified a game population that is customarily and traditionally used for subsistence and where, even after nonsubsistence uses are eliminated, it is anticipated that a reasonable opportunity to engage in the subsistence use cannot be provided to all eligible residents.

tine or point - see page 31.

transport - ship, carry, import, export, or receive or deliver for shipment, carriage, or export.

trophy - a mount of a big game animal, including the skin of the head (cape) or the entire skin, in a lifelike representation of the animal; trophy also includes a "European mount" in which the horns or antlers and the skull or a portion of the skull is mounted for display.

unclassified game - any species of game not otherwise classified as big game, deleterious exotic wildlife, fur animal, furbearer, or small game.

unit - one of the 26 geographical areas listed under Game Management Units in the codified hunting and trapping regulations and the game unit maps of Alaska.

wireless communication - electronic communication of any form that is transmitted through the air without requiring any cable or wires between two or more devices.

year - calendar year unless another year is specified.

youth hunt - a hunt limited to a child aged 10–17 and an accompanying adult that is a licensed resident hunter 21 years of age or older. If the child is a nonresident, the accompanying adult must be a resident parent, stepparent, or legal guardian of the child. For big game, the bag limit counts against both the youth and the accompanying adult, see page 16 for exceptions for deer.

Note: Some of these definitions appear elsewhere in this book, where they are most needed for reference. The form shown in other parts of the book may be slightly different to help the reader better understand the intent of the language.

Common violations

Below are some common violations hunters should be aware of:

- Leaving the kill site for any reason without first validating your harvest ticket or permit (see Harvest tickets, page 14 and *Permits*, page 15).
- Failing to salvage all meat of big game animals (except wolves and wolverines) and small game birds for human consumption. Some restrictions apply to bears taken at certain times of the year in specific areas. If you don't want all of the meat, contact someone in the nearest community and offer them the meat. You may legally transfer the meat to another person (see Salvage, page 22, Transfer of Possession, page 21, and Definitions: edible meat, page 34).
- Failing to leave evidence of sex naturally attached to the meat when the hunt is restricted to one sex. Antlers are not proof of sex, except for deer when the antlers are naturally attached to an entire carcass. Horns are proof of sex for Dall sheep; both horns must be salvaged. In most units, the evidence of sex must remain naturally attached to the hide of bears (see Evidence of Sex, page 22).
- Transporting antlers or horns to the departure point from the field (landing strip, trail head, road, river, etc.) before bringing out the meat. Antlers or horns may be transported simultaneously with the last load of meat (see Transporting requirements, page 21).
- Leaving any part of a harvested animal on a public road or right-of-way is littering and is illegal. Leave guts, hides, etc., in the field and out of sight of roads and trails.

Illegal take of game

Every hunter is responsible for taking legal game. Sometimes, mistakes happen and the animal harvested is not legal. When this happens, the hunter is subject to criminal penalties. What is the best thing a hunter can do if this happens?

Under hunting and trapping regulations in Alaska, there is no law that requires a person to self-report their unlawful take of game. Ethical hunters will obligate themselves to take ownership of the mistake and self-report to authorities, but they may not know the best steps to proceed.

Each year, self-reporting of violations accounts for some wildlife cases where animals have been taken unlawfully. By reporting yourself to Alaska Wildlife Troopers you maintain high ethical standards and will be treated differently than if your actions were discovered through investigations by authorities.

Follow these steps if you have taken game illegally:

- 1. Immediately validate your harvest ticket or permit for the appropriate species.
- 2. As soon as possible after taking illegal game, contact your local Alaska Wildlife Troopers office (see page 2 for a list of office locations and phone numbers). Advise them of your situation and your location.
- 3. After harvesting an animal, you must comply with salvage requirements for that species. The Alaska Wildlife Troopers will tell you where to take the animal.
- 4. Keep the meat in the best condition possible. This may mean you will need to come out of the field to prevent spoilage.

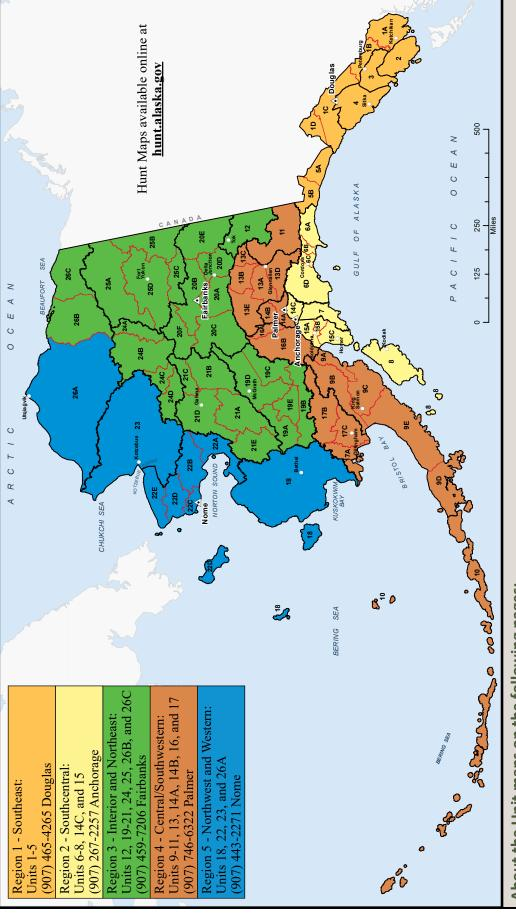
After self-reporting your violation, you can expect an Alaska Wildlife Trooper will speak to you about your hunt and taking of game. Any salvaged meat, hide, antlers, or horns will be seized. According to Alaska law, animals taken unlawfully are the property of the state. The meat is usually donated to a charitable organization but may be retained as evidence. Hides, horns, or antlers will be retained by Alaska Wildlife Troopers until instructed by the court. You will likely receive a citation for taking the animal illegally; however you will receive a substantially lower fine and other potential leniency compared to not self-reporting. In most situations, Alaska Wildlife Troopers will recommend that fines be consistent with self-reporting in other areas of the state and that the illegal take be resolved as a "violation" instead of a "criminal" offence.

Hunters who do not self-report their error risk being discovered by Alaska Wildlife Troopers in the future. Carefully consider your actions after you take an animal unlawfully in Alaska. Your next decision can determine the consequences of your actions.

Maximum Weights of Some Alaska Species Estimated maximum weights of animals that hunters might handle and transport.				
species	live weight (lbs.)	carcass weight (lbs.) ^a	boned-out carcass weight (lbs.) ^b	
bison	2000	1200	684	
black bear	350	210	120	
brown bear	1250	750	428	
caribou	500	300	171	
Dall sheep	230	138	79	
elk	1350	810	462	
moose	1650	990	564	
mountain goat	280	168	96	
muskox	800	480	274	
Sitka black-tailed deer	200	120	68	
^a Weight following remov	val of viscera, head,	hide, and lower legs	Σ.	

^bWeight of carcass meat after all bones are removed.

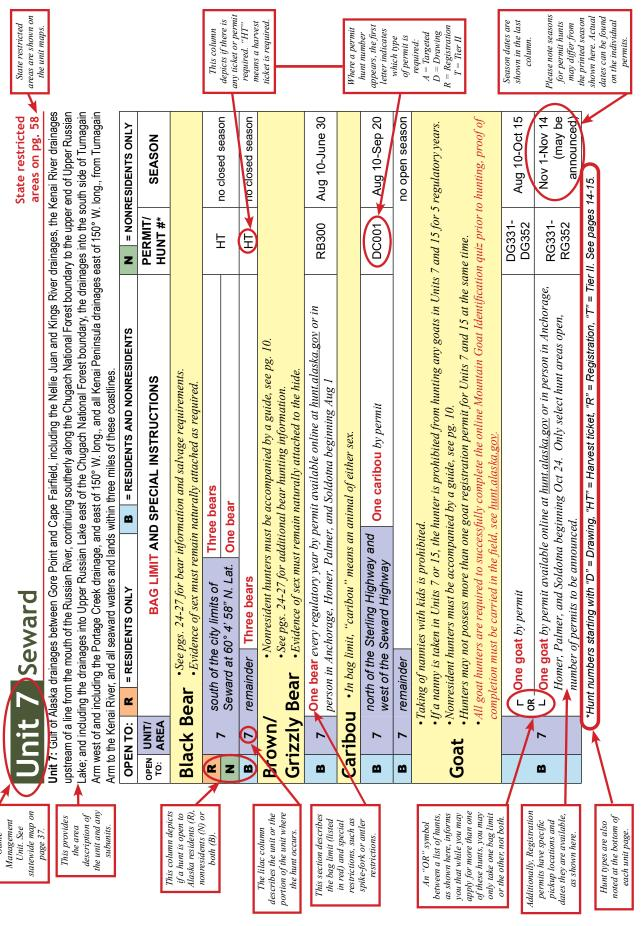
Game Management Units

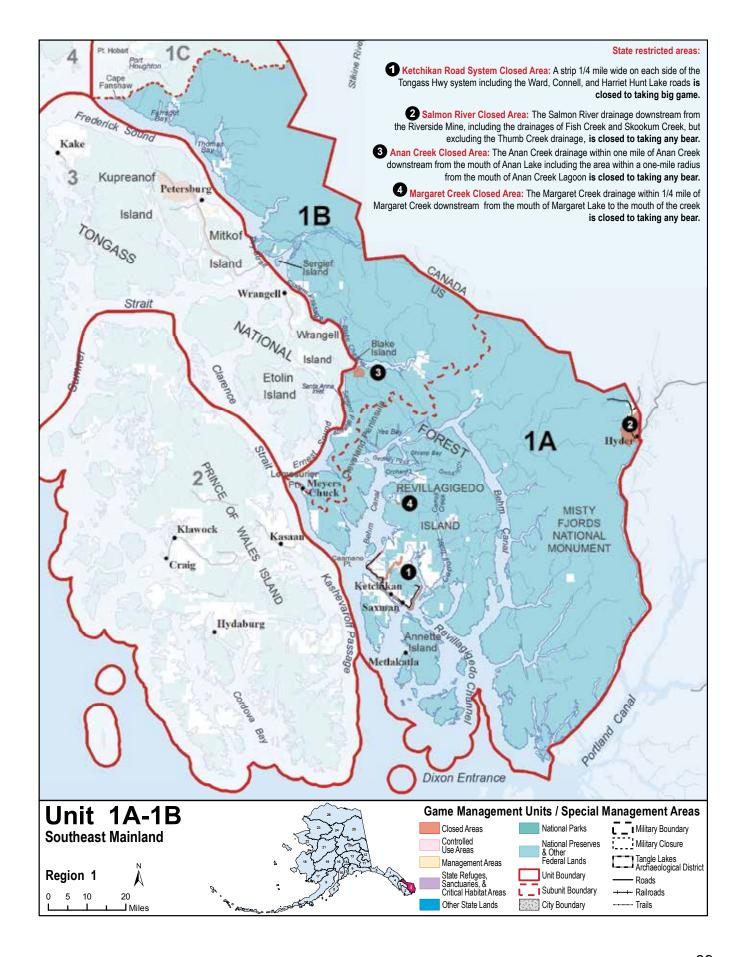


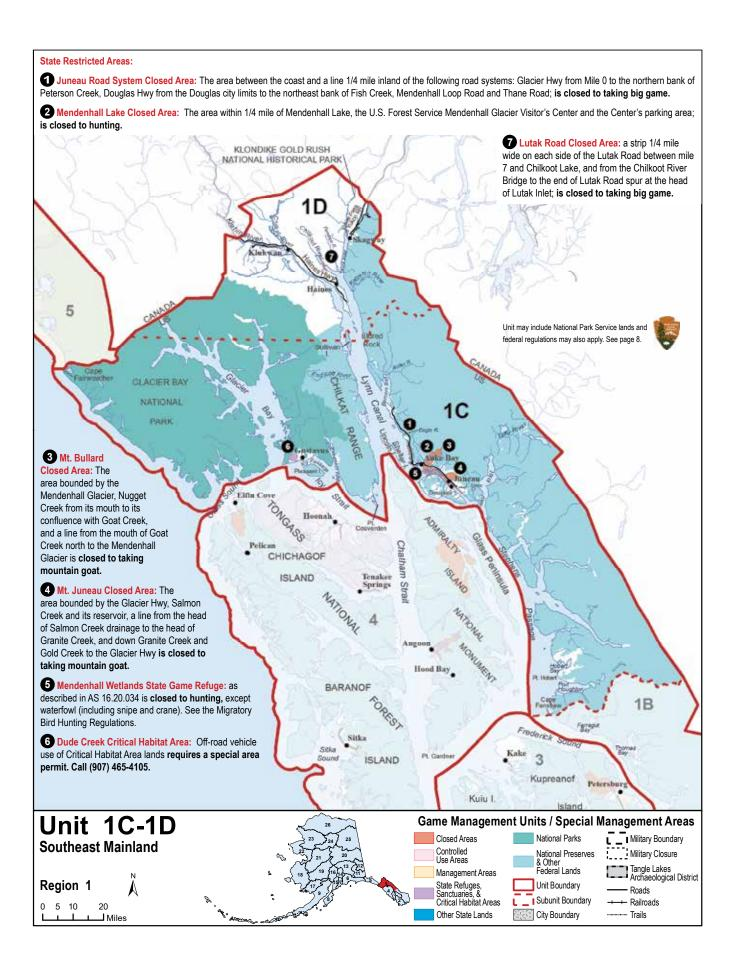
About the Unit maps on the following pages

determine the area in which a regulation applies. These maps are not intended to reflect exact unit or restricted area boundaries. For exact boundaries, please refer to the written description at the beginning of each unit, and consult a large-scale topographical map of the area. Not all roads, streams, and geographical features are illustrated This Game Management Units map of Alaska and the individual unit maps found throughout the following section on seasons and bag limits are included to help you because of the small scale. Hunters are advised that additional restrictions may be imposed by the land owner. See page 2 for phone numbers of ADF&G offices in the communities noted on these maps.

HOW TO READ THE UNIT PAGES CORRECTLY







Unit 1 Southeast Mainland

Unit 1: All mainland drainages from Dixon Entrance to Cape Fairweather, those islands east of the center line of Clarence Strait from Dixon Entrance to Caamano Point, all islands in Stephens Passage and Lynn Canal north of Taku Inlet, Pleasant Island, and all seaward waters and lands within three miles of these coastlines;

Unit 1A: all drainages in Unit 1 south of the latitude of Lemesurier Point including all drainages into Behm Canal and excluding all drainages of Ernest Sound; Unit 1B: all drainages in Unit 1 between the latitude of Lemesurier Point and the latitude of Cape Fanshaw, including all drainages of Ernest Sound and Farragut Bay, and including the islands east of the center lines of Frederick Sound, Dry Strait (between Sergief and Kadin islands), Eastern Passage, Blake Channel (excluding Blake Island), Ernest Sound and Seward Passage;

Unit 1C: that portion of Unit 1 draining into Stephens Passage and Lynn Canal north of Cape Fanshaw and south of the latitude of Eldred Rock, including Berners Bay, and Sullivan Island, and that portion north of Icy Strait and south of the latitude of Eldred Rock, including Pleasant Island, and excluding drainages into Farragut Bay;

Unit 1D: that portion of Unit 1 north of the latitude of Eldred Rock, and excluding Sullivan Island and the drainages of Berners Bay.

		ortion of C	of Unit 1 north of the latitude of Eldred Rock, and excluding Sullivan Island and the drainages of Berners Bay.							
OPE	EN TO:	R =	RESI	DENTS ONL	Y B = RESIDENTS AND NO	NRESIDENTS	N = NOI	NRESIDENTS ONLY		
OPEN TO:	UNIT/ AREA				LIMIT AND SPECIAL INSTRUCTIO		PERMIT/ HUNT #*	SEASON		
Bla	ack B	ear :	• See _I • Evid	ogs. 24-27 fo lence of sex r	bear may not be taken in Units 1C and 11 or bear information and salvage requirem nust remain naturally attached as require lack bear, it counts toward your bag limi	nents. ed.				
R			Two	bears but	ier bear					
N	1C	south of	One	e bear	guide, or accompanied adred, see pg. 10	HT	Sept 1-June 30			
N		Taku	One pern	bear by	Nonresident hunters NOT using a regi accompanied by resident second-degree		DL018			
R	1A 1B			Two bears	s but not more than one may be a blue or	glacier bear	HT	Sept 1-June 30		
N	1C 1D	remain	nder	One bear				Copt 1 dans oo		
	own/ izzly	Bear	• S	See pgs. 24-2 Evidence of s	hunters must be accompanied by a guide, 7 for additional bear hunting information ex must remain naturally attached to the a brown bear, it counts toward your bag	ı. hide.	vear.			
	1A			<u>alaska.gov</u>	every four regulatory years by permit ave or in person in Douglas, Haines, Ketchik ning Aug 15		RB062	Sept 15-Dec 31		
В	1B 1C	remain	nder	<u>alaska.gov</u>	every four regulatory years by permit avo or in person in Douglas, Haines, Ketchik ning Feb 27		RB072	Mar 15-May 31		
В	1C	Berner Bay	rs		every regulatory year by permit available erson in Douglas, Haines, Ketchikan, Pet lug 15		RB063	Sept 15-Dec 31		
		drainag	ges		every regulatory year by permit available erson in Douglas, Haines, Ketchikan, Pet Feb 27		RB073	Mar 15-May 31		
В	1D	at <u>hunt.</u>	.alask	<u>a.gov</u> or in p	gulatory years by permit available online person in Douglas, Haines, Ketchikan, ginning Aug 15	RB050	Sept 15-Dec 31			
В	IU	at <u>hunt.</u>	.alask	<u>a.gov</u> or in p	gulatory years by permit available online person in Douglas, Haines, Ketchikan, ginning Feb 27	video "Take a Closer Look" before obtaining a permit	RB051	Mar 15-May 31		

^{*}Hunt numbers starting with "D" = Drawing, "HT" = Harvest ticket, "R" = Registration, "T" = Tier II. See pages 14-15.

OPE	N TO:	R = RESID	ENTS ONLY	(<u> </u>	в =	RESIDENTS AND NONRESIDENTS		N = NON	RESIDENTS ONLY		
OPEN TO:	UNIT/ AREA		BAG	LIMIT AND	SPE	CIAL INSTRUCTIONS		PERMIT/ HUNT #*	SEASON		
De	er ·	n all hunts lim attached to the	must be vali ited to one s entire carca	idated in seque ex, evidence o ass, with or wit	ential f sex thout	order, and unused tickets must be commust remain naturally attached to the	e meat or		remain naturally		
В	1A	Cleveland P	eninsula so	outh of the div Santa Anna I	vide	Two bucks			Aug 1-Nov 30		
В	1A	remainder	Four buck						Aug 1-Dec 31		
В	1B	Two bucks							Aug 1-Dec 31		
В	1C	Douglas	our deer to	otal only one o	of wh	ich may he a doe	ıcks	HT	Aug 1-Sept 14		
		Island				Ar	ny deer		Sept 15-Dec 31		
В	1C	Lincoln, She and Sullivan		our deer tot	al		ıcks		Aug 1-Sept 14		
В	1C	remainder	Two buck	re		Ar	ny deer		Sept 15-Dec 31 Aug 1-Dec 31		
В	1D	Terrialrider	TWO DUCK	.5					no open season		
Go	at • 1	Nonresident hu All goat hunter: completion mus	nters must b s are require st be carried	oe accompanie ed to successfi l in the field, se	d by d ully co re <u>hu</u> r	ng of males is encouraged. a guide, see pg. 10. omplete the online Mountain Goat Ia nt.alaska.gov. 1D are prohibited from taking a goal					
В	1A	at the north I Lake to the i along the va George Inlet south to Mod	banks of Ri inlet of Nah lley to the e t, then sout untain Poin to Island thi	oosevelt Lague River into I east shoreline h along the e t, and continu rough Tongas	oon, Heck e of t east o	Nounded on the north beginning Naha River and Heckman man Lake; then southeast the Salt Lagoon at the head of coastline of George Inlet then along the southern shoreline of arrows around Clover Passage	One goat by permit	DG005 DG006	Aug 15-Dec 31		
В	1A 1B			outh of the div Santa Anna I		One billy by permit		DG008	Aug 1-Dec 31		
В	1B	north of Brad and the north Bradfield Riv	h fork of the	5115 315	in Do	permit available online at <u>hunt.alasko</u> puglas, Haines, Ketchikan, Petersbur 1 July 15		RG004	Aug 1-Dec 31		
R	1A	remainder				ole online at <u>hunt.alaska.gov</u> or in pe Petersburg, and Sitka beginning July		RG002	Aug 1-Dec 31		
N	1B	remainder	_			e online at <u>hunt.alaska.gov</u> or in pers Petersburg, and Sitka beginning July		RG001	Aug 1-Dec 31		
В	1C	draining into Stephens Pa River and Ea	assage bet	ween Antler	alas	<mark>e goat</mark> by permit available online at <u>ska.gov</u> or in person in Douglas, Hai ersburg beginning July 15		RG012	Oct 1-Nov 30		
В	1C	Creek, excepto its headwathen north as southwest si	draining into Stephens Passage between Eagle Glacier/River and the mouth of Little Sheep Creek, except that portion of Unit 1C bounded by Montana Creek Trail, McGinnis Creek to its headwaters, then due north to the edge of the south side of the Mendenhall Glacier, then north and west along the edge of the Mendenhall and Herbert Glaciers, then along the southwest side of Herbert Glacier/River back to the Montana Creek Trail, and also excluding that portion above 2000 feet and south of the west ridge of West Peak								
В	1C	north to the the edge of t	at portion bounded by Montana Creek Trail, McGinnis Creek to its headwaters, then due orth to the edge of the south side of the Mendenhall Glacier, then north and west along no open seas lacier/River back to the Montana Creek Trail								

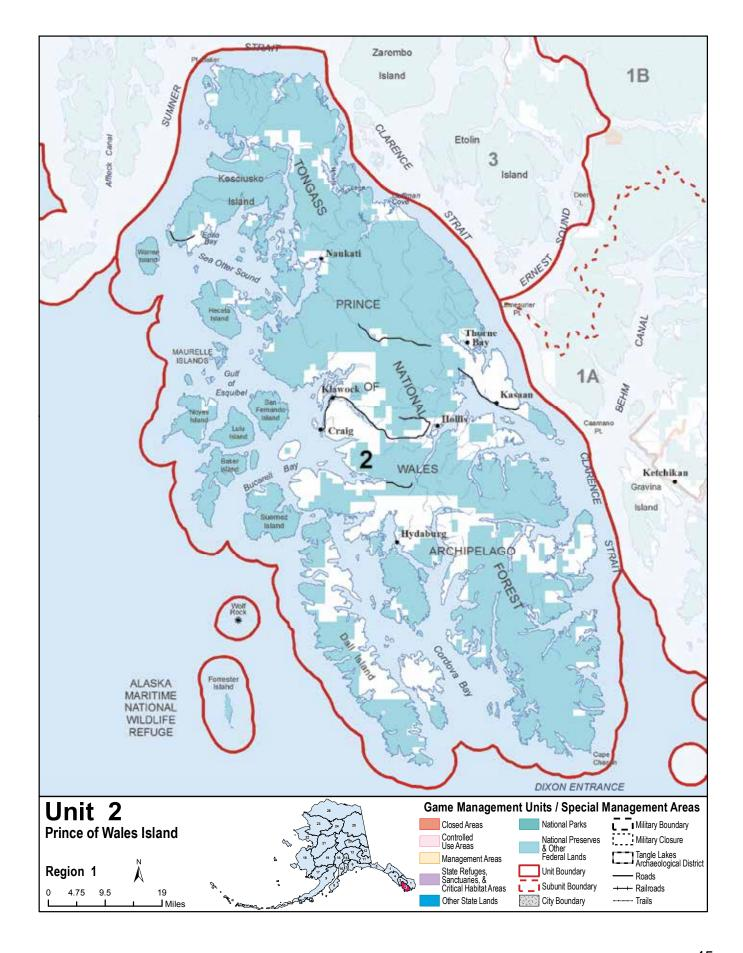
^{*}Hunt numbers starting with "D" = Drawing, "HT" = Harvest ticket, "R" = Registration, "T" = Tier II. See pages 14-15.

OPE	N TO:	R	R = RESIDENTS ONLY B = RESIDENTS AND NONRESIDENTS						NRESIDENTS ONLY
OPEN TO:	UNIT/ AREA			BAG LIMI	AND SP	ECIAL INSTRUCTION	S	PERMIT HUNT #	GEAGAN
Go	at co	ntinue	d						
В	1C	Shee ridge boun Stepl Little on th from 1,000 of Sa the h east	ep Creek of Wes dary, Ga hens Pa Sheep e south Observa O-foot co almon Ci ead of the	s, above 2,000 fet Peak, with the astineau Channe ssage, and Taku creek and Taku side of Blackerbation Peak west antour, east alon reek Reservoir, ihe reservoir end e	eet and sou contour and a south of u Inlet betw Glacier, in by Ridge en along the g that cont north of the wing that east to Old	Individual desired that it is a second of the country of the count	One goat by bow and arrow only by permit available online at hunt.alaska. gov or in person in Douglas, Haines, and Petersburg beginning July 15	RG014	Aug 1-Nov 30
R	1C			the Chilkat Rang south bank of the		goat by permit availabl <u>ka.gov</u> or in person in Do		RG015	Aug 1-Nov 30
N	. •		cott Rive			rsburg beginning July 15		110010	Sept 1-Nov 30
В	1C	rema				le online at <u>hunt.alaska.g</u> burg beginning July 15	g <u>ov</u> or in person in	RG013	Aug 1-Nov 30
R	1D	between Inlet/	oortion een Taiy River	alaska.gov or		rrow only by permit avai s, Haines, and Petersburg		RG024	Sept 15-Nov 30
N	טו		the White & Yuko pad	n One billy by		rrow only by permit avai s, Haines, and Petersburg		110024	Copt 10-1404 00
R	1D	sadd Chilk Bord Ferel	le of Tul at River er and s bee Rive	oorth of the north kgahgo Mt. east , south of the U. outh and west o er and Glacier to	of the S./Canada f the Lutak Inle	One hilly by permit	person in Douglas, urg beginning July 15	RG023	Sept 15-Nov 15
N		Rang	ge north	nt portion of the of the mouth of one Assignation P	Goat	hunt.alaska.gov or in			
R	1D	Ferel	bee Rive Taiya Ri	etween the er and Glacier ver and Inlet,		t by permit available onli person in Douglas, Haine July 15		RG024	Sept 15-Nov 30
N	טו	Pass		the White n Railroad and River		by permit available onli person in Douglas, Haine July 15		NG024	Зері 13-1407 30
R	1D	exter	t portion of Takshanuk Range ending from the northwest saddle Tukgahgo Mountain to the city of ines One goat every four regulatory years by permit available in person in Haines and Skagway beginning July 15. Youth hunt of						Sept 15-Nov 15
R			One goat by permit available online at <u>hunt.alaska.gov</u> or in person in Douglas, Haines, and Petersburg beginning July 15						
N	1D	rema	inder		mit availab	ov or in person in	RG026	Aug 1-Dec 31	

^{*}Hunt numbers starting with "D" = Drawing, "HT" = Harvest ticket, "R" = Registration, "T" = Tier II. See pages 14-15.

OPE	N TO:	R = RES	IDENTS O	NLY	В	= RESIDENTS AND NONRESIDENTS	N	= NON	RESIDENTS ONLY
OPEN TO:	UNIT/ AREA		В	AG LIMIT A	ND SF	PECIAL INSTRUCTIONS		RMIT/ NT #*	SEASON
Мо	ose	altered and • Spike-fork, • In bag limi • In all hunt. • Nonresiden	tler is not c , 50-inch a it, "moose s limited to nt moose h	considered a s ntlers, and br " means an ar o one sex, evid unters are red	spike-fo ow tind nimal o dence o quired	f Point Hobart, including all Port Houghton drai ork antler. es are defined on pgs. 30-31. of either sex; "bull" means a male moose. of sex must remain naturally attached to the meat to successfully complete a Nonresident Moose H ed in the field, see pg. 31.	f.		
В	1A			vailable onlin burg beginnir		<u>ınt.alaska.gov</u> or in person in Douglas, 15	RM	1022	Sept 15-Oct 15
В	1B	tines on at l available or	east one si iline at <u>hur</u>	de, or antlers	with 2 or in p	ch antlers or antlers with 3 or more brow O or more brow tines on both sides by permit verson in Craig, Douglas, Kake, Ketchikan,	RM	1038	Sept 15-Oct 15
В	1C	Berners Ba	ay drainag	ges					no open season
В	1C	south of Po Hobart, inc all Port Ho drainages	luding	with 3 or mo or more brow hunt.alaska.s	re brov v tines <u>zov</u> or	ke-fork antlers or 50-inch antlers or antlers w tines on at least one side, or antlers with 2 on both sides by permit available online at in person in Craig, Douglas, Kake, Ketchikan, kka beginning Aug 15	RM	1038	Sept 15-Oct 15
В	1C	west of Ex Inlet, north Passage (hunt area)	of Icy	with 3 or available	more l online	spike-fork antlers or 50-inch antlers or antlers brow tines on at least one side by permit e at <u>hunt.alaska.gov</u> or in person in Douglas, rsburg, and Sitka beginning Aug 15	RM	1049	Sept 15-Oct 15
В	1C	remainder				le online at <u>hunt.alaska.gov</u> or in person in urg, and Sitka beginning Aug 15	RM	1046	Sept 15-Oct 15
R	1D	One bull w			· 50-inc	ch antlers or antlers with 3 or more brow tines	TM	1059	Sept 15-Oct 7
N									no open season
Wo				tag required. thin 30 days o	of kill.				
В	1A 1B	south of Br			Aug 1-May 31				
В	1B 1C 1D	remainder	Five wo	lves					Aug 1-Apr 30
Wo	lver	ine •Hia	les must be	sealed within	n 30 da	tys of kill.			
В	1	One wolve	erine						Sept 1-Feb 15

^{*}Hunt numbers starting with "D" = Drawing, "HT" = Harvest ticket, "R" = Registration, "T" = Tier II. See pages 14-15.



Unit 2 Prince of Wales Island

Unit 2: Prince of Wales Island and all islands west of the center lines of Clarence Strait and Kashevarof Passage, south and east of the center lines of Sumner Strait, and east of the longitude of the westernmost point on Warren Island, and all seaward waters and lands within three miles of these coastlines.

OPE	N TO:	R	= RESIDENTS ON	LY	В	= RESIDENTS AND NONRESIDENTS		N	= NONI	RESIDENTS ONLY				
OPEN TO:	UNIT/ AREA		ВА	G LIMIT AN	D SF	PECIAL INSTRUCTIONS		PERMIT/ HUNT #*		SEASON				
Bla	• See pgs. 24-27 for bear information and salvage requirements. • Evidence of sex must remain naturally attached as required. • If you wound a black bear, it counts toward your bag limit for the regulatory year.													
R														
	One bear Nonresident hunters using a registered guide, or accompanied by resident second-degree of kindred, see pg. 10 Nonresident hunters using a registered guide, or accompanied by resident second-degree of kindred, see pg. 10													
N		One	book hu maunit	Nonresider	it hui	nters NOT using a registered guide, and No	T	DL	.027	Sept 1-Dec 31				
		One	bear by permit	accompani	ed by	resident second-degree of kindred, see pg.	10	DL	028	Jan 1-June 30				
De	er ·	Same Harve In all		ing of deer al validated in so e sex, eviden	lowed equence of :	l, see pg. 19. ntial order, and unused tickets must be carri sex must remain naturally attached to the m				remain naturally				
В	2 🗘	Fou	r bucks					ŀ	НT	Aug 1-Dec 31				
Wo	olf <i>K</i>	<i>Setchil</i>				lly numbered or marked by the hunter, the h days of take to report the date and location								
В	2	Five	wolves							Sept 1-Mar 31				
Wo	lver	ine	• Hides must be	sealed within	30 da	ays of kill.								
В	2	One	wolverine							Sept 1-Feb 15				
		*Un+	numbers starting w	ith "D" - Drou	ina "	HT" = Harvest ticket "P" = Registration "T" =	Tion	11 50	0 00000	11 15				

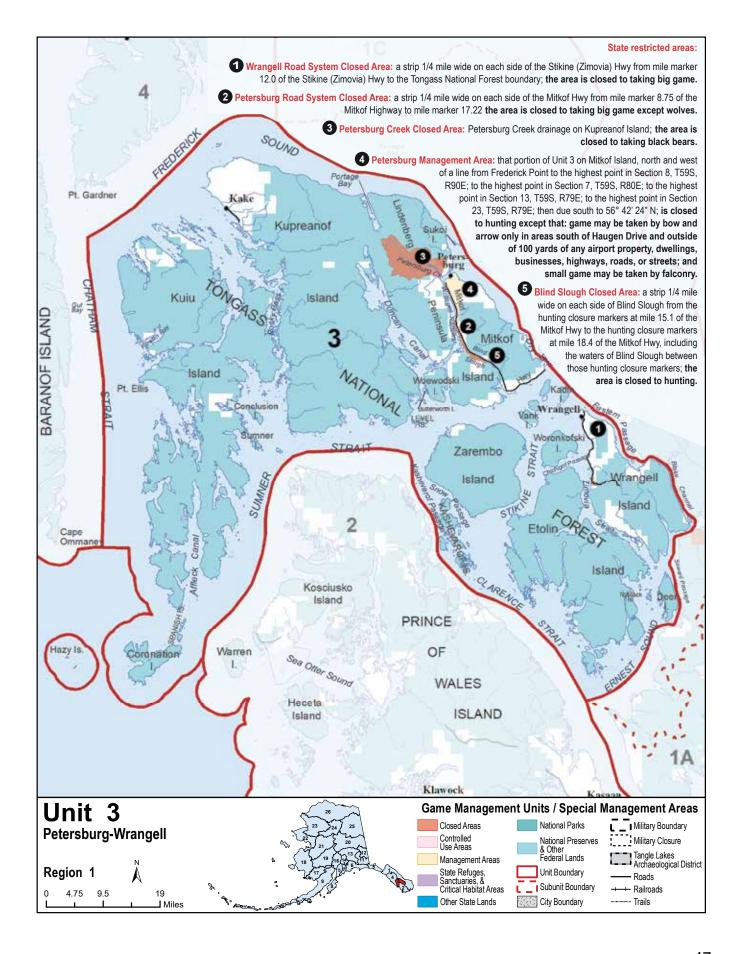
*Hunt numbers starting with "D" = Drawing, "HT" = Harvest ticket, "R" = Registration, "T" = Tier II. See pages 14-15.



Owen Hayes harvested his first black bear, Prince William Sound



Warren Hayes harvested his first black bear, Prince William Sound



Unit 3 Petersburg-Wrangell

Unit 3: All islands west of Unit 1B, north of Unit 2, south of the center line of Frederick Sound, and east of the center line of Chatham Strait, including Coronation, Kuiu, Kupreanof, Mitkof, Zarembo, Kashevarof, Woronkofski, Etolin, Wrangell, and Deer islands and all seaward waters and lands within three miles of these coastlines.

OPE	N TO:	R = RES	SIDENTS ONL'	1	B = RESIDENTS AND NO	ONRESIDENTS	N = NONI	RESIDENTS ONLY
OPEN TO:	UNIT/ AREA		BAG	LIMIT AND	D SPECIAL INSTRUCTION	ONS	PERMIT/ HUNT #*	SEASON
Bla	ck B	ear •Ev	ridence of sex	must remain	rmation and salvage require naturally attached as requi t counts toward your bag lin	ired.		
R			Two bear	s but not mo	re than one may be a blue o	or glacier bear		
	3	Kuiu and Kupreanot	One bear		resident hunters using a re ied by resident second-degr	0 .	HT	Sept 1-June 30
N	,	islands	One bear by permit		gistered guide, and NOT see of kindred, see pg. 10	DL029 DL030	Oopt 1-dulle 00	
R	3	remainder	Two bear	s but not mo	re than one may be a blue o	or glacier bear	HT	Sept 1-June 30
N	,	Terrialrider	One bear					Ocpt 1-June Ju
	own/ zzly		Evidence of s	ex must rem	onal bear hunting information ain naturally attached to the ar, it counts toward your ba	e hide.	vear.	
R					rs by permit available online ersburg, and Sitka beginning		RB065	Sept 15-Dec 31
,	3				rs by permit available online ersburg, and Sitka beginning		RB075	Mar 15-May 31
N								no open season
De	er :	Harvest ticke In all hunts l	ets must be val imited to one	idated in seq sex, evidence	owed, see pg. 19. quential order, and unused t e of sex must remain natural without viscera.			remain naturally
В	3	Petersburg	g Manageme	nt Area T	wo bucks by bow and arr	row only	HT	Aug 1-Dec 15
R	3		of Mitkof, W		One buck		HT	Oct 1-Nov 7
N		and Butter	worth island	S	One buck			Oct 15-Oct 31
R	3				n the Lindenberg	One buck	HT	Oct 1-Nov 7
N			1		r-Duncan Canal Portage			no open season
В	3	remainder	Two buck	S		HT	Aug 1-Nov 30	

^{*}Hunt numbers starting with "D" = Drawing, "HT" = Harvest ticket, "R" = Registration, "T" = Tier II. See pages 14-15.

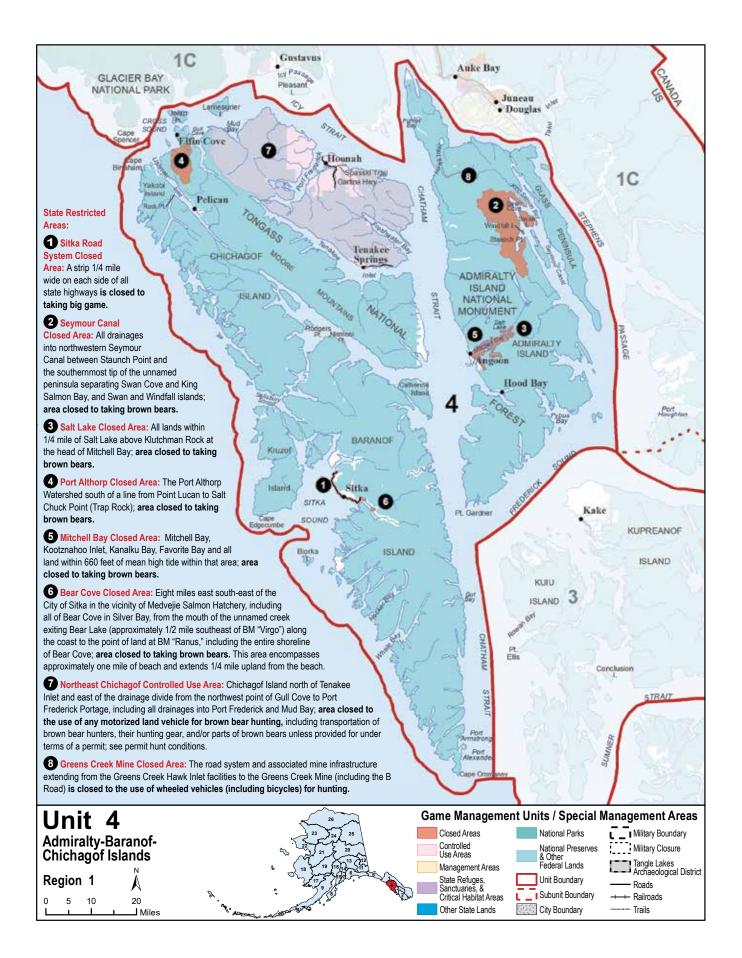
OPE	OPEN TO: R = RESIDENTS ONLY B = RESIDENTS AND NONRESIDENTS					N	= NONI	RESIDENTS ONLY			
OPEN TO:	UNIT/ AREA				BAG LIMIT AN	D SF	PECIAL INSTRU	CTIONS	l	RMIT/ NT #*	SEASON
Elk	•In al	l hunt	s limited	to one	e sex, evidence of	sex n	nust remain natura	lly attached to the meat.			
		the ii	ntersecti	on of	bounded by a li Stikine Strait a	nd Cl	arence Strait,	One bull by bow and arrow only by permit	DE	E318	Sept 1-Sept 30
					t following the m intersection with			One bull by permit	DE	321	Oct 1-Oct 15
В	then northeast following the midline of Ernest Sound, excluding Niblack Islands, to its intersection with									E323	Oct 16-Oct 31
Ь	3	Zimovia Strait, then northwest following the western shoreline of Zimovia Strait to its intersection with Chichagof Passage, then west along the midline of Chichagof Passage to its intersection with Stikine Strait, then southwest along the midline of Stikine Strait back to the point of beginning Cone bull by permit available online at hunt. alaska.gov or in person in Craig, Douglas, Ketchikan, Petersburg, and Sitka beginning Oct 31									Nov 15-Nov 30
В	3	Zare	mbo Isla	and	One bull by per	rmit			DE	324	Oct 1-Oct 31
В	3	rema	ainder								no open season
Мо	ose	• Spik • In b • In a • Non	xe-fork, 5 ag limit, ll hunts l cresident	0-inch "moo imited moose	h antlers, and bro use" means an and I to one sex, evide e hunters are requ	w tine mal o nce o uired	es are defined on p of either sex; "bull of sex must remain	" means a male moose. naturally attached to the meat nplete a Nonresident Moose H		Orienta	tion course prior
В	3	tines avail	on at lea. able onlii	st one ne at <u>i</u>	side, or antlers v	vith 2 r in p	or more brow tine	rs with 3 or more brow es on both sides by permit ouglas, Kake, Ketchikan,	RN	1038	Sept 15-Oct 15
Wo					ng-tag required. I within 30 days o	f kill.					
В	3	Five	wolves								Aug 1-May 31
Wo	lver	ine	• Hides	must	be sealed within	30 da	ys of kill.				
В											Sept 1-Feb 15

*Hunt numbers starting with "D" = Drawing, "HT" = Harvest ticket, "R" = Registration, "T" = Tier II. See pages 14-15.



Dane Sieminski with a Sitka black-tailed deer





Unit 4 Admiralty-Baranof-Chichagof Islands

Unit 4: All islands south and west of Unit 1C and north of Unit 3, including Admiralty, Baranof, Chichagof, Yakobi, Inian, and Lemesurier Islands, and all seaward waters and lands within three miles of these coastlines.

OPE	N TO:	R	= RES	IDENTS ONLY	В	= RESIDENTS A	ND NONRE	SIDENTS	N = NON	RESIDENTS ONLY
OPEN TO:	UNIT/ AREA			BAG L	IMIT AND S	PECIAL INSTRU	ICTIONS		PERMIT/ HUNT #*	SEASON
	own/ zzly	Bea	ar .	Nonresidents u resident relativ See pgs. 24-27 Evidence of sex If you wound a	sing an Alaska ee must obtain for additional c must remain brown bear, id	a Drawing permit. bear hunting infor naturally attached t counts toward yo	ust obtain a rmation. to the hide ur bag limi	Registration permi	year.	
R		Chic and follow the is Poin 136° Rode	hagof I west of ws the sland fi t (58° '21' W. gers Po	long.), to oint (57°35'	online at <u>hun.</u> Ketchikan, Pe One bear ev by permit ava alaska.gov or	very four regulator t <u>alaska gov</u> or in p etersburg and Sitka very four regulator tilable online at <u>hu</u> in person in Doug hikan, Petersburg g 15	person in D a beginning y years int. glas,	ouglas, Haines,	RB077	Sept 15-Dec 31
		long.) inclu other a	°33' W. ding Yakobi adjacent ranof Island	One bear ev regulatory ye			sident guided by celative, see pg. 10	DB077	
R	4	souti line t cres	h and w that foli t of the	west of a lows the island from pint (57°34'	One bear every four regulatory years by permit available online at hunt.alaska.gov or in person in Douglas, Haines, Ketchikan, Petersburg and Sitka beginning Feb 27					
N		N. la long, of Gi lat.,1	t.,135°), to the ut Bay '34°38	25' W. e entrance (56°44' N. ' W. long), ne drainages					RB088	Mar 15-May 31
		inclu		y, and ruzof and ent islands	One bear ev regulatory ye			sident guided by celative, see pg. 10	DB088	
R					in person in L	atory years by peri Douglas, Haines, K				
N				available onli Douglas, Hai beginning Au	ne at <u>hunt.alas</u> nes, Ketchikan g 15	atory years by pern <u>ska.gov</u> or in perso , Petersburg and S	on in Sitka	Nonresident guided by Alaska-licensed guide, see pg. 10	RB077	Sept 15-Dec 31
	4	rems	ainder	One bear ev permit	ery four regulo	atory years by		sident guided by relative, see pg. 10	DB077	
R	7	Tellio	muci	<u>alaska.gov</u> or Sitka beginnir	in person in L 1g Feb 27	atory years by pern Douglas, Haines, K	etchikan, P			
N		One bear e available on Douglas, Ha beginning Fe			very four regulatory years by permit line at <u>hunt.alaska.gov</u> or in person in ines, Ketchikan, Petersburg and Sitka Nonresident guided by Alaska-licensed				RB089	Mar 15-May 20
				One bear ev permit	vevery four regulatory years by Nonresident guided by resident relative, see pg. 10				DB089	

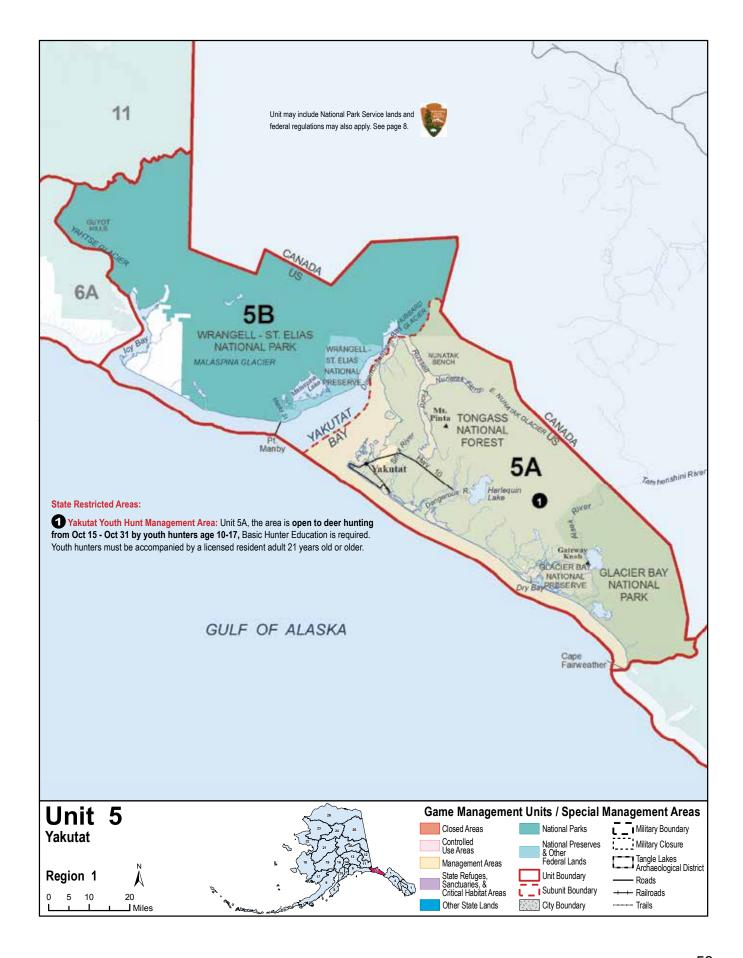
^{*}Hunt numbers starting with "D" = Drawing, "HT" = Harvest ticket, "R" = Registration, "T" = Tier II. See pages 14-15.

OPE	N TO:	R = F	RESIDENTS ONLY	,	В	= RESIDENTS AND NONE	RESIDENTS	N	= NON	RESIDENTS ONLY			
OPEN TO:	UNIT/ AREA		BAG	LIMIT ANI	D SF	PECIAL INSTRUCTIONS	S		RMIT/ NT #*	SEASON			
De	 Federal restrictions may apply, see pg. 8. Same day airborne hunting of deer allowed, see pg. 19. Harvest tickets must be validated in sequential order, and unused tickets must be carried when you hunt. In all hunts limited to one sex, evidence of sex must remain naturally attached to the meat or antlers must remain naturally attached to the entire carcass, with or without viscera. 												
R			of Island east	Three de	er to	otal	Bucks			Aug 1-Sept 14			
	4 🗘		Frederick and				Any deer		HT	Sept 15-Dec 31			
N		north of Tenakee Inlet Two Bu								Aug 1-Dec 31			
R	Six deer to			otal	tal Bucks		·		Aug 1-Sept 14				
	4 🗘	remaino			Any deer			HT		Sept 15-Dec 31			
N			Two Buck	S						Aug 1-Dec 31			
Go	at	Vonreside All goat hi	nt hunters must b	e accompan ed to succes.	iied l sfull	aking of males is encourag by a guide, see pg. 10. y complete the online Mour <u>hunt.alaska.gov</u> .		on qui	iz prior t	o hunting, proof of			
В	4	Baranof Island	Douglas, Hain	es, Ketchika	ın, P	online at <u>hunt.alaska.gov</u> etersburg and Sitka beginn ency order due to overharva	ing July 15. Some	R	G150	Aug 1-Dec 31			
Wo	olf ·	Hides mus	t be sealed withii	1 30 days of	kill.								
В	4	Five wo	lves							Aug 1-Apr 30			
Wc	lver	ine ·	Hides must be see	aled within .	30 de	ays of kill.							
В	4	One wo	lverine							Sept 1-Feb 15			

*Hunt numbers starting with "D" = Drawing, "HT" = Harvest ticket, "R" = Registration, "T" = Tier II. See pages 14-15.



Merek, Charlie, and Andy Korzeniewski, representing three generations of Alaskan hunters, with Merek's first big game animal.



nit 5 Yakutat

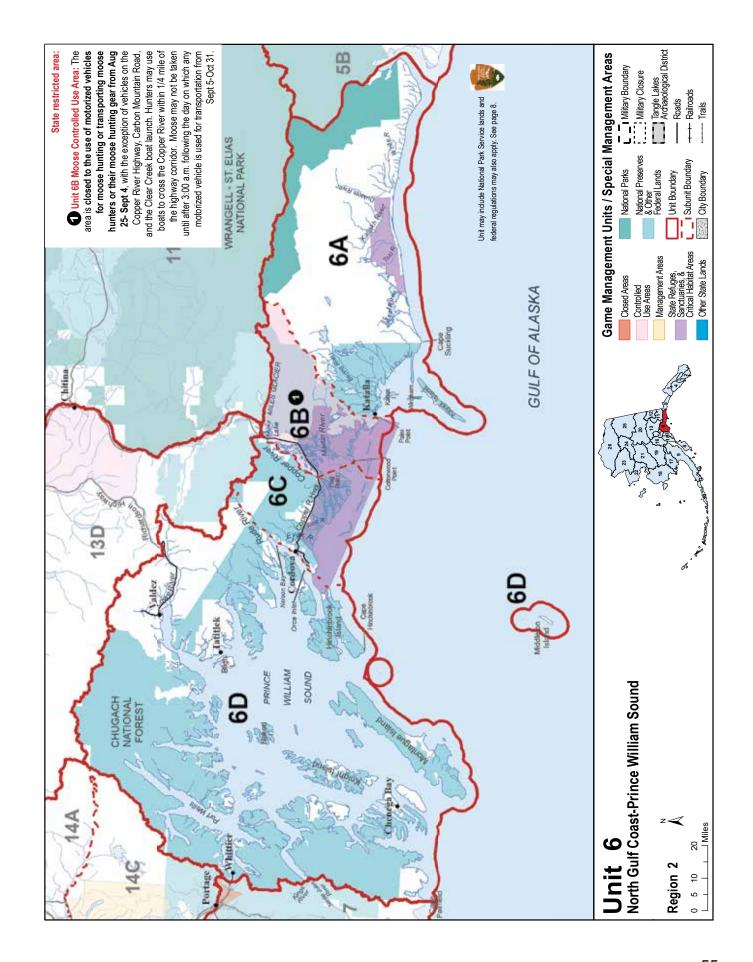
Unit 5: all Gulf of Alaska drainages and islands between Cape Fairweather and the center line of Icy Bay, including Guyot Hills, and all seaward waters and lands within three miles of these coastlines;

Unit 5A: all drainages in Unit 5 east of Yakutat Bay, Disenchantment Bay, and the eastern edge of Hubbard Glacier, and includes the islands of Yakutat and Disenchantment bays;

Unit 5B: the remainder of Unit 5.

	N TO:	R = RESIDENTS ONLY	N = NONE	RESIDENTS ONLY									
OPEN TO:	UNIT/ AREA	BAG LIMIT AN	D SPECIAL	INSTRUCTIONS	PERMIT/ HUNT #*	SEASON							
Bla	ick B	• If you wound a black bear, it	naturally atto t counts towar	ched as required. d your bag limit for the regulatory year.									
R	5	Two bears but not more than one n	ay be a blue o	r glacier bear	HT	Sept 1-June 30							
N		One bear	. 1	. 11 .1 10		·							
	• Nonresident hunters must be accompanied by a guide, see pg. 10. • See pgs. 24-27 for additional bear hunting information. • Evidence of sex must remain naturally attached to the hide. • If you wound a brown bear, it counts toward your bag limit for the regulatory year. One bear every four regulatory years by permit available online at hunt.alaska.gov, or property of the proper												
В	5	One bear every four regulatory yea in person in Douglas and Yakutat beg		vailable online at <u>hunt.alaska.gov</u> , or	RB090	Sept 1-May 31							
De	er 📆		quential order e of sex must r without viscer	and unused tickets must be carried who emain naturally attached to the meat or a.		remain naturally							
В	5A	One buck Youth hunt only			HT	Oct 15-Oct 31							
	JA	One buck			111	Nov 1-Nov 30							
В	5B					no open season							
Go	at :	completion must be carried in the field,	nied by a guide sfully complet see <u>hunt.alas</u>	e, see pg. 10. e the online Mountain Goat Identificatio <u>ka.gov</u> .	on quiz prior to	o hunting, proof of							
В	5	One goat by permit available online Yakutat beginning July 15	e at <u>hunt.alask</u>	<u>a.gov,</u> or in person in Douglas and	RG170	Aug 1-Dec 31							
Мо	ose		imal of either . ence of sex mu uired to succes	st remain naturally attached to the meat esfully complete a Nonresident Moose H		tion course prior							
В	5A			h and east of Russell and Nunatak S./Canada border (Nunatak Bench)		no open season							
		east of Dangerous River and Har	lequin Lake	One bull by permit available online		Oct 1-Nov 15							
В	5A	west of Dangerous River and Har Lake, and southwest of Russell a fiords and the East Nunatak Glac	nd Nunatak	at <u>hunt.alaska.gov</u> or in person in Douglas and Yakutat beginning Aug 15	RM061	Oct 15-Nov 15							
В	5B	One bull by permit available online Yakutat beginning Aug 15	at <u>hunt.alask</u>	a.gov or in person in Douglas and	RM062	Sept 1-Dec 15							
Wc	olf •	Hides must be sealed within 30 days of	kill.										
В	5	Five wolves				Aug 1-Apr 30							
Wc	lver	ine •Hides must be sealed within	30 days of kill										
В	5	One wolverine				Sept 1-Feb 15							

^{*}Hunt numbers starting with "D" = Drawing, "HT" = Harvest ticket, "R" = Registration, "T" = Tier II. See pages 14-15.



N = NONRESIDENTS ONLY

Unit 6: All Gulf of Alaska and Prince William Sound drainages from the center line of Icy Bay (excluding the Guyot Hills) to Cape Fairfield, including Kayak, Hinchinbrook, Montague, and adjacent islands, and Middleton Island, and all seaward waters and lands within three miles of these coastlines, but excluding the Copper River drainage upstream from Miles Glacier, and excluding those drainages on the north side of Miles Glacier and the Nellie Juan and Kings River drainages:

Unit 6A: Gulf of Alaska drainages in Unit 6 east of Palm Point near Katalla, including Kanak, Wingham, and Kayak islands;

Unit 6B: Gulf of Alaska and Copper River Basin drainages in Unit 6 west of Palm Point near Katalla, east of the west bank of the Copper River, and east of a line from Flag Point to Cottonwood Point;

Unit 6C: drainages in Unit 6 west of the west bank of the Copper River, and west of a line from Flag Point to Cottonwood Point, and drainages east of the east bank of Rude River and drainages into the eastern shore of Nelson Bay and Orca Inlet;

B = RESIDENTS AND NONRESIDENTS

Unit 6D: the remainder of Unit 6.

OPEN TO: R = RESIDENTS ONLY

OPE	N IO:	R = RES	IDENTS ONLY B	NIS	N = NON	RESIDENTS ONLY					
OPEN TO:	UNIT/ AREA		BAG LIMIT AND S	SPECIAL INSTRUCTIONS		PERMIT/ HUNT #*	SEASON				
Bla	ck B	ear ·See	ck bears may not be taken fro pgs. 24-27 for bear informa dence of sex must remain nat	tion and salvage requirements.							
В	6A 6B	One bear				HT	Aug 20-June 30				
В	6C	One bear			HT	Sept 1-June 30					
В	6D		ny permit available online at airbanks, Glennallen, Palmer	RL065	Sept 10-June 10						
	own/ izzly	• /	 Nonresident hunters must be accompanied by a guide, see pg. 10. See pgs. 24-27 for additional bear hunting information. Evidence of sex must remain naturally attached to the hide. 								
В	6A 6B 6C	One bear	every regulatory year				Sept 1-June 10				
		Montague		atory years by permit available onl		RB100	Oct 15-Dec 31				
В	6D	Island	alaska.gov or in person in A Palmer, and Soldotna begin	Anchorage, Cordova, Fairbanks, G nning Oct 3 and Mar 12	lennallen,	RB101	Apr 1-May 25				
В	6D	remainder	One bear every four regul	atory years			Oct 15-May 25				
De	er :	Harvest ticket In all hunts lii		ntial order, and unused tickets must sex must remain naturally attached			emain naturally				
R		Five deer	rotal		Bucks		Aug 1-Sept 30				
•	6	Tive deer	.otui		Any deer	HT	Oct 1-Dec 31				
N		Four deer	total		Bucks		Aug 1-Sept 30				
					Any deer		Oct 1-Dec 31				
Go	•! at •! •!	f a nanny is t Nonresident h All goat hunte	aken in Unit 6, the hunter is p unters must be accompanied	ly complete the online Mountain Go							
В	6A 6B			<u>hunt.alaska.gov</u> or in person in And c, and Soldotna beginning Aug 1	chorage,	RG202- RG226	Aug 20-Jan 31				
В	6C	One goat	ny permit available in person	RG230- RG232	Oct 1-Jan 31						
В	6D	One goat l	RG242- RG245, RG249- RG266								

^{*}Hunt numbers starting with "D" = Drawing, "HT" = Harvest ticket, "R" = Registration, "T" = Tier II. See pages 14-15.

One goat by permit available in Valdez (season may be announced)

RG248

may be

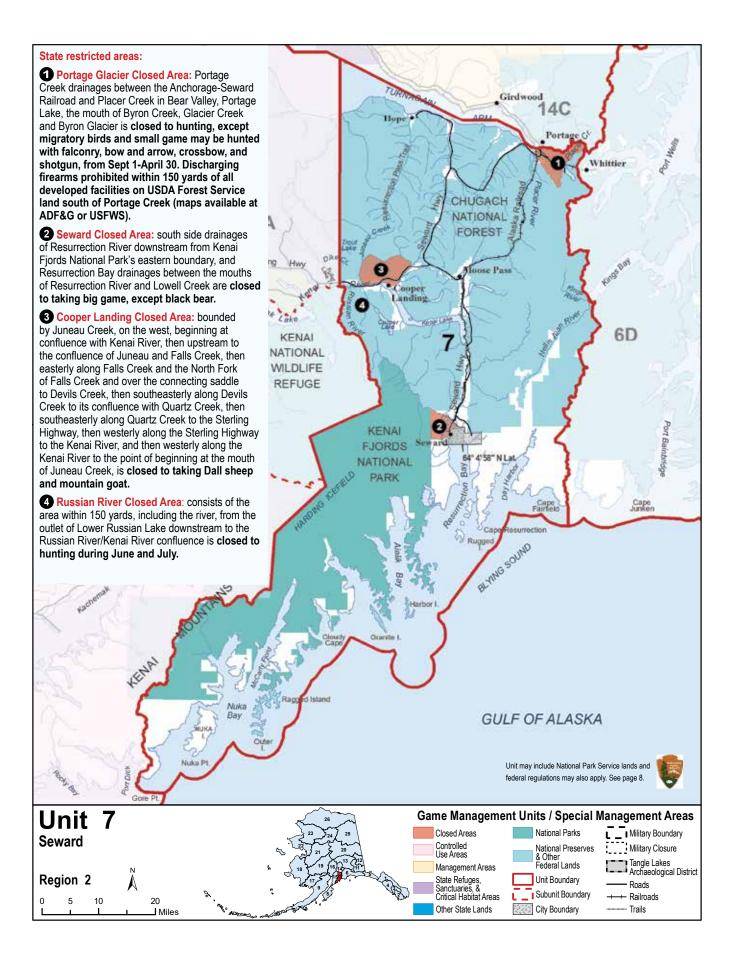
announced

OPE	EN TO:	R = RES	IDENTS ONLY		= RESIDENTS AND NONRESIDENTS	N	= NONI	RESIDENTS ONLY				
OPEN TO:	UNIT/ AREA		BAG	LIMIT AN	D SP	ECIAL INSTRUCTIONS		RMIT/ NT #*	SEASON			
Мо	ose	In bag limiIn all huntsNonresider	it, "moose" me s limited to one nt moose hunte	eans an ani e sex, evide ers are requ	mal o nce oj iired t	es are defined on pgs. 30-31. If either sex; "bull" means a male moose. If sex must remain naturally attached to the mean If successfully complete a Nonresident Moose H If in the field, see pg. 31.		Orienta	tion course prior			
R	6A	all drainage of Alaska, i	es into Gulf from Cape	One bull Aug 1	by pe	ermit available in person in Cordova beginning	RN	<i>I</i> 160	Sept 1-Nov 30			
N		Suckling to	Palm Point	One bull	by pe	ermit	D۱	<i>I</i> 160				
R	- 6A	remainder	One bull wi			lers or 50-inch antlers or antlers with 3 or ne side		НT	Sept 1-Nov 30			
N		remainaei	One bull wi		antler	rs or antlers with 3 or more brow tines on at	·		ССР: 1-1404 00			
R	6B	One bull by	y permit availd	able in pers	on in	Cordova beginning Aug 1	RN	<i>I</i> 164	Sept 1-Oct 31			
R	6C	One bull by	y permit				D۱	<i>I</i> 167	Sept 1-Oct 31			
В	6D	One bull					ŀ	HT	Sept 1-Sept 30			
Wo	olf ·	Hides must be	e sealed within	30 days oj	kill.							
В	6	Five wolves Aug 10-Apr 30										
Wo	olver	ine •Hid	es must be sea	led within .	30 day	vs of kill.						
В	6	One wolve	ne wolverine Sept 1-Mar 3									

*Hunt numbers starting with "D" = Drawing, "HT" = Harvest ticket, "R" = Registration, "T" = Tier II. See pages 14-15.



2025-2026 Alaska Hunting Regulations





Unit 7: Gulf of Alaska drainages between Gore Point and Cape Fairfield, including the Nellie Juan and Kings River drainages, the Kenai River drainages upstream of a line from the mouth of the Russian River, continuing southerly along the Chugach National Forest boundary to the upper end of Upper Russian Lake; and including the drainages into Upper Russian Lake east of the Chugach National Forest boundary, the drainages into the south side of Turnagain Arm west of and including the Portage Creek drainage, and east of 150° W. long., and all Kenai Peninsula drainages east of 150° W. long., from Turnagain Arm to the Kenai River, and all seaward waters and lands within three miles of these coastlines.

OPE	N TO:	R = RESI	DENTS ONLY	В =	RESIDENTS AND NONRESIDENTS	N = NONRESIDENTS ONL				
OPEN TO:	UNIT/ AREA		BAG LIMI	T AND SPE	CIAL INSTRUCTIONS	PERMIT HUNT #	SEASON			
Bla	ick B				and salvage requirements. lly attached as required.					
R	7		city limits of 60° 4' 58" N. Lat.	Three bear One bear	rs	НТ	no closed season			
В	7	remainder	Three bears		HT	no closed season				
	Brown/ Grizzly Bear •Nonresident hunters must be accompanied by a guide, see pg. 10. •See pgs. 24-27 for additional bear hunting information. •Evidence of sex must remain naturally attached to the hide.									
В	7				wailable online at <u>hunt.alaska.gov</u> or in oldotna beginning Aug 1	RB300	Aug 10-June 30			
Ca	ribou	• In bag lin	mit, "caribou" mea	ns an anima	of either sex.					
В	7		Sterling Highway Seward Highway		caribou by permit	DC001	Aug 10-Sep 20			
В	B 7 remainder no open season									
Go	at :1	f a nanny is ta Nonresident hi Hunters may n All goat hunter	unters must be acco	5, the hunter ompanied by an one goat ruccessfully c	is prohibited from hunting any goats in Units a guide, see pg. 10. egistration permit for Units 7 and 15 at the sa omplete the online Mountain Goat Identification ont.alaska.gov.	me time.				
		┌ One go	at by permit			DG331- DG352	Aug 10-Oct 15			
В	7	One goat by permit available online at <u>hunt.alaska.gov</u> or in person in Anchorage, Homer, Palmer, and Soldotna beginning Oct 24. Only select hunt areas open, number of permits to be announced.					Nov 1-Nov 14 (may be announced)			
Мо	 *All hunters must complete the Moose Hunter Orientation prior to hunting. Orientation and quiz are available online at hunt.alaska.gov, see below. *Nonresident moose hunters are required to successfully complete a Nonresident Moose Hunter Orientation course prior to hunting, proof of completion is required in the field, see pg. 31. *Spike, 50-inch antlers, and brow tines are defined on pgs. 30-31. *In bag limit, "moose" means an animal of either sex; "bull" means a male moose. *In all hunts limited to one sex, evidence of sex must remain naturally attached to the meat. 									
В	7		r drainages, and r reek drainages (B		One bull by permit	DM210	Aug 20-Sept 30			
R			Portage Glacier (One antlerless moose by permit	DM211	Aug 20-Oct 10			
В	7	remainder	One bull with a swith 3 or more br	_	ast one side or 50-inch antlers or antlers t least one side	НТ	Sept 1-Sept 25			

^{*}Hunt numbers starting with "D" = Drawing, "HT" = Harvest ticket, "R" = Registration, "T" = Tier II. See pages 14-15.

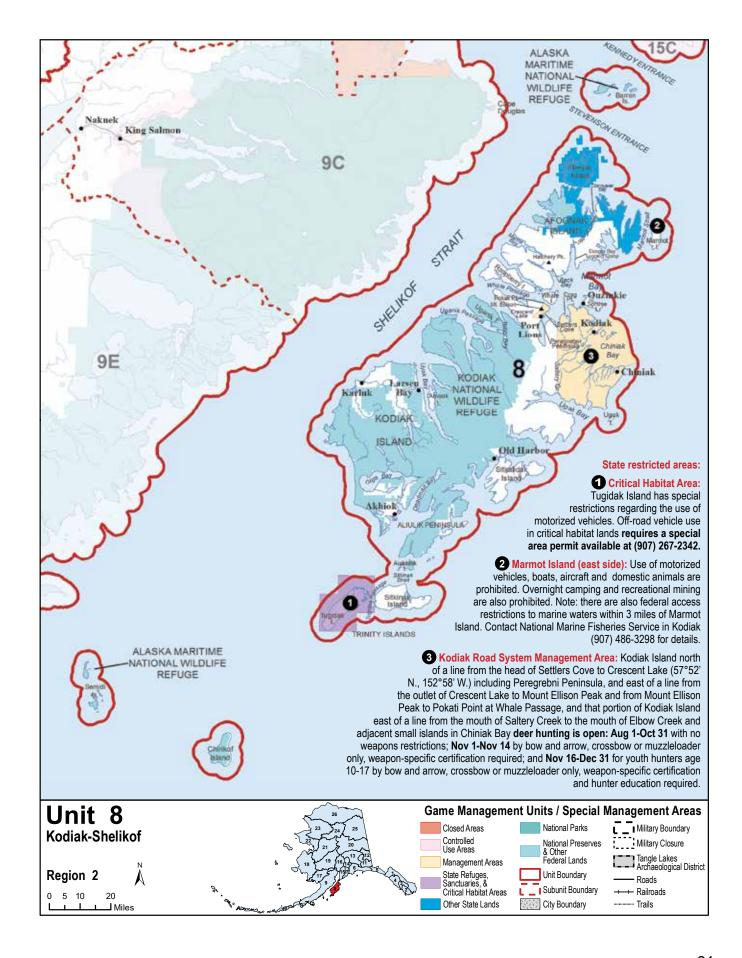
Attention all Moose Hunters in Units 7 and 15!

All hunters are required to successfully complete the Moose Hunter Orientation prior to hunting moose in Units 7 and 15. The orientation is available online at hunt.alaska.gov. You may print the certification card online or contact ADF&G at (907) 267-2257 to obtain your certification card; proof of certification must be carried in the field.

OPE	N TO:	R :	= RESII	DENTS ONLY	B = RES	IDENTS AND NONRESIDENTS	N = NON	IRESIDENTS ONLY
OPEN TO:	UNIT/ AREA			BAG LIMIT A	ND SPECIAL	INSTRUCTIONS	PERMIT/ HUNT #*	SEASON
Sh	еер	•Nonr •Full- •Ram						
R	east of Fuller Lake trail, south of Dike Creek and a straight line from the source of Dike One ram with full-curl horn or larger by permit							
N	7 Creek east through the divide so			eau Creek, west of J	luneau	One ram with full-curl horn or larger every four regulatory years by permit	DS150	Aug 10-Sept 20
R				Sterling Highway,	One ram wit	h full-curl horn or larger by permit		no open season
N	7			ard Highway, and ast of Kenai Lake	One ram wit regulatory yea	h full-curl horn or larger every four ars by permit	DS156	
R				One ram with full-cr	ırl horn or larg	ger. Youth hunt only		
N	7	remai	inder	One ram with full-cuhunt only	ırl horn or larg	ger every four regulatory years. Youth	НТ	Aug 1-Aug 5
R				One ram with full-cr	ger		Aug 10-Sept 20	
N				One ram with full-cu	ırl horn or larg	ger every four regulatory years		Aug 10-00pt 20
Wo	olf ·	Hides m	ust be	sealed within 30 days o	of kill.			
В	7	Five v	wolves	8				Aug 10-Apr 30
Wo	lver	ine	• Hide	es must be sealed withi	n 30 days of ki	11.		_
В	7	One v	wolver	ine				Sept 1-Mar 31

*Hunt numbers starting with "D" = Drawing, "HT" = Harvest ticket, "R" = Registration, "T" = Tier II. See pages 14-15.





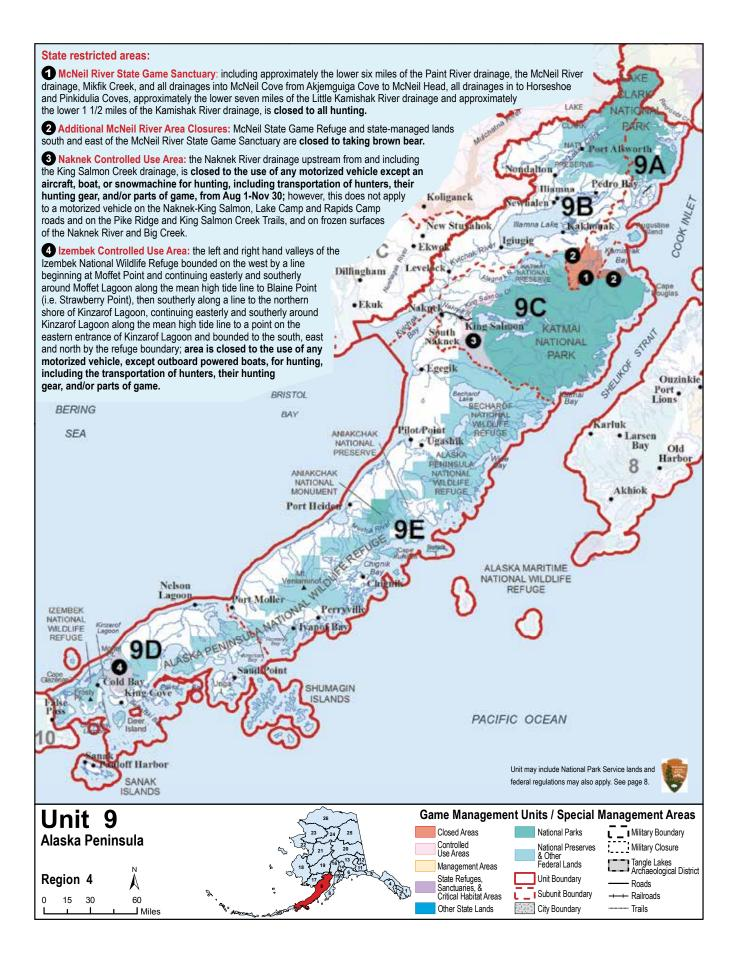
Unit 8 Kodiak-Shelikof

Unit 8: All islands southeast of the center line of Shelikof Strait, including Kodiak, Afognak, Whale, Raspberry, Shuyak, Spruce, Marmot, Sitkalidak, Amook, Uganik, and Chirikof islands, the Trinity Islands, the Semidi Islands, the Barren Islands and other adjacent islands and all seaward waters and lands within three miles of these coastlines.

OPE	N TO:	R = RESI	DENTS ONLY	В	= RESIDENTS AND NONRESIDENTS	N	= NON	RESIDENTS ONLY			
	UNIT/ AREA		BAG LIMIT AND) SP	ECIAL INSTRUCTIONS		RMIT/ NT #*	SEASON			
	•Nonresident hunters must be accompanied by a guide, see pg. 10. •See pgs. 24-27 for additional bear hunting information. •Evidence of sex must remain naturally attached to the hide. •If you wound a brown bear, it counts toward your bag limit for the regulatory year.										
В	8	including all Anton Larse	rn portion of Kodiak Isla I drainages into Chiniak en and northeast Ugak	ζ,	One bear every four regulatory years by permit available in person in Kodiak beginning Oct 1	RE	3230	Oct 25-Nov 30			
	•	bays, includ	Saltery Creek drainage ling Spruce, Near, Long I Ugak islands		One bear every four regulatory years by permit available in person in Kodiak beginning Mar 4	RB260 Apr		Apr 1-May 15			
В			One hear man faunce		stom sogue ha nomit	DB DB	201- 228, 261- 3263	Oct 25-Nov 30			
В	8 remainder	romoindor	One bear every four regulatory years by permit				231- 258, 291- 3293	Apr 1-May 15			
		remainuer	One bear every four re	DB DB	101- 128, 161- 3163	Oct 25-Nov 30					
N							131- 158, 191- 3193	Apr 1-May 15			
Car	ibou	ı (feral ı	reindeer)								
В	8	One bull by			<u>nt.alaska.gov</u> or in person in Anchorage, inning Jul 16	RC	080	Aug 1-Jan 31			
Dee	er :/	Harvest tickets In all hunts lim		uenti of se	ial order, and unused tickets must be carried who ex must remain naturally attached to the meat or			remain naturally			
		Kodiak Roa	One buck					Aug 1-Oct 31			
В	8	System	One deer by bow an	nd ar	rrow, crossbow, or muzzleloader only	H	НT	Nov 1-Nov 14			
	J	Managemei Area	One deer by bow an hunt only	nd ai	row, crossbow, or muzzleloader only; Youth	•		Nov 16-Dec 31			
R			Three deer total		Bucks			Aug 1-Sept 30			
-	8	remainder	Tillee deel total		Any deer	ŀ	НT	Oct 1-Dec 31			
N	One buck							Aug 1-Dec 31			
Elk					must remain naturally attached to the meat. limit for the regulatory year.						
В			One bull by permit			DE	702	Oct 1-Oct 12			
		Raspberry				DE	704	Oct 11-Oct 22			
R	8		One cow by permit available online at <u>hunt.alaska.gov</u> or in person in Kodiak beginning Sept 25. Number of permits to be announced.				706	Oct 23-Nov 30			
			Routan beginning sept 2	vaniber of permits to be announced.	DE706						

OPE	N TO:	R	= RESII	DENTS ONLY	В	= RESIDENTS AND NONRESIDENTS	N	N = NONRESIDENTS ONLY		
OPEN TO:	UNIT/ AREA			BAG LIMIT ANI	D SI	PECIAL INSTRUCTIONS		RMIT/ NT #*	SEASON	
Elk	conti	nued								
				Afognak, that portion o		One bull by permit	DE	Ξ711	Sept 25-Oct 9	
В	8	soutl	h and w	and and adjacent islan rest of a line from head r (58° 05.3' N, 152° 45.	d	One cow by permit	DE	≣713	Oct 8-Oct 22	
		W) to 152°	W) to Hatchery Peak (58° 07.2' N, 152° 47.5' W), to head of Malina Bay (58° 09.3' N 152° 51.0' W)			One elk by permit available in person in Kodiak, Homer, Anchorage, Palmer, Soldotna, and Fairbanks, beginning Oct 1	RI	= 755	Oct 23-Nov 30	
R		Afog	nak Isla	gnak, that portion of and east of main north ng road (1100 Road)	-	One elk by permit available in person in Port Lions and Ouzinkie beginning Sept 22 at 9am. Limited number of permits available.	RI	≣752	Sept 25-Oct 22	
	8	from	the Da	nger Bay logging cam		One elk by permit	DE	E721	Sept 25-Oct 9	
	3			, 152° 32.9' W north to		One eik by permu	DE	E723	Oct 8-Oct 22	
В		its terminus at Discoverer Bay (58° 19.6' N, 152° 21.8' W) and adjacent islands west of Marmot Strait		nt	One elk by permit available in person in Kodiak, Anchorage, Palmer, Soldotna, Fairbanks, and Homer beginning Oct 1	RE755		Oct 23-Nov 30		
R						le in person in Port Lions and Ouzinkie Limited number of permits available.	RI	E 756	Sept 25-Oct 22	
	8	rems	ainder	One elk by permit			DE	E715	Sept 25-Oct 9	
В			muci				DE	E717	Oct 8-Oct 22	
					One elk by permit available in person in Anchorage, Kodiak, Palmer, Soldotna, Fairbanks, and Homer beginning Oct 1			E755	Oct 23-Nov 30	
Go	at	Nonres All goa	ident hu it hunter		ied l sfull	y complete the online Mountain Goat Identification	on qui	z prior t	o hunting, proof of	
В	River to its headwaters, then southwest along the Kodiak Spine across Koniag Peak to the headwaters of Midway Creek By permit a alaska.gov Homer, Ko				by permit available online at hunt. alaska.gov or in person in Anchorage, Homer, Kodiak, Palmer, and Soldotna	RO	G480	Aug 20-Mar 31		
В				One goat by permit				6471- G479	Aug 20-Oct 25	
				One goat by permit available beginning Oct 1 in person as follows: Permit RG471-474-Port Lions; RG476-Old Harbor. No aircraft access except state maintained airports and saltwater.			RG	6471- 6474, 6476	Nov 1-Jan 31	
R	8	rema	ainder	One goat by bow and arrow only by permit available online at hunt. alaska.gov or in person in Kodiak beginning Oct 1. No aircraft access except state maintained airports and saltwater.			G478 G479	Nov 1-Dec 15		
				available online at <u>hun</u>	t.ala	ow, crossbow, or muzzleloader only by permit <u>ska.gov</u> or in person in Kodiak beginning Oct t state maintained airports and saltwater.	RG488 RG489		Dec 16-Jan 31	
						"UT" - Uanyaat tiakat "P" - Pagiatration "T" - Tia				

^{*}Hunt numbers starting with "D" = Drawing, "HT" = Harvest ticket, "R" = Registration, "T" = Tier II. See pages 14-15.



Unit 9 Alaska Peninsula

Unit 9: The Alaska Peninsula and adjacent islands, including drainages east of False Pass, Pacific Ocean drainages west of and excluding the Redoubt Creek drainage, drainages into the south side of Bristol Bay, drainages into the north side of Bristol Bay east of Etolin Point, and including the Sanak and Shumagin islands, and all seaward waters and lands within three miles of these coastlines;

Unit 9A: that portion of Unit 9 draining into Shelikof Strait and Cook Inlet between the southern boundary of Unit 16 (Redoubt Creek) and the northern boundary of Katmai National Park and Preserve;

Unit 9B: that portion of Unit 9 in the Kvichak River drainage, except those lands drained by the Kvichak River and Kvichak Bay between Alagnak River drainage and the Naknek River drainage;

Unit 9C: that portion of Unit 9 in the Alagnak (Branch) River drainage, the Naknek River drainage, lands drained by Kvichak River and Kvichak Bay between Alagnak River drainage and the Naknek River drainage, and all land and water within Katmai National Park & Preserve;

Unit 9D: that portion of Unit 9 in all Alaska Peninsula drainages west of a line from the southernmost head of Port Moller to the head of American Bay, including the Shumagin Islands and other islands of Unit 9 west of the Shumagin Islands;

Unit 9E: the remainder of Unit 9.

OPE	N TO:	R = RESID	ENTS ONLY	В	= RESIDENTS A	AND NONRESIDENTS	N = NON	RESIDENTS ONLY			
OPEN TO:	UNIT/ AREA		BAG LII	MIT AND SE	PECIAL INSTRU	JCTIONS	PERMIT/ HUNT #*	SEASON			
Bla	ck B	ear ·See p	gs. 24-27 for be	ear informati	on and salvage re	equirements.					
В	9	Three bears						no closed season			
	• Nonresident hunters must be accompanied by a guide, see pg. 10. • See pgs. 24-27 for additional bear hunting information. • Evidence of sex must remain naturally attached to the hide.										
В	9A 9C	One bea	RB368	Oct 1-Oct 21							
	9D 9E		r every four reg rson in King Sa			able online at <u>hunt.alaska.gov</u>	RB370	May 10-May 31			
В	9B	OR and in per	rson in King Sa	able online at <u>hunt.alaska.gov</u>	RB369	Sept 20-Oct 21					
	70		r every four reg rson in King Sa	able online at <u>hunt.alaska.gov</u>	RB370	May 10-May 31					
	**Brown Bear hunts above open only in fall of odd-numbered years and spring of even-numbered years.										
		Resident b	rown bear hun	ting under F	RB525 in Unit 9 i	is by Registration permit only;	no tag requii	red			
R	9	near villages				it available online at <u>hunt.</u> beginning June 24	RB525	no closed season			
	In ac	ddition to other	regulations, s	ubsistence ı	regulations apply	y to the following "Residents (Only" hunts (s	see pg. 25)			
R	9B	One bear eve	ery regulatory y	ear by perm	it; contact King S	almon for availability		Sept 1-May 31			
R	9E		into the Pacit border of Uni			One bear every regulatory year by permit; contact King Salmon for availability	RB502	Nov 1-Dec 31			
Cai	 • Proxy hunting restrictions apply, see page 12. • ★ Federal restrictions may apply, see pg. 8. • In bag limit, "caribou" means an animal of either sex; "bull" means male caribou. • Meat taken prior to Oct 1 must remain on the bones of the front quarters and hindquarters until removed from the field or processed for human consumption in Unit 9B. • In all hunts limited to one sex, evidence of sex must remain naturally attached to the meat. 										
R	9A 9C	that portion v Alagnak Rive		One carib	ou by permit		RC503	no open season			

*Hunt numbers starting with "D" = Drawing, "HT" = Harvest ticket, "R" = Registration, "T" = Tier II. See pages 14-15.

OPEN TO:		R	= RESI	DENTS ONLY	B = F	RESIDENT	S AND NONRESIDENTS	N = NONRESIDENTS ONLY			
OPEN TO:	UNIT/ AREA			BAG I	IMIT AND SPEC	IAL INST	RUCTIONS	PERMIT/ HUNT #*	SEASON		
Ca	ribou	co	ontinued	,							
R	9B	Two	caribo	u by permit				RC503	no open season		
R	9C				north bank of the I lagnak River drain		Two caribou by permit	RC503	no open season		
R	9D	Thre	e carib	oou				HT	Aug 1- <mark>Oct 21</mark> Nov 15-Mar 31		
N		Two	bulls				Aug 1-Oct 21				
R	9C			north bank ek River	One caribou by h	permit		TC505	Aug 10-Oct 10 Nov 1-Feb 28		
R	9E	One	caribo	u by permit				10303	Aug 10-Oct 10 Nov 1-Apr 30		
В	9C 9E	rema	ainder						no open season		
Мо	 Federal restrictions may apply, see pg. 8. In bag limit, "moose" means an animal of either sex; "bull" means a male moose. Spike-fork, 50-inch antlers, and brow tines are defined on pgs. 30-31. In all hunts limited to one sex, evidence of sex must remain naturally attached to the meat. Meat taken prior to Oct 1 must remain on the bones of the front quarters and hindquarters until removed from the processed for human consumption in Unit 9B. Nonresident moose hunters are required to successfully complete a Nonresident Moose Hunter Orientation course to hunting, proof of completion is required in the field, see pg. 31. 										
R	9A	begir	ıning Âu	ig 12			or in person in King Salmon	RM271	Sept 1-Sept 15		
N			bull by ining Au	-	ble online at <u>hunt.a.</u>	laska.gov	or in person in King Salmon	RM281	Sept 5-Sept 15		
R		OR 1	villages	or in King Sal	mon beginning Aug	12	<u>.gov</u> or in person in Unit 9B	RM272	Sept 1-Sept 25		
	9B	i	Unit 9B	villages or in	King Salmon beginn	ing Nov			Dec 15-Jan 15		
N		by pe	ermit ava				e brow tines on at least one side on in Unit 9B villages or in King	RM282	Sept 5-Sept 15		
R		OR į	beginnin	ig Aug 12			<u>.gov</u> or in person in King Salmon	RM272	Sept 1-Sept 25		
	9C	One antlered bull by permit available online at <u>hunt.alaska.gov</u> or in person in King Salmon beginning Nov 12							Dec 1-Jan 15		
N							e brow tines on at least one side on in King Salmon beginning Aug	RM282	Sept 5-Sept 20		
R	9D			ed bull by per uning Nov 12	mit available online	e at <u>hunt.c</u>	<u>ulaska.gov</u> or in person in King	RM271	Dec 15-Jan 20		
N									no open season		
R		OR 1	tines on in King l	at least one si Salmon begint	de by permit availab ing Aug 12	ble online	or antlers with 3 or more brow at <u>hunt.alaska.gov</u> or in person	RM271	Sept 10-Sept 25		
	9E	i	King Sal	lmon beginnin	g Nov 12		<u>unt.alaska.gov</u> or in person in		Dec 1-Jan 20		
N							e brow tines on at least one side on in King Salmon beginning Aug	RM281	Sept 10-Sept 25		

^{*}Hunt numbers starting with "D" = Drawing, "HT" = Harvest ticket, "R" = Registration, "T" = Tier II. See pages 14-15.

OPE	N TO:	R	= RESIDENTS ONLY	В	= RESIDENTS AND NONRESIDENTS	N	= NONI	RESIDENTS ONLY		
OPEN TO:	UNIT/ AREA		BAG LIMIT AN	D SF	PECIAL INSTRUCTIONS	PERMIT/ HUNT #*		SEASON		
Sh	 Nonresident hunters must be accompanied by a guide, see pg. 10. See definition of full-curl horn and drawings on pg. 33. Horns must accompany meat from the field. Ram horns must be sealed within 30 days of kill. 									
R	9		ram with full-curl horn or largeram with full-curl horn or large		HT	Aug 1-Aug 5				
R	,		ram with full-curl horn or large ram with full-curl horn or large		ery four regulatory years	 	111	Aug 10-Sept 20		
Wo	Wolf *Hides must be sealed within 30 days of kill. No nonresident locking-tag required.									
В	9	Ten	wolves per day					Aug 10-June 30		
Wo	lver	ine	• Hides must be sealed within	30 da	ys of kill.					
В	9	One	wolverine					Sept 1-Feb 28		

*Hunt numbers starting with a "C" = Community, "D" = Drawing, "HT" = Harvest ticket, "R" = Registration, "T" = Tier II. See pages 14-15.



Sawyer Johnson harvested her first big game animal on a hunt with her Dad and Papa.



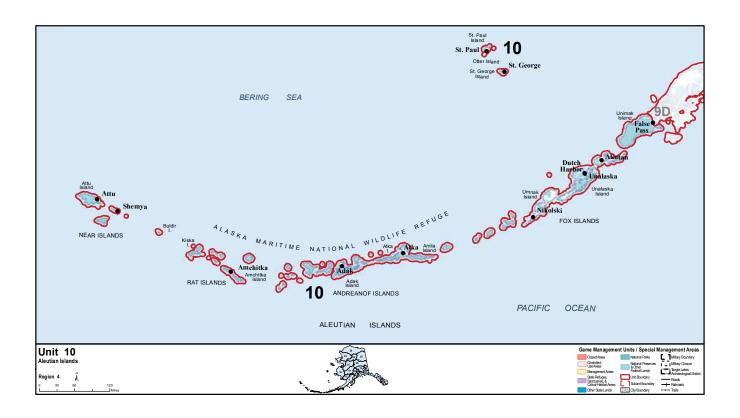
Barrett Pelkola with his first caribou, during the Fortymile caribou hunt.

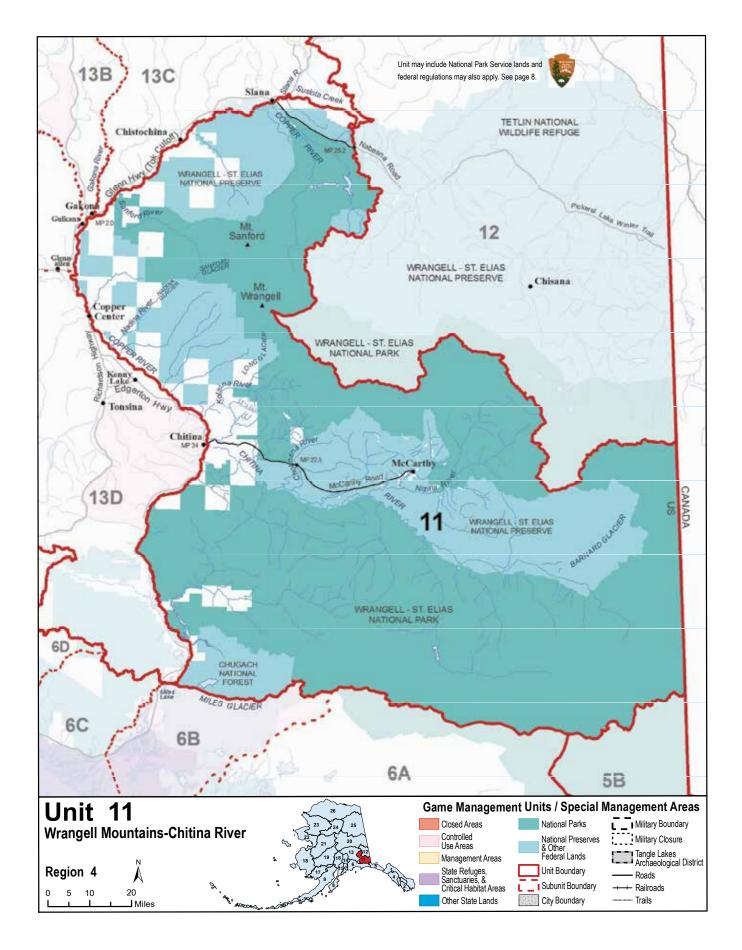
Unit 10 Aleutian Islands

Unit 10: The Aleutian Islands, Unimak Island and the Pribilof Islands, and all seaward waters and lands within three miles of these coastlines.

OPE	N TO:	R = RE	SIDENTS ONLY	B = RESIDENTS AND NONRESIDENTS	N = NON	RESIDENTS ONLY					
OPEN TO:	UNIT/ AREA		BAG LIMIT AN	D SPECIAL INSTRUCTIONS	PERMIT/ HUNT #*	SEASON					
	• Nonresident hunters must be accompanied by a guide, see pg. 10. • See pgs. 24-27 for additional bear hunting information. • Evidence of sex must remain naturally attached to the hide.										
В	10	Unimak Island	DB375 DB376	Oct 1-Dec 31 May 10-May 31							
	Resident brown bear hunting under RB525 in Unit 10 is by Registration permit only; no tag required.										
R	10	near villages	RBS								
Ca	ribou	J • € Fed	deral restrictions may app	ly, see pg. 8.							
В	10	Adak Islar	nd No limit; no more th	an two bulls. Bulls may not be taken Jan 1-Aug 9.	HT	no closed season					
В	10	Unimak Island 🗘	One bull by permit ava Salmon beginning July 5	ilable online at <u>hunt.alaska.gov</u> or in person in King	RC205	may be announced					
В	10	Umnak Isl	land 😭			no open season					
В	10	remainde	No limit		HT	no closed season					
Wo	Wolf *Hides must be sealed within 30 days of kill. No nonresident locking-tag required.										
В	10	Ten wolve	es per day			Aug 10-June 30					

^{*}Hunt numbers starting with "D" = Drawing, "HT" = Harvest ticket, "R" = Registration, "T" = Tier II. See pages 14-15.





Unit 11 Wrangell Mountains-Chitina River

Unit 11: That area draining into the Copper River from the north side of Miles Glacier, and east of the easternmost bank of the Copper River from Miles Glacier north to the Slana River, then along the east bank of the Slana River to Suslota Creek, then south of the south bank of Suslota Creek to Noyes Mountain.

OPE	N TO:	R = RESII	DENTS ONLY	B = RESIDE	NTS AND NONRESIDENTS	N = NO	NRESIDENTS ONLY				
OPEN TO:	UNIT/ AREA		BAG LIMIT AN	D SPECIAL IN	ISTRUCTIONS	PERMIT/ HUNT #*	SEASON				
Bla	ick B	ear ·See p	ogs. 24-27 for bear infor	mation and salv	age requirements.						
В	11	Three bears		HT	no closed season						
	•No resident locking-tag required. •Nonresident hunters must be accompanied by a guide, see pg. 10. •See pgs. 24-27 for additional bear hunting information. •Evidence of sex must remain naturally attached to the hide.										
В	11	One bear en	very regulatory year				Aug 10-June 30				
Bis	on	• Nonresidents	can only be awarded or	ne bison permit p	per lifetime.						
R	11	River and w	Copper River, south o	ınt Sanford	One bison every ten regulatory years by permit	DI454	Sept 1-Mar 31				
N		Kotsina Rive	rangell to Long Glacie er	er, west of the	One bison per lifetime by permit		'				
Go	• Taking of nannies with kids is prohibited. Taking of males is encouraged. • Nonresident hunters must be accompanied by a guide, see pg. 10. • All goat hunters are required to successfully complete the online Mountain Goat Identification quiz prior to hunting, proof of completion must be carried in the field, see hunt.alaska.gov. B One goat by permit available in person in Anchorage, Fairbanks, Glennallen, Palmer, RG580 Sept 1-Nov 30										
Мо	ose	Spike-fork,In bag limit,In all huntsNonresident	limited to one sex, evide	w tines are definimal of either sexence of sex must wired to successf	ned on pgs. 30-31. c; "bull" means a male moose. remain naturally attached to the meat fully complete a Nonresident Moose H		ation course prior				
		that portion east of the		permit. Available only by application, see the Subsistence		CM300	Aug 20-Sept 20				
		east bank of	One bull by permit			DM250					
R	11	the Copper River upstream from and east of the	One bull with spike-fork antlers or 50-inch antlers or antlers with 3 or more brow tines on at least one side by permit in person in Anchorage, Fairbanks, Glennallen, Palmer, Slana Ranger Station, and Tok beginning Aug 1				Aug 20-Sept 17				
N		east bank of the Slana River	at least one side by po	lers with 3 or more brow tines on n person in Anchorage, Fairbanks, ation, and Tok beginning Aug 1							
R			One bull by permit. A Permit Hunt Suppleme	CM300							
	11	remainder	One bull by permit			DM250	Aug 20-Sept 20				
В			One bull with spike-formore brow tines on at		-inch antlers or antlers with 3 or	HT					

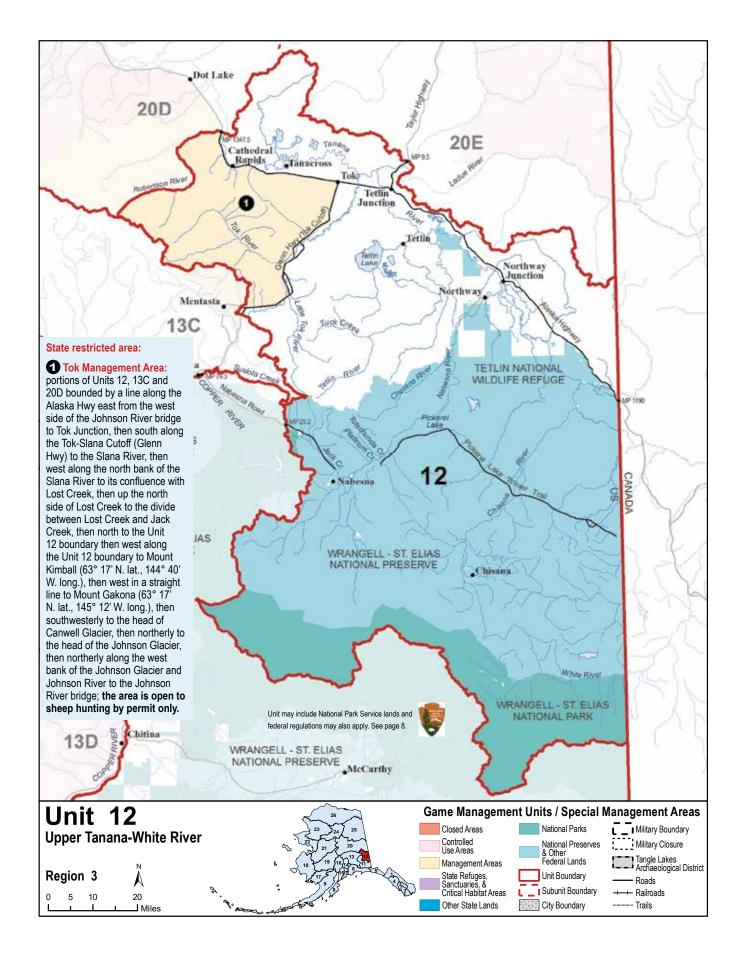
^{*}Hunt numbers starting with "D" = Drawing, "HT" = Harvest ticket, "R" = Registration, "T" = Tier II. See pages 14-15.

Mule deer and white-tailed deer may be harvested. See page 28 for more information.

OPE	N TO:	R	= RESIDENTS ONLY	В	= RESIDENTS AND NONRESIDENTS	N	= NON	RESIDENTS ONLY			
OPEN TO:	UNIT/ AREA		BAG LIMIT AN	D SP	ECIAL INSTRUCTIONS		RMIT/ NT #*	SEASON			
She	 Nonresident hunters must be accompanied by a guide, see pg. 10. See definition of full-curl horn and drawings on pg. 33. Ram horns must be sealed within 30 days of kill and horns must accompany meat from the field. 										
R		One	ram with full-curl horn or large			Aug 1-Aug 5					
N	11	One	ram with full-curl horn or large	er eve	ry four regulatory years. Youth hunt only		НT	Aug 1-Aug 5			
R	''	One	ram with full-curl horn or large	er		·	"	Aug 10-Sept 20			
N		One	ram with full-curl horn or large	er eve	ry four regulatory years						
Wo	lf ·	Hides i	must be sealed within 30 days of	kill.							
В	11	Five	wolves					Aug 10-Apr 30			
Wo	lver	ine	• Hides must be sealed within	30 da <u>.</u>	ys of kill.						
В	11	One	wolverine					Sept 1-Jan 31			

*Hunt numbers starting with "D" = Drawing, "HT" = Harvest ticket, "R" = Registration, "T" = Tier II. See pages 14-15.





Unit 12 Upper Tanana-White River

Unit 12: the Tanana River drainage upstream from the Robertson River, including all drainages into the east bank of the Robertson River, and the White River drainage in Alaska, but excluding the Ladue River drainage.

A portion of this unit is within a predator control area; see predator control supplement for special regulations online at hunt alaska gov.

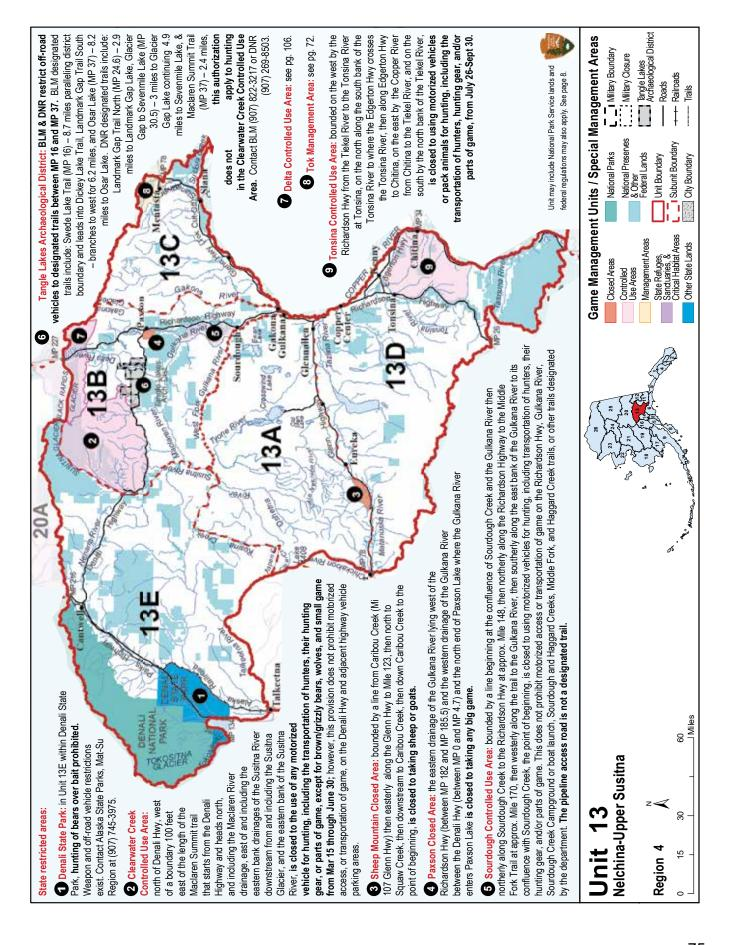
	N TO:	R = RESIDENTS ONLY		see predator control supplement for special regulation B = RESIDENTS AND NONRESIDENTS			N						
OPEN TO:	UNIT/ AREA	-	BAG LIMIT AND				PEI	RMIT/ NT #*	SEASON				
Bla	ck B	ear	• See pgs. 24-27 for bear inform	nation ar	ıd salva	age requirements.							
В	12	Thre	e bears					НT	no closed season				
	wn/ zzly	Bea	 No resident locking-tag re Nonresident hunters must See pgs. 24-27 for additional Evidence of sex must remain 	be accon nal bear	hunting	; information.							
R	12		bears every regulatory year						Aug 10-June 30				
N			bear every regulatory year			7 tag 10 dane 00							
•In bag limit, "caribou" means an animal of either sex; "bull" means male caribou. •In all hunts limited to one sex, evidence of sex must remain naturally attached to the meat.													
R	12		of the Glenn Highway (Tok C e Alaska Highway within the T				I	-IT	Sept 1-Sept 20				
R	12	Cuto High	of the Glenn Highway (Tok ff) and south of the Alaska way excluding the Tok r drainage (Macomb Herd)	0835	Aug 10-Aug 27								
В	12												
Мо	ose	• In be • In an		mal of eit nce of sex ired to su	her sex c must r ccessfi	; "bull" means a male moose. remain naturally attached to the med ully complete a Nonresident Moose I		Orienta	tion course prior				
		into t	portion including all drainages the west bank of the Little Tok r, from its headwaters in Bear	antlers or antlers with 4 or more brow tines on				НT					
R	12	Valle boun its jui all dr of the	y at the intersection of the un daries of Units 12 and 13 to nction with the Tok River, and ainages into the south bank e Tok River from its junction	it One bull with spike-fork antlers or 50-inch antlers or antlers with 4 or more brow tines on				/ 300	Aug 24-Aug 28 Sept 8-Sept 17				
N		with a	the Little Tok River to the Tok ier	One		th 50-inch antlers or antlers with 4 v tines on at least one side	ı	НT	Sept 8-Sept 17				
R		drain at 63	ninder of that portion in the To age upstream of a line from F 9.243 N. Lat., 143° 24.248 V	Peak 588 W. long.,	35 5 , to n	One bull with spike-fork antlers or i0-inch antlers or antlers with 4 or nore brow tines on at least one side			Aug 24-Aug 28 Sept 8-Sept 17				
N	12	63° 7 south to the within	105 of the Glenn Highway (To. 7.438 N. Lat., 143° 18.135 W. In along the Glenn Highway (T In along the Glenn Highway (T In the Little Tok River drainag In Little Tok River Bridge at mi	Long., to ok Cutor le 98.2; e upstre	hen ff) and	One bull with 50-inch antlers or untlers with 4 or more brow tines on at least one side	ı	I T	Sept 8-Sept 17				
			of the Nabesna River and soเ		1								

^{*}Hunt numbers starting with a "C" = Community, "D" = Drawing, "HT" = Harvest ticket, "R" = Registration, "T" = Tier II. See pages 14-15.

Mule deer and white-tailed deer may be harvested. See page 28 for more information.

OPE	N TO:	R = RES	SIDENTS C	NLY	В	= 1	RESIDEN	TS AND I	NONRESI	DENTS	N	= NON	RESIDENTS ONLY
OPEN TO:	UNIT/ AREA		BA	G LIMIT AN	D SPE	ECI	AL INST	RUCTIO	ONS			RMIT/ JNT #*	SEASON
Mod	ose	continued											
R	12	that portion the Nabesn drainage w the east ba the Nabesn	a River est of nk of	antlers with permit avail Anchorage	One bull with spike-fork antlers or 50-inch antlers or antlers with 3 or more brow tines on at least one side by permit available online at								





Unit 13 Nelchina-Upper Susitna

Unit 13: That area westerly of the easternmost bank of the Copper River and drained by all tributaries into the west bank of the Copper River from Miles Glacier north to the confluence with the Slana River, then along the east bank of the Slana River to Suslota Creek, and that area of the Slana River drainage north of the south bank of Suslota Creek; the drainages into the Delta River upstream from Falls Creek and Black Rapids Glacier; the drainages into the Nenana River upstream from the southeast corner of Denali National Park at Windy; the drainage into the Susitna River upstream from its junction with the Chulitna River; the drainage into the east bank of the Chulitna River upstream to its confluence with Tokositna River; the drainages of the Chulitna River (south of Denali National Park) upstream from its confluence with the Tokositna River; the drainages into the north bank of the Tokositna River upstream to the base of the Tokositna Glacier; the drainages into the Tokositna Glacier; the drainages into the east bank of the Susitna River between its confluences with the Talkeetna and Chulitna Rivers; the drainages into the north and east bank of the Talkeetna River, including the Talkeetna River, to its confluence with Clear Creek, the eastside drainages of a line up the south bank of Clear Creek to the first unnamed creek on the south, then up that unnamed creek to lake 4408, along the northeast shore of lake 4408, then southeast in a straight line to the northernmost fork of the Chickaloon River; the drainages into the east bank of the Chickaloon River below the line from lake 4408; the drainages of the Matanuska River above its confluence with the Chickaloon River; Unit 13A: that portion of Unit 13 bounded by a line beginning at the Chickaloon River bridge at Mile 77.7 on the Glenn Highway, then along the Glenn Highway to its junction with the Richardson Highway, then east to the east bank of the Copper River, then northerly along the east bank of the Copper River to its junction with the Gulkana River, then northerly along the west bank of the Gulkana River to its junction with the West Fork of the Gulkana River, then westerly along the west bank of the West Fork of the Gulkana River to its source, an unnamed lake, then across the divide into the Tyone River drainage, down an unnamed stream into the Tyone River, then down the Tyone River to the Susitna River, then down the southern bank of the Susitna River to the mouth of Kosina Creek, then up Kosina Creek to its headwaters, then across the divide and down Aspen Creek to the Talkeetna River, then southerly along the boundary of Unit 13 to the Chickaloon River bridge, the point of beginning;

Unit 13B: that portion of Unit 13 bounded by a line beginning at the confluence of the Copper River and the Gulkana River, then up the east bank of the Copper River to the Gakona River, then up the east bank of the Gakona River and Gakona Glacier to the boundary of Unit 13, then westerly along the boundary of Unit 13 to the Susitna Glacier, then southerly along the west bank of the Susitna Glacier and the Susitna River to the Tyone River, then up the Tyone River and across the divide to the headwaters of the West Fork of the Gulkana River, then down the West Fork of the Gulkana River to the confluence of the Gulkana River and the Copper River, the point of beginning;

Unit 13C: that portion of Unit 13 east of the east bank of the Gakona River and Gakona Glacier;

Unit 13D: that portion of Unit 13 south of Unit 13A;

Unit 13E: the remainder of Unit 13

	JIII 13E. the remainder of Office 13.										
OPE	N TO:	R	= RESID	ENTS ONLY		В	= RESIDENTS AND NONRESIDENTS	N	= NON	RESIDENTS ONLY	
OPEN TO:	UNIT/ AREA			BAG	LIMIT AN	D SP	PECIAL INSTRUCTIONS		RMIT/ JNT #*	SEASON	
Bla	ick B	ear	• See p	gs. 24-27 for	bear infor	matio	on and salvage requirements.				
В	13A 13B 13C 13C 13E Three bears									no closed season	
_	own/ izzly		• <i>No</i>	e pgs. 24-27	inters must for additio	be ac	ed. ccompanied by a guide, see pg. 10. ear hunting information. aturally attached to the hide.				
В	13E	withi	in Denal	i State Park	Two be	ears	every regulatory year			Aug 10-June 15	
В	13	rema	ainder	Two bears	every regi	ılator	y year			no closed season	
Bis	on ·	Nonre	esidents d	can only be a	warded on	e bisc	on permit per lifetime.				
R	13D	east	of the	Or	ne bison e	every	ten regulatory years by permit) 454	Sont 1 Mar 21	
N	ענו	Edge	erton Hig	ghway Or	ne bison p	er lif	fetime by permit		л 4 04	Sept 1-Mar 31	
Ca	ribou	ı									
В	13									no open season	

OPE	N TO:	R = 1	RESIDENTS C	ENTS ONLY		S ONLY B = RESIDENTS AND NONRESIDENTS		N = NO	N = NONRESIDENTS ONLY	
OPEN TO:	UNIT/ AREA		E	BAG LIMIT	AND SP	PECIAL INSTRUCTIONS	PERMIT/ HUNT #*	SEASON		
Go	• <i>I</i> ₁ • <i>I</i> ₁ • <i>I</i> ₁ • <i>I</i> ₁	nformatio Ionreside Il goat hi	n on sex iden nt hunters mi inters are reg	tification avust be accomputed to such	ailable w panied b cessfully	king of males is encouraged. with permit. y a guide, see pg. 10. complete the online Mountain Goat Identification. hunt.alaska.gov.	on quiz prior	to hunting, proof of		
В	13D	and eas	f the Tiekel at of a line b onfluence o and Tsina riv	eginning f the	Fairbank	at by permit available in person in Anchorage, s, Palmer, and Glennallen, or by mail from en beginning Aug 8	RG580	Sept 1-Nov 30		
В	13D	remain	der One g	oat by perm	it		DG720	Aug 10-Nov 30		
В	13	remain				of either sex; "bull" means a male moose.		no open season		
Мо	ose	 In all h Proxy h Meat to field or Nonres to hunt 	unts limited in nunting restriction to processed for ident moose ing, proof of	to one sex, e ictions apply Oct 1 must i or human cou hunters are completion	vidence og v, see pg. remain or nsumption required is require	n the bones of the front quarters, hindquarters, on. n. to successfully complete a Nonresident Moose F ed in the field, see pg. 31.	and ribs until			
R		Supplem	ent for detail	ls.		plication, see the Subsistence Permit Hunt ch antlers or antlers with 4 or more brow tines	CM300	Aug 20-Sept 20		
,	13		st one side	jork uniters	or so-inc	in uniters or uniters with 4 or more brow lines	HT			
		One bu	II by permit				DM348	Sept 1-Sept 20		
N		One bu	II with 50-ind it	ch antlers or	DM335- DM339					
She	eep	• See defi	nition of full-	curl horn an	d drawin	l by a guide, see pg. 10. igs on pg. 33. of kill and horns must accompany meat from the	e field.			
R		-				outh hunt only		Aug 1-Aug 5		
N	13A					ery four regulatory years. Youth hunt only	HT HT			
R			m with full-c			f 1	_	Aug 10-Sept 20		
N R		One ra				ery four regulatory years n or larger by permit	DS203			
N		within Delta				n or larger every four regulatory years by	DS003	Aug 10-Aug 25		
R	13B	Control		m with full-	-curl hori	n or larger by permit	DS204			
N		Use Are	One ra	ım with full-	-curl hori	n or larger every four regulatory years by	DS205	Aug 26-Sept 20		
R						n or larger. Youth hunt only	_			
N	13B	remain	der hunt of	ıly		n or larger every four regulatory years. Youth	нт	Aug 1-Aug 5		
R				One ram with full-curl horn or larger				Aug 10-Sept 20		
N B	13C	within 7			with full	n or larger every four regulatory years l-curl horn or larger every four regulatory	DS102	Aug 10-Sept 20		
R		ug				n or larger. Youth hunt only				
			One ra	m with full		n or larger every four regulatory years. Youth	<i>th</i> HT	Aug 1-Aug 5		
N	13C	remain	der hunt of	ıly			HT			

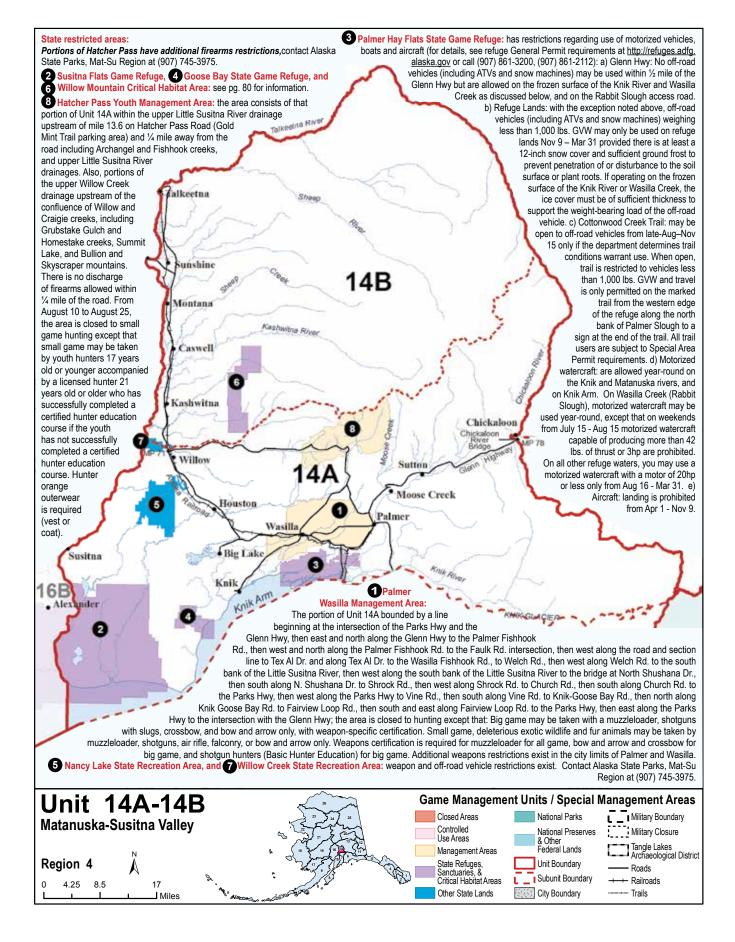
^{*}Hunt numbers starting with a "C" = Community, "D" = Drawing, "HT" = Harvest ticket, "R" = Registration, "T" = Tier II. See pages 14-15.

OPE	N TO:	R = RES	IDENTS ONLY	B = RESIDENTS AND NONRESIDENTS	N = NONE	RESIDENTS ONLY				
OPEN TO:	UNIT/ AREA		BAG LIMIT A	ND SPECIAL INSTRUCTIONS	PERMIT/ HUNT #*	SEASON				
She	еер	continued								
R			ne along the west	One ram with full-curl horn or larger by permit	DS165					
N	13D	Lake and M	lina Glacier, Tazlina Iendeltna Creek to Ison Highway	One ram with full-curl horn or larger every four regulatory years by permit	DS065 DS265	Aug 10-Sept 20				
R			ne along the west	One ram by permit	DS160					
N	13D		lina Glacier, Tazlina Iendeltna Creek	One ram every four regulatory years by permit	DS260	Aug 10-Sept 20				
R			One ram with full-ca	url horn or larger. Youth hunt only						
N	13D	remainder	One ram with full-ca	url horn or larger every four regulatory years. Youth	HT	Aug 1-Aug 5				
R			One ram with full-ca	url horn or larger		Aug 10-Sept 20				
N			One ram with full-ca	ırl horn or larger every four regulatory years		7 tag 10-00pt 20				
R		One ram w	ith full-curl horn or lar	ger. Youth hunt only		Aug 1-Aug 5				
N	13E	One ram w	ith full-curl horn or lar	ger every four regulatory years. Youth hunt only	HT	7 tag 1-7 tag 0				
R	.52		ith full-curl horn or lar	<u> </u>	'''	Aug 10-Sept 20				
N		One ram w	ith full-curl horn or lar	ger every four regulatory years		7 tag 10 00pt 20				
Wo			e sealed within 30 days nt locking-tag required							
В	B 13 Ten wolves per day Aug 10-Apr 30									
Wo	Wolverine •Hides must be sealed within 30 days of kill.									
В	13	One wolverine Sept 1-Feb 15								

*Hunt numbers starting with "D" = Drawing, "HT" = Harvest ticket, "R" = Registration, "T" = Tier II. See pages 14-15.



Parker with her first big game harvest, a black bear in Prince William Sound.



Unit 14: Drainages into the north side of Turnagain Arm west of and excluding the Portage Creek drainage, drainages into Knik Arm, excluding drainages of the Chickaloon and Matanuska rivers in Unit 13, drainages into the north side of Cook Inlet east of the Susitna River, drainages into the east bank of the Susitna River downstream from the Talkeetna River, and drainages into the south and west bank of the Talkeetna River to its confluence with Clear Creek, the westside drainages of a line up the south bank of Clear Creek to the first unnamed creek on the south, then up that unnamed creek to lake 4408, along the northeast shore of lake 4408, then southeast in a straight line to the northernmost fork of the Chickaloon River, and all seaward waters and lands within three miles of these coastlines:

Unit 14A: drainages in Unit 14 bounded on the west beginning at the Matanuska-Susitna Borough boundary along longitude line 150°30'00" to the mouth of the Susitna River, then north along the east bank of the Susitna River, on the north by the north bank of Willow Creek and Peters Creek to its headwaters, then east along the hydrologic divide separating the Susitna River and Knik Arm drainages to the outlet creek at lake 4408, on the east by the eastern boundary of Unit 14, and on the south by Cook Inlet, Knik Arm, and the Matanuska-Susitna Borough boundary to the Glenn Highway bridge, then to the south bank of Knik Arm, then to the south bank of the Knik River from its mouth to its junction with Knik Glacier, across the face of Knik Glacier and along the north side of Knik Glacier to the Unit 6 boundary; Unit 14B: that portion of Unit 14 north of Unit 14A.

Additional Refuge and Habitat areas in Units 14A and 14B:

2 Susitna Flats Game Refuge: has restrictions regarding use of motorized vehicles and aircraft (for details, see refuge General Permit requirements at http://refuges.adfq.alaska.gov or call (907) 861-3200, (907) 861-2112): a) Refuge Lands: the use off-road vehicles are prohibited except that those weighing less than 1,000 lbs. GVW (including ATVs and snow machines) may be used on refuge lands Nov 9 - Mar 31 provided there is at least a 12-inch snow cover and sufficient ground frost to prevent penetration of or disturbance to the soil surface or plant roots. If operating on frozen waterways the ice cover must be of sufficient thickness to support the weight-bearing load of the off-road vehicle. If operating on the Enstar Gas Pipeline right-of-way, or the marked trails to Figure Eight Lake or Flat Horn Lake, the 12-inch snow cover requirement is waived but there must be sufficient ground frost to prevent penetration of or disturbance to the soil surface or plant roots. b) Aircraft: Landing is prohibited Apr 1 – May 15 in the High Density Spring Waterfowl Staging Area (defined roughly as the coastal marsh seaward of the forested bluff edge).

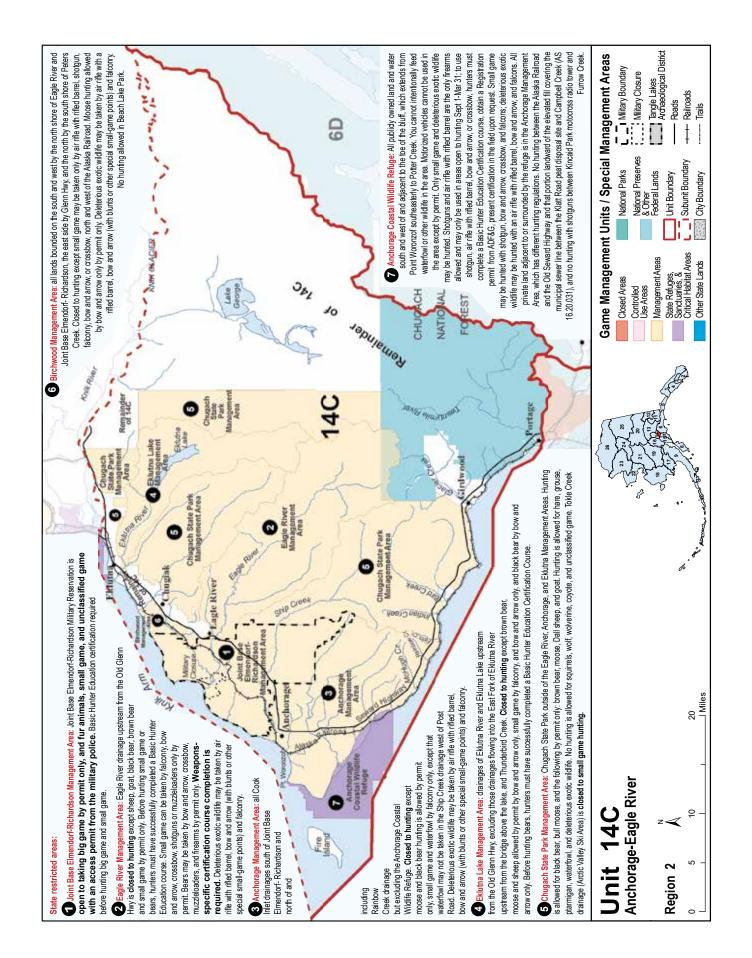
4 Goose Bay State Game Refuge: the use of off-road vehicles (including snow machines and ATVs) is prohibited except that the use of vehicles off-road weighing less than 1,000 lbs GVW can be used on all refuge lands from Nov 9 – Mar 31 only when there is at least a 12-inch snow cover and sufficient ground frost to prevent penetration of or disturbance to the soil surface or plant roots. If operating on frozen waterways the ice cover must be of sufficient thickness to support the weight-bearing load of the off-road vehicle. For details, see refuge General Permit requirements at http://refuges.adfg. <u>alaska.gov</u> or call (907) 861-3200, (907) 861-2112.

6 Willow Mountain Critical Habitat Area: the use of off-road vehicles (including snow machines and ATVs) is prohibited except that the use of vehicles off-road weighing less than 1,000 lbs GVW can be used a) year-round on designated trail, and b) on all refuge lands from Dec 1 – Mar 31 only when there is at least a 12-inch snow cover and sufficient ground frost to prevent penetration of or disturbance to the soil surface or plant roots. If operating on frozen waterways the ice cover must be of sufficient thickness to support the weight-bearing load of the off-road vehicle. For details, see refuge General Permit guiroments at http://refuges.adfg.alaska.gov.or.call (007) 861 3200 (007) 861 3212

requii	requirements at http://refuges.adtg.alaska.gov or call (907) 861-3200, (907) 861-2112.											
OPE	N TO:	R = RESID	DENTS	ONLY	В	= RESIDENTS AND NONRESIDENTS	N	= NON	RESIDENTS ONLY			
OPEN TO:	UNIT/ AREA			BAG LIMIT ANI	D SP	ECIAL INSTRUCTIONS		RMIT/ NT #*	SEASON			
Bla	• See pgs. 24-27 for bear information and salvage requirements. • Evidence of sex must remain naturally attached as required.											
В	B 14A 14B Three bears HT											
	•Nonresident hunters must be accompanied by a guide, see pg. 10. •See pgs. 24-27 for additional bear hunting information. •Evidence of sex must remain naturally attached to the hide.											
В	14A	One bear ev	ery reg	gulatory year					Sept 1-June 30			
В	14B	One bear ev	ery reg	gulatory year					Aug 10-June 30			
Ca	ribou	•In bag lin	nit, "co	aribou" means an	anin	nal of either sex.						
В	14A 14B	One caribo	u by pe	ermit			DC	C590	Aug 10-Sept 20 Dec 1-Mar 15			
Go	at	Nonresident hui All goat hunters	nters n s are re	nust be accompan	ied by	king of males is encouraged. v a guide, see pg. 10. complete the online Mountain Goat Identificatio <u>unt.alaska.gov</u> .	on quiz	z prior te	o hunting, proof of			
В	14A	south and east of the		One goat by pe	rmit			9890 9891	Sept 1-Sept 30			
	ITA	Matanuska I				9890 9891	may be announced					
В	14A 14B	remainder		no open season								

OPE	N TO:	R = RESI	DENTS ONLY B = RESIDENTS AND NONRESIDENTS	N = NON	RESIDENTS ONLY						
OPEN TO:	UNIT/ AREA		BAG LIMIT AND SPECIAL INSTRUCTIONS	PERMIT/ HUNT #*	SEASON						
Мо	ose	In bag limit,In all huntsNonresident	50-inch antlers, and brow tines are defined on pgs. 30-31. "moose" means an animal of either sex; "bull" means a male moose. limited to one sex, evidence of sex must remain naturally attached to the mean moose hunters are required to successfully complete a Nonresident Moose Horoof of completion is required in the field, see pg. 31.		tion course prior						
			ess moose by permit	DM400- DM410, YM412	Aven 25 Comt 25						
R		One bull by	permit	DM470- DM480, YM482	Aug 25-Sept 25						
		One antierl	ess moose by permit	DM413	Nov 1-Nov 30						
	14A	One antierl	ess moose by permit	DM414	Dec 1-Dec 25						
		available onl	by bow and arrow, crossbow, or shotgun only by permit. Applications ine only, Oct 1-31 at hunt.alaska.gov ; season may be announced; Basic ation required.	AM415	may be announced						
В		on at least on	th spike-fork antlers or 50-inch antlers or antlers with 3 or more brow tines e side by bow and arrow only	HT	Aug 10-Aug 19						
		One bull will on at least on	th spike-fork antlers or 50-inch antlers or antlers with 3 or more brow tines e side		Aug 25-Sept 25						
R		available onl	by bow and arrow, crossbow, or shotgun only by permit. Applications ine only, Oct 1-31 at hunt.alaska.gov; season may be announced; Basic ation required.	AM415	may be announced						
В	14B		th spike-fork antlers or 50-inch antlers or antlers with 3 or more brow tines e side by bow and arrow only	HT	Aug 10-Aug 19						
		One bull wit	th spike-fork antlers or 50-inch antlers or antlers with 3 or more brow tines e side		Aug 25-Sept 25						
R		One bull by	permit	DM416							
She	еер	• Full-curl ho	hunters must be accompanied by a guide, see pg. 10. rn definition and drawings can be found on pg. 33. nust be sealed within 30 days of kill and horns must accompany meat from th	e field.							
R		south and	One ram with full-curl horn or larger by permit	DS170 DS180 DS190	Aug 10-Aug 25						
ĸ	14A	east of the Matanuska River	One fall with full-curt norn or larger by permit	DS175 DS185 DS195	Aug 26-Sept 20						
N			One ram with full-curl horn or larger every four regulatory years by	DS270	Aug 10-Aug 25						
R			One ram with full-curl horn or larger. Youth hunt only	DS285	Aug 26-Sept 20						
N	14A	remainder	One ram with full-curl horn or larger every four regulatory years. Youth hunt only	HT	Aug 1-Aug 5						
R	14B		One ram with full-curl horn or larger	111	Aug 10 Cant 00						
N			One ram with full-curl horn or larger every four regulatory years		Aug 10-Sept 20						
Wo	lf ·	lides must be s	ealed within 30 days of kill.								
В	14A 14B	Five wolves	3		Aug 10-Apr 30						
Wo	lver	ine •Hide	es must be sealed within 30 days of kill.								
В	14A 14B	One wolver	ine		Sept 1-Jan 31						
		umbers starting with "A"= Targeted "D or Y" = Drawing "HT" = Harvest ticket "R" = Registration "T" = Tier II. See pages 14-15									

^{*}Hunt numbers starting with "A"= Targeted, "D or Y" = Drawing, "HT" = Harvest ticket, "R" = Registration, "T" = Tier II. See pages 14-15.



Unit 14C Anchorage-Eagle River

Back Bear See pgs. 24-27 for bear information and salvage requirements.	14C: That p	at portion of Unit 14	4 south of Unit 14A	Α.				
Black Bear See pgs. 24-27 for bear information and salvage requirements. Lower Cagle River Valley Department and salvage requirements. Lower Lower B 14C Eagle River Valley Department and salvage requirements. Lower Cagle River Valley Department available online at hunt.alaska.gov or in person in Anchorage and Palmer RL450 Eagle River Valley Department available online at hunt.alaska.gov or in person in Anchorage and Palmer Beginning Aug 1 B 14C a portion of Joint Base Elmendorf-Richardson One bear by shortgun only by permit DL455 Selmendorf-Richardson One bear by bow and arrow, shotgun or muzzleloader only by permit DL457 B 14C McHugh Creek One bear by bow and arrow, shotgun or muzzleloader only by permit DL457 B 14C Remainder of Eagle River, remainder of Joint Base Elmendorf-Richardson, Birchwood, and Anchorage Management Areas, excluding McHugh Creek B 14C Eklutna Lake Management Area One bear by bow and arrow only HT in the Indiana Department of Department Area One bear Department One Dear Departm	EN TO:	: R = RESID	ENTS ONLY	В	= RESIDENTS AND NONRESIDENTS	N	= NON	RESIDENTS ONLY
B 14C Eagle River on the bear by bow and arrow, crossbow, or muzzleloader only by permit available online at hunt.alaska.gov or in person in Anchorage and Palmer beginning Aug 1 B 14C Eagle River Valley Done bear by permit available online at hunt.alaska.gov or in person in Anchorage and Palmer beginning Aug 1 B 14C Eagle River Valley One bear by permit available online at hunt.alaska.gov or in person in Anchorage and Palmer beginning Aug 1 B 14C Elimendorf-Richardson Done bear by shotgun only by permit DL455 B 14C McHugh Creek One bear by bow and arrow, shotgun or muzzleloader only by permit DL457 DL457 DL457 DL458 B 14C Eklutna Lake Management Area One bear ly bow and arrow only HT in the series of Anchorage Management Area One bear hunting information. Grizzly Bear Evidence of sex must remain naturally attached to the hide. B 14C Chugach State Park within One bear wangement Area arrow only by permit B 14C Chugach State Park within One bear every regulatory year by bow and Eklutna Lake Management Area and that portion of Anchorage, Eklutna Lake and Eagle River Management Area and that portion of Eagle River Management Area and that portion of Anchorage, Eklutna Lake and Eagle River Management Area and that portion of Chugach State Park Minth Area arow only by permit B 14C Chugach State Park within One bear every regulatory year by bow and arrow, shotgun or muzzleloader only by permit B 14C Chugach State Park Mgmt. Area and that portion of One bear every regulatory year by bow and arrow, shotgun or muzzleloader only by permit on the competion must be accompanied by a guide, see pg. 10. 14C McHugh Creek One bear every regulatory year by bow and arrow, shotgun or muzzleloader only by permit on the competion must be carried in the field, see hunt alaska gov DR477 DR6852 DG853 DG8532 DG8534 DG8532 DG8534 DG904 by bow and arrow only by permit available online at hunt. alaska gov or in person in Anchorage, Palmer, and Soldotna beginning RG878			BAG LIM	IIT AND SP	PECIAL INSTRUCTIONS			SEASON
B 14C Eagle River Valley Done bear by permit available online at hunt alaska gov or in person in Anchorage and Palmer B 14C Eagle River Valley Done bear by permit available online at hunt alaska gov or in person in Anchorage and Palmer beginning Aug 1 B 14C a portion of Joint Base Elmendorf-Richardsson on bear by shotgun only by permit B 14C McHugh Creek Done bear by bow and arrow, shotgun or muzzleloader only by permit DL457 B 14C Eklutna Lake Management Area one bear by bow and arrow only B 14C Eklutna Lake Management Area one bear by bow and arrow only B 14C Chugach State Park Management Area one bear by a guide, see pg. 10. See pgs. 24-27 for additional bear hunting information. Grizzly Bear Evidence of sex must remain naturally attached to the hide. B 14C Chugach State Park within Eklutna Lake Management Area and birchwood Mgmt. Areas, remainder of Anchorage, Eklutna Lake and Eagle River Management Area arrow only by permit B 14C Chugach State Park within Chugach State Park Management Area arrow only by permit B 14C Chugach State Park within One bear every regulatory year by bow and Eklutna Lake Management Area above loicle Creek year by permit B 14C Chugach State Park Mgmt. Area and that portion of Eagle River Management Area above loicle Creek B 14C Chugach State Park Mgmt. Area and that portion of Cone bear every regulatory year by bow and arrow, shotgun or muzdeloader only by permit B 14C McHugh Creek One bear every regulatory year by bow and arrow, shotgun or muzdeloader only by permit B 14C East fork of Eklutna River, Eagle River, Bird Creek, and Glacier Creek One goat by bow and arrow only by permit available online at hunt. alaska gov or in person in Anchorage, Palmer, and Soldotna beginning RA450 SCA STATUS AND ANCHORAGE ANCHORAG	ack Be	RD3F '	_		e 1			
B 14C Eagle River Valley Anchorage and Palmer beginning Aug I Anchorage and Palmer beginning Aug I One bear by shotgun only by permit DL455 B 14C McHugh Creek One bear by shotgun or muzzleloader only by permit DL457 DL455 B 14C Richardson Creek B 14C Remainder of Eagle River, remainder of Joint Base Elmendorf-Richardson, Birchwood, and Anchorage Management Areas, excluding McHugh Creek B 14C Eklutna Lake Management Area One bear by bow and arrow only B 14C Chugach State Park Management Area One bear by bow and arrow only HT 1 B 14C remainder One bear B 14C remainder One bear Nonresident hunters must be accompanied by a guide, see pg. 10. See pgs. 24-27 for additional bear hunting information. Grizzly Bear Evidence of sex must remain naturally attached to the hide. B 14C Chugach State Park within Eklutna Lake Management Area and Eagle River Management Areas, remainder of Anchorage, Eklutna Lake and Eagle River Management Area arrow only by permit B 14C Chugach State Park within Eklutna Lake Management Area above Icicle Creek Permit State Park Mgmt. Area and that portion of Eagle River Management Area above Icicle Creek Permit State Park Mgmt. Area and that portion of Eagle River Management Area above Icicle Creek Permit Permit State Park Mgmt. Area and that portion of Cone bear every regulatory year by bow and arrow, shotgun or muzzleloader only by permit DB470 State Park Mgmt. Area and that portion of Cone bear every regulatory year by bow and arrow, shotgun or drainage muzzleloader only by permit DB477 muzzleloader only by permit DB488	14C	Eagle River	available onlin	ne at <u>hunt.ala</u>		RL	₋ 450	Sept 1-May 31
B 14C McHugh Creek One bear by bow and arrow, shotgun or muzzleloader only by permit DL457 B 14C McHugh Creek One bear by bow and arrow, shotgun or muzzleloader only by permit DL457 B 14C Final Date of Eagle River, remainder of Joint Base Elmendorf-Richardson, Birchwood, and Anchorage Management Areas, excluding McHugh Creek B 14C Chugach State Park Management Area One bear Whom and arrow only HT 15 B 14C Chugach State Park Management Area One bear White One bear HT 15 B 14C Premainder One bear HT 15 B 14C See pgs. 24-27 for additional bear hunting information. Grizzly Bear Evidence of sex must remain naturally attached to the hide. B 14C Chugach State Park within Eklutna Lake And Eagle River Management Areas B 14C Chugach State Park within Eklutna Lake Management Area and that portion of Pagle River Management Area and that portion of Pagle River Management Area and that portion of Pagle River Management Area above Icicle Creek drainage One bear every regulatory year by bow and arrow, shotgun or muzzleloader only by permit DB470 B 14C McHugh Creek One bear every regulatory year by bow and arrow, shotgun or muzzleloader only by permit DB477 B 14C Remainder One bear every regulatory year by bow and arrow, shotgun or muzzleloader only by permit DB477 B 14C Remainder One bear every regulatory year by bow and arrow, shotgun or muzzleloader only by permit DB477 B 14C Remainder One bear every regulatory year by bow and arrow only by permit DB477 B 14C Remainder One bear every regulatory year by bow and arrow only by permit DB477 B 14C Bast fork of Eklutna River, Eagle One goat by pow and arrow only by permit DG858 One goat by bow and arrow only by permit available online at hunt. alaska goo or in person in Anchorage, Palmer, and Soldotna beginning RG878	14C	Eagle River				RL	_460	Sept 1-June 15
B 14C Creek One Bear by bow and arrow, shotgun or muzzletoader only by permit B 14C remainder of Eagle River, remainder of Joint Base Elmendorf-Richardson, Birchwood, and Anchorage Management Areas, excluding McHugh Creek B 14C Eklutna Lake Management Area One bear by bow and arrow only HT B 14C Chugach State Park Management Area One bear B 14C remainder One bear Nonresident hunters must be accompanied by a guide, see pg. 10. See pgs. 24-27 for additional bear hunting information. Grizzly Bear Evidence of sex must remain naturally attached to the hide. B 14C Chugach State Park within One bear every regulatory year by bow and Eklutna Lake Management Area and that portion of Eagle River Management Area above Icicle Creek drainage B 14C Chugach State Park Mgmt. Area and that portion of Eagle River Management Area above Icicle Creek or muzzleloader only by permit B 14C McHugh Creek One bear every regulatory year by bow and arrow, shotgun or muzzleloader only by permit B 14C remainder One bear every regulatory year by bow and arrow, shotgun or muzzleloader only by permit B 14C remainder One bear every regulatory year by bow and arrow, shotgun or muzzleloader only by permit B 14C remainder One bear every regulatory year by bow and arrow, shotgun or muzzleloader only by permit B 14C remainder One bear every regulatory year by bow and arrow, shotgun or muzzleloader only by permit B 14C remainder One bear every regulatory year by bow and arrow, shotgun or muzzleloader only by permit B 14C remainder One bear every regulatory year by bow and arrow, shotgun or muzzleloader only by permit DB477 B 14C resk of felduta River, Eagle One goat by bow and arrow only by permit available online at hunt. alaska.gov or in person in Anchorage, Palmer, and Soldotna beginning DR6852-DR688				DL	_455	Sept 1-June 15		
B 14C Eklutna Lake Management Area One bear by bow and arrow only HT 15 B 14C Chugach State Park Management Area One bear by bow and arrow only HT 15 B 14C Chugach State Park Management Area One bear HT 16 B 14C remainder One bear HT 17 B 14C remainder One bear Prichardson, and Birchwood Mgmt. Areas, remainder of Anchorage, Eklutna Lake and Eagle River Management Area One bear every regulatory year by bow and Eklutna Lake Management Area Area One bear every regulatory year by bow and Eklutna Lake Management Area above Icicle Creek One bear every regulatory year by bow and arrow, shotgun or muzzleloader only by permit DB477 B 14C McHugh Creek One bear every regulatory year by bow and arrow, shotgun or muzzleloader only by permit DB477 B 14C remainder One bear every regulatory year by bow and arrow, shotgun or muzzleloader only by permit DB477 B 14C remainder One bear every regulatory year - Taking of nannies with kids is prohibited. Taking of males is encouraged. - Nonresident hunters must be accompanied by a guide, see pg. 10. - All goat hunters are required to successfully complete the online Mountain Goat Identification quiz prior to have completion must be carried in the field, see hunt alaska.gov. One goat by bow and arrow only by permit available online at hunt. alaska.gov or in person in Anchorage, Palmer, and Soldotna beginning RG878	14(- ()r	ne bear by bow	DL	_457	Oct 1-Oct 31		
B 14C Chugach State Park Management Area One bear HT no Sec Page 14-27 for additional bear hunting information. Grizzly Bear • Nonresident hunters must be accompanied by a guide, see pg. 10. • See pgs. 24-27 for additional bear hunting information. Grizzly Bear • Evidence of sex must remain naturally attached to the hide. B 14C Joint Base Elmendorf-Richardson, and Birchwood Mgmt. Areas, remainder of Anchorage, Eklutna Lake and Eagle River Management Areas B 14C Chugach State Park within One bear every regulatory year by bow and Eklutna Lake Management Area arrow only by permit Chugach State Park Mgmt. Area and that portion of Eagle River Management Area above Icicle Creek Vear by permit B 14C MCHugh Creek drainage One bear every regulatory year by bow and arrow, shotgun or muzzleloader only by permit B 14C remainder One bear every regulatory year by bow and arrow, shotgun or muzzleloader only by permit - Taking of nanies with kids is prohibited. Taking of males is encouraged. Nonresident hunters must be accompanied by a guide, see pg. 10. All goat hunters are required to successfully complete the online Mountain Goat Identification quiz prior to he completion must be carried in the field, see hunt.alaska.gov B 14C East fork of Eklutna River, Eagle River, Bird Creek, and Glacier Creek One goat by bow and arrow only by permit available online at hunt. alaska.gov or in person in Anchorage, Palmer, and Soldotna beginning RG878								no open season
Brown/ Grizzly Bear • Nonresident hunters must be accompanied by a guide, see pg. 10. • See pgs. 24-27 for additional bear hunting information. Grizzly Bear • Evidence of sex must remain naturally attached to the hide. B 14C Joint Base Elmendorf-Richardson, and Birchwood Mgmt. Areas, remainder of Anchorage, Eklutna Lake and Eagle River Management Areas B 14C Chugach State Park within Eklutna Lake Management Area arrow only by permit Chugach State Park Mgmt. Area and that portion of Eagle River Management Area above Icicle Creek year by bow and arrow, shotgun or muzzleloader only by permit B 14C McHugh Creek drainage One bear every regulatory year by bow and arrow, shotgun or muzzleloader only by permit B 14C remainder One bear every regulatory year by bow and arrow, shotgun or muzzleloader only by permit - Taking of nannies with kids is prohibited. Taking of males is encouraged. - Nonresident hunters must be accompanied by a guide, see pg. 10. - All goat hunters are required to successfully complete the online Mountain Goat Identification quiz prior to he completion must be carried in the field, see hunt. Alaska.gov. B 14C East fork of Eklutna River, Eagle River, Bird Creek, and Glacier Creek One goat by permit available online at hunt. alaska.gov or in person in Anchorage, Palmer, and Soldotna beginning RG878	14C	Eklutna Lake	<i>Management</i>	Area One	bear by bow and arrow only	ŀ	I T	Sept 1-May 31
Brown/ Grizzly Bear *Nonresident hunters must be accompanied by a guide, see pg. 10. *See pgs. 24-27 for additional bear hunting information. *Evidence of sex must remain naturally attached to the hide. B 14C Joint Base Elmendorf-Richardson, and Birchwood Mgmt. Areas, remainder of Anchorage, Eklutna Lake and Eagle River Management Areas B 14C Chugach State Park within Eklutna Lake Management Area and that portion of Eagle River Management Area above lcicle Creek Pague ar by bow and Arrow, shotgun or muzzleloader only by permit B 14C McHugh Creek drainage One bear every regulatory year by bow and arrow, shotgun or muzzleloader only by permit B 14C Taking of nannies with kids is prohibited. Taking of males is encouraged. *Nonresident hunters must be accompanied by a guide, see pg. 10. *All goat hunters are required to successfully complete the online Mountain Goat Identification quiz prior to he completion must be carried in the field, see hunt alaska.gov. One goat by bow and arrow only by permit available online at hunt. alaska.gov or in person in Anchorage, Palmer, and Soldotna beginning *RG878 Roat *Roat	14C	Chugach Sta	ate Park Manag	gement Area	a One bear	ŀ	HT	Sept 1-May 31
See pgs. 24-27 for additional bear hunting information. • Evidence of sex must remain naturally attached to the hide. B 14C Joint Base Elmendorf-Richardson, and Birchwood Mgmt. Areas, remainder of Anchorage, Eklutna Lake and Eagle River Management Areas B 14C Chugach State Park within Eklutna Lake Management Area arrow only by permit Chugach State Park Mgmt. Area and that portion of Eagle River Management Area above Icicle Creek Chugach State Park Mgmt. Area and that portion of Eagle River Management Area above Icicle Creek Chugach State Park Mgmt. Area and that portion of Eagle River Management Area above Icicle Creek Chugach State Park Mgmt. Area and that portion of Eagle River Management Area above Icicle Creek Chugach State Park Mgmt. Area and that portion of Eagle River Management Area above Icicle Creek DB470 DB470 DB471 B 14C remainder One bear every regulatory year by bow and arrow, shotgun or muzzleloader only by permit B 14C remainder One bear every regulatory year - Taking of nannies with kids is prohibited. Taking of males is encouraged. - Nonresident hunters must be accompanied by a guide, see pg. 10. - All goat hunters are required to successfully complete the online Mountain Goat Identification quiz prior to he completion must be carried in the field, see hunt.alaska.gov. B 14C East fork of Eklutna River, Eagle River, Bird Creek, and Glacier Creek One goat by bow and arrow only by permit available online at hunt. alaska.gov or in person in Anchorage, Palmer, and Soldotna beginning RG878	14C	: remainder	One bear			H	HT.	no closed season
B 14C Chugach State Park within Eklutna Lake Management Area and Eagle River Management Areas Done bear every regulatory year by bow and arrow only by permit Chugach State Park Mgmt. Area and that portion of Eagle River Management Area above Icicle Creek McHugh Creek drainage McHugh Creek drainage One bear every regulatory year by bow and arrow, shotgun or muzzleloader only by permit DB470 DB470 DB470 DB470 DB470 DB477 DB477 DB477 DB477 DB476 DB477 DB477 DB477 DB478 DB478 DB478 DB478 DB479 DB479 DB479 DB479 DB479 DB470 D	izzly	y Bear •Se	ee pgs. 24-27 for vidence of sex mi	r additional b ust remain n	pear hunting information. aturally attached to the hide.			
B 14C Chugach State Park within Eklutna Lake Management Area arrow only by permit B 14C Chugach State Park Mgmt. Area and that portion of Eagle River Management Area above Icicle Creek year by permit B 14C McHugh Creek drainage One bear every regulatory year by bow and arrow, shotgun or muzzleloader only by permit B 14C remainder One bear every regulatory year - Taking of nannies with kids is prohibited. Taking of males is encouraged. - Nonresident hunters must be accompanied by a guide, see pg. 10. - All goat hunters are required to successfully complete the online Mountain Goat Identification quiz prior to he completion must be carried in the field, see hunt alaska.gov. B 14C East fork of Eklutna River, Eagle River, Bird Creek, and Glacier Creek One goat by bow and arrow only by permit available online at hunt. - All goat hunters are required to successfully complete the online Mountain Goat Identification quiz prior to he completion must be carried in the field, see hunt alaska.gov. - One goat by permit One goat by permit available online at hunt. - All goat hunters are required to successfully complete the online at hunt. - All goat hunters are required to successfully complete the online at hunt. - All goat hunters are required to successfully complete the online at hunt. - All goat hunters are required to successfully complete the online at hunt. - All goat hunters are required to successfully complete the online at hunt. - All goat hunters are required to successfully complete the online at hunt. - All goat hunters are required to successfully complete the online at hunt. - All goat hunters are required to successfully complete the online at hunt. - All goat hunters are required to successfully complete the online at hunt. - All goat hunters are required to successfully complete the online at hunt. - All goat hunters are required to successfully complete the online at hunt. - All goat hunters are required to successfully complete the online at hunt. - All goat hunters are required t								no open season
B 14C Eagle River Management Area above Icicle Creek year by permit B 14C McHugh Creek drainage One bear every regulatory year by bow and arrow, shotgun or muzzleloader only by permit B 14C remainder One bear every regulatory year - Taking of nannies with kids is prohibited. Taking of males is encouraged. - Nonresident hunters must be accompanied by a guide, see pg. 10. - All goat hunters are required to successfully complete the online Mountain Goat Identification quiz prior to he completion must be carried in the field, see hunt.alaska.gov. B 14C East fork of Eklutna River, Eagle River, Bird Creek, and Glacier Creek One goat by permit available online at hunt. - alaska.gov or in person in Anchorage, Palmer, and Soldotna beginning RG878	140	. Chugach Sta	ate Park within	One	bear every regulatory year by bow and	DE	3468	Sept 1-May 31
B 14C drainage muzzleloader only by permit B 14C remainder One bear every regulatory year - Taking of nannies with kids is prohibited. Taking of males is encouraged. - Nonresident hunters must be accompanied by a guide, see pg. 10. - All goat hunters are required to successfully complete the online Mountain Goat Identification quiz prior to he completion must be carried in the field, see hunt.alaska.gov. B 14C East fork of Eklutna River, Eagle River, Bird Creek, and Glacier Creek One goat by permit One goat by permit available online at hunt. alaska.gov or in person in Anchorage, Palmer, and Soldotna beginning RG878						DE	3470	Sept 1-May 31
• Taking of nannies with kids is prohibited. Taking of males is encouraged. • Nonresident hunters must be accompanied by a guide, see pg. 10. • All goat hunters are required to successfully complete the online Mountain Goat Identification quiz prior to he completion must be carried in the field, see hunt.alaska.gov. B 14C East fork of Eklutna River, Eagle River, Bird Creek, and Glacier Creek One goat by permit One goat by permit available online at hunt. alaska.gov or in person in Anchorage, Palmer, and Soldotna beginning RG878	140					DE	3477	Oct 1-Oct 31
*Nonresident hunters must be accompanied by a guide, see pg. 10. *All goat hunters are required to successfully complete the online Mountain Goat Identification quiz prior to he completion must be carried in the field, see hunt.alaska.gov. B 14C East fork of Eklutna River, Eagle River, Bird Creek, and Glacier Creek One goat by permit One goat by permit available online at hunt. alaska.gov or in person in Anchorage, Palmer, and Soldotna beginning RG878	14C	remainder	One bear every	y regulatory	year			Sept 1-Jun 15
B	oat .	• Nonresident hunders • All goat hunters	nters must be acc s are required to	ccompanied by successfully	ny a guide, see pg. 10. c complete the online Mountain Goat Identificati	on qui:	z prior t	to hunting, proof of
B <u>alaska.gov</u> or in person in Anchorage, Palmer, and Soldotna beginning RG878					One goat by permit			Sept 1-Oct 15
· ·			<u>alaska.gov</u> or i			RO	9878	Aug 16-Aug 31
R 14C Twentymile River One goat by permit available online at hunt.alaska.gov or in person in Anchorage, Palmer, and Soldotna beginning Aug 1 RG888						-		Sept 1-Oct 15
R One goat by permit available online at <u>hunt.alaska.gov</u> or in person in Anchorage, Palmer, and Soldotna. Season may be announced Nov 1-Nov 15			Anchorage, Pa		RO	9862	may be announced	

^{*}Hunt numbers starting with "D" = Drawing, "HT" = Harvest ticket, "R" = Registration, "T" = Tier II. See pages 14-15.

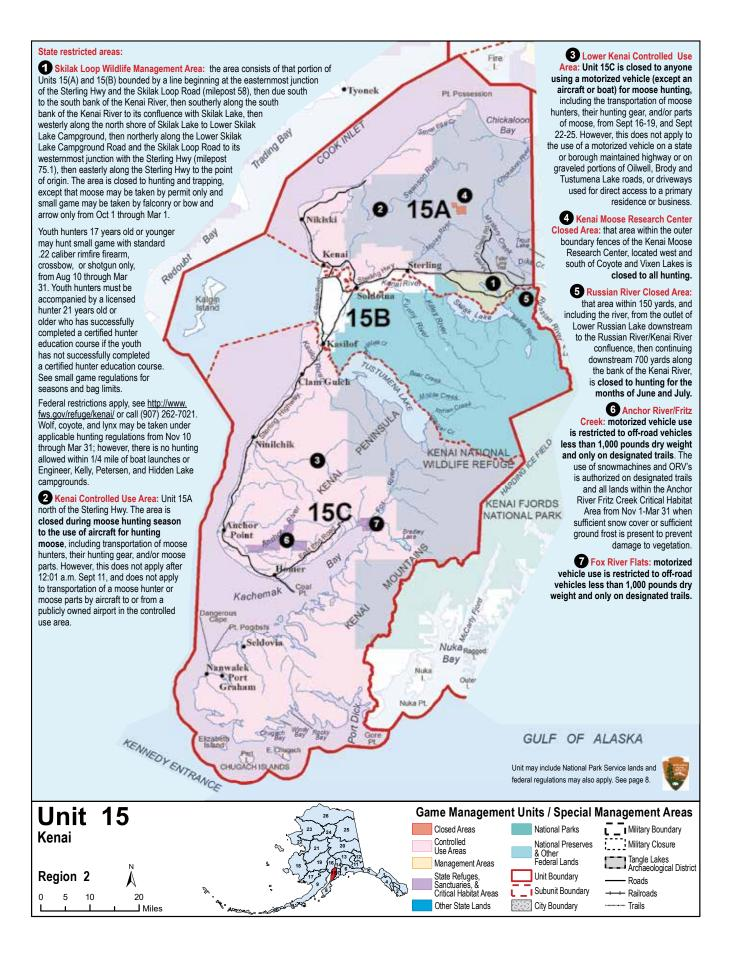
OPE	N TO:	R = RE	SIDENTS ON	Y B = RESIDENTS AND NONRESIDENTS	N = NON	RESIDENTS ONLY						
OPEN TO:	UNIT/ AREA		ВА	S LIMIT AND SPECIAL INSTRUCTIONS	PERMIT/ HUNT #*	SEASON						
Go	at co	ontinued										
В				y bow and arrow only by permit available online at <u>hunt.ala.</u> son in Anchorage, Palmer, and Soldotna beginning July 18	ska. RG879	Aug 16-Aug 31						
R	14C	Lake George	_	y permit available online at <u>hunt.alaska.gov</u> or in person in Palmer, and Soldotna beginning Aug 1	RG869	Sept 1-Oct 15						
N			One goat	y permit	DG889							
R				y permit available online at <u>hunt.alaska.gov</u> or in person in Palmer, and Soldotna. Season may be announced Nov 1-Nov	15. RG864	may be announced						
В	14C	remaindei	r (excluding	all areas listed above)	1	no open season						
Мо	 In bag limit, "moose" means an animal of either sex; "bull" means a male moose. Spike-fork, 50-inch antlers, and brow tines are defined on pgs 30-31. In all hunts limited to one sex, evidence of sex must remain naturally attached to the meat. Nonresident moose hunters are required to successfully complete a Nonresident Moose Hunter Orientation course prior to hunting, proof of completion is required in the field, see pg. 31. 											
В	14C			ent Area One bull by bow and arrow only by permit	DM448	Sept 1-Sept 30						
				noose by muzzleloader only by permit	DM421							
			One I	ull by muzzleloader only by permit	DM422	Sept 1-Nov 15 Dec 15-Jan 15						
		Joint Base	Olle	ntlerless moose by muzzleloader only by permit	DM423	Dec 15-5an 15						
В	14C	Elmendon Richardso	One	ull by bow and arrow only by permit	DM424	Sept 1-Nov 15						
	140	Managem Area		noose by bow and arrow only by permit	DM426 DM427	Dec 15-Jan 15						
			One I	ull by bow and arrow only by permit	DM428	Sept 1-Sept 30						
			One I	ull by bow and arrow only by permit	DM430	Oct 15-Nov 15						
В	14C	Managem	State Park ent Area (e k drainage)	One bull with spike-fork antlers or 50-inch antler antlers with 3 or more brow tines on at least one s		Sept 1-Sept 30						
		Ship Cree	k drainage	One bull by permit	DM446	Sept 1-Sept 15						
		above Joi		One buil by permit	DM447	Sept 16-Sept 30						
В	14C	Base Elmo Richardso Managem	on	One bull by permit online at <u>hunt.alaska.gov</u> or in person in Anchorage beginning Oct 9. Number of permits to be announced.	RM435	Oct 25-Nov 30						
R	14C	Anchorage Managem		<mark>one antlerless moose by shotgun or muzzleloader only</mark> by ermit	DM466 DM467	Nov 1-Nov 30						
В	14C	Eagle Riv	er Managei	ent Area		no open season						
В	14C	Eklutna La Managem Area		ull by bow and arrow only by permit online at <u>hunt.alaska.g</u> erson available in Anchorage, Palmer, and Soldotna beginnin		Sept 1-Oct 20						
В	4.46	Twentymi		ne bull by permit	DM210	Aug 20-Sept 30						
R	14C	drainage		ne antlerless moose by permit	DM211	Aug 20-Oct 10						
R	14C		ern portion on onder of 14C	One bull by bow and arrow only by permit	DM444	Oct 20-Nov 15						
R	14C		r and Hunte ters Creek	One antlerless moose by permit	DM441 DM443	Sont 1 Sont 20						
В	140	and Little Creek dra		One bull with spike-fork antlers or 50-inch antlers or ant with 3 or more brow tines on at least one side	lers HT	Sept 1-Sept 30						
В	14C	remaindei	more bro	with spike-fork antlers or 50-inch antlers or antlers with 3 or tines on at least one side by bow and arrow only	. НТ	Aug 22-Aug 29						
	140	remainuel	One bul	with spike-fork antlers or 50-inch antlers or antlers with 3 or tines on at least one side	. 111	Sept 1-Sept 30						

^{*}Hunt numbers starting with "D" = Drawing, "HT" = Harvest ticket, "R" = Registration, "T" = Tier II. See pages 14-15.

OPE	N TO:	R	= RESIDENTS ONLY	В	= RESIDENTS AND NONR	ESIDENTS	N	= NON	RESIDENTS ONLY		
OPEN TO:	UNIT/ AREA		BAG LIMIT A	ND S	SPECIAL INSTRUCTION	ıs		RMIT/ NT #*	SEASON		
Sh	eep	• See	resident hunters must be acc definition of full-curl horn a n horns must be sealed withi	nd dr	awings on pg. 33.		ield.				
					DS DS	6124 6130 6134 6136	Aug 10-Aug 22				
							DS	3123	Aug 10-Sept 30		
R		One	ram with full-curl horn or i		DS	5125 5131 5137	Aug 23-Sept 4				
	14C								Sept 5-Sept 17		
	140		DS030 DS236					Aug 10-Aug 22			
N		One	One ram with full-curl horn or larger every four regulatory years by permit		rs by permit	DS	S231 S233 S237	Aug 23-Sept 4			
								S232 S238	Sept 5-Sept 17		
R		One	rom by how and amon only		. ownsit		DS	3141	Sept 1-Sept 30		
K		Offe	ram by bow and arrow onl	y	ermii		DS	\$140	Oct 1-Oct 10		
N		One	ram by bow and arrow onl	v ever	v four regulatory years by	nermit	DS	3241	Sept 1-Sept 30		
			- and of oon and arrow one	,	, jour regulatory years by	p 4. 11111	DS	3240	Oct 1-Oct 10		
Wo	olf ·	Hides	must be sealed within 30 da	ys of	kill.						
В	14C	rema	ainder (outside of special i	mana	gement areas)	Five wolves			Aug 10-Apr 30		
Wo	Wolverine • Hides must be sealed within 30 days of kill.										
В	14C	rema	ainder (outside of special i	mana	gement areas)	One wolverine			Sept 1-Jan 31		

*Hunt numbers starting with "D" = Drawing, "HT" = Harvest ticket, "R" = Registration, "T" = Tier II. See pages 14-15.





= NONRESIDENTS ONLY

nit 15 Kenai

Unit 15: That portion of the Kenai Peninsula and adjacent islands draining into the Gulf of Alaska, Cook Inlet, and Turnagain Arm from Gore Point to the point where longitude line 150°00' W. crosses the coastline of Chickaloon Bay in Turnagain Arm, including Kalgin Island, and including that area lying west of longitude line 150°00'W. to the mouth of the Russian River, thence southerly along the Chugach National Forest boundary to the upper end of Upper Russian Lake; and including the drainages into Upper Russian Lake west of the Chugach National Forest boundary, and all seaward waters and lands within three miles of these coastlines;

Unit 15A: that portion of Unit 15 north of the north bank of the Kenai River and the north shore of Skilak Lake;

Unit 15B: that portion of Unit 15 south of the north bank of the Kenai River and the north shore of Skilak Lake, and north of the north bank of the Kasilof River, the north shore of Tustumena Lake, Glacier Creek, and Tustumena Glacier, and Kalgin Island;

= RESIDENTS AND NONRESIDENTS

Unit 15C: the remainder of Unit 15. R

= RESIDENTS ONLY

OPEN TO:

OPEN TO:	UNIT/ AREA		В	AG LIMIT AN	ID SPECIAL IN	ISTRUCTIONS	PERMIT/ HUNT #*	SEASON					
Bla	ck B				mation and salvenaturally attach	age requirements. ned as required.							
R	15C	south of Brad Lake, and Ka			Three bears One bear		HT	no closed season					
В	15	remainder	Three I	pears			HT	no closed season					
	•Nonresident hunters must be accompanied by a guide, see pg. 10. •See pgs. 24-27 for additional bear hunting information. •Evidence of sex must remain naturally attached to the hide.												
В	person in Anchorage, Homer, Palmer, and Soldotna beginning Aug I												
Cai	ribou												
В	15B		ithin the Kenai National Vildlife Refuge Wilderness Area One caribou by permit DC608 Aug 10-Sept 20										
В	15C	north of the F	ox Riv	er and east of	f Windy Lake	One caribou by permit	DC618	Aug 10-Sept 20					
В	15	remainder			· · · · · · · · · · · · · · · · · · ·			no open season					
Go	at .1	Nonresident hun Hunters may no All goat hunters	iters mi t posses <mark>are re</mark> q	ust be accompan is more than on nuired to succes	nied by a guide, e goat registrati	on permit for Units 7 and 15 at the so the online Mountain Goat Identificati	ıme time.						
		south of the from Jakolof			permit available er of permits ava	e in Seldovia beginning June 11. uilable.	RG364	Aug 10-Oct 15					
R	15C	to Rocky Bay		One goat by	permit		DG364						
		north of the of from Port Gra Bay to Windy	aham			e in Anchorage, Palmer, Homer, and ska.gov beginning Oct 24. Hunt may	RG374	Nov 1-Nov 14 may be announced					
В		south of the divide from	July		it available in Na ber of permits av	anwalek and Port Graham beginning vailable.	RG365	Aug 10-Oct 15					
R	15C	Port Graham Bay to Windy Bay		otna or online a	nchorage, Palmer, Homer, and w beginning Oct 24. Hunt may not	RG375	Nov 1-Nov 14 may be announced						
			One go	oat by permit			DG352- DG363	Aug 10-Oct 15					
В	15		Soldotn	ne goat by permit available in Anchorage, Palmer, Homer, and oldotna or online at hunt.alaska.gov beginning Oct 24. Only select hunt reas open, number of permits to be announced.			RG352- RG363	Nov 1-Nov 14 may be announced					

^{*}Hunt numbers starting with "D" = Drawing, "HT" = Harvest ticket, "R" = Registration, "T" = Tier II. See pages 14-15.

OPE	N TO:	R	= RE	SIDENTS ONLY	B = RESI	DENTS AND NONRESIDENTS	N = NON	IRESIDENTS ONLY
OPEN TO:	UNIT/ AREA	·		BAG LIMIT	AND SPECIAL	INSTRUCTIONS	PERMIT/ HUNT #*	SEASON
Мо	ose	• Nont • Nont to hu • Spik • In bo	<u>alas</u> resid unting e, 50 ag lin	ka.gov. ent moose hunters are g, proof of completion -inch antlers, and brow nit, "moose" means an	required to succes is required in the j w tines are defined a animal of either s		unter Orienta	
В	15A	Skila	k Lo	op Wildlife Managen	nent Area			no open season
R				with 3 or more bro	w tines on at least	e side or 50-inch antlers or antlers one side by bow and arrow onl y	HT	Aug 22-Aug 29
	15A	rema	inde	r One bull with a sp with 3 or more bro		e side or 50-inch antlers or antlers one side		Sept 1-Sept 25
N							no open season	
В	15B	Kalgi Islan		One moose by permit and Palmer beginning A		n in Anchorage, Soldotna, Homer,	RM572	Aug 20-Sept 20
R				One bull by perm	it		DM508	Sept 1-Sept 25
В	15B	rema	inde	r with 3 or more bro	w tines on at least	e side or 50-inch antlers or antlers one side by bow and arrow only	HT	Aug 22-Aug 29
				with 3 or more bro		e side or 50-inch antlers or antlers one side		Sept 1-Sept 25
R	15C			t of a line from Point and between Rocky a		One bull by permit	TM549	Sept 1-Sept 30 Nov 1-Nov 30
N		pont	01 10	ind between Nocky 8	and vinlay bays			no open season
		of De	ep (g the	on from the mouth Creek easterly south bank		spike on at least one side or 50-inch with 3 or more brow tines on at least and arrow only	HT	Aug 22-Aug 29
R		55.18 south	33', V neasi	Creek to N 59° N 151° 8.155', then terly in a straight unnamed creek		spike on at least one side or 50-inch with 3 or more brow tines on at least	111	Sept 1-Sept 25
		at N	59° 5	54.342', W 151° and easterly down	One bull by per	mit	DM518 DM516	
В	15C	the se	outh iribo	bank of this stream u Lake and easterly south shore to the		moose, no person may take a calf or d by a calf, by permit	DM549	Oct 20-Nov 20
R		outles south of Fo	t of F alo x Cr	Fox Creek, then ng the west bank eek to the mouth eek, and along the	only, Oct 1-31 at	permit. Applications available online <u>hunt.alaska.gov;</u> season may be c Hunter Education required.	AM550	may be announced
N			n hig	h tide line to the		0-inch antlers or antlers with 3 or on at least one side	HT	Sept 1-Sept 25

*Hunt numbers starting with "A"= Targeted, "D" = Drawing, "HT" = Harvest ticket, "R" = Registration, "T" = Tier II. See pages 14-15.

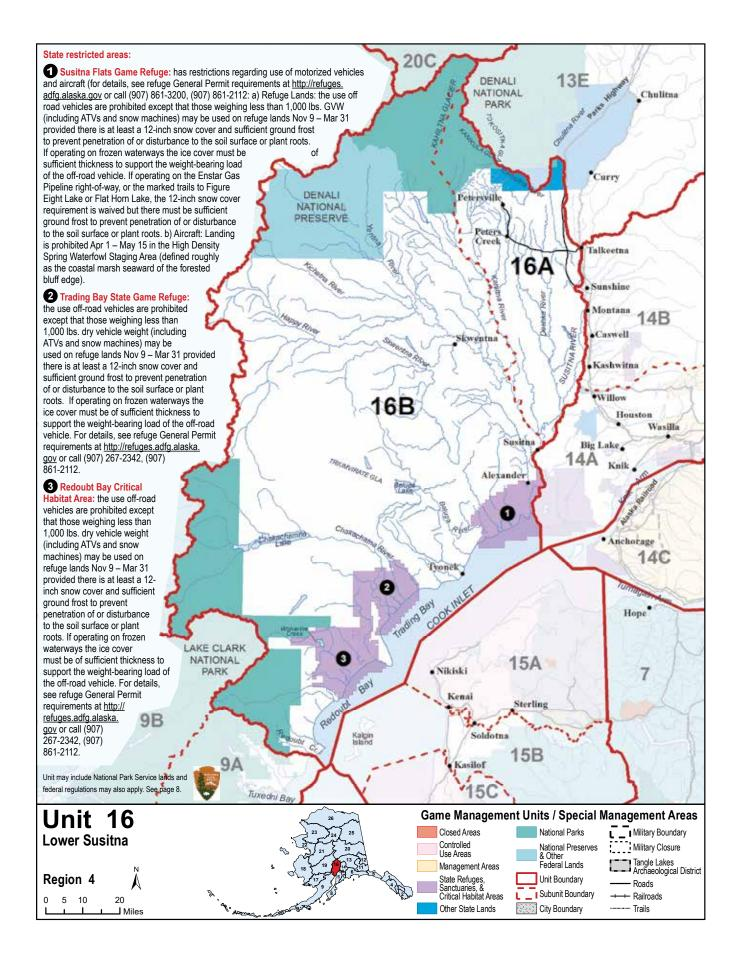
Attention all Moose Hunters in Units 7 and 15!

All hunters are required to successfully complete the Moose Hunter Orientation prior to hunting moose in Units 7 and 15. The orientation is available online at hunt.alaska.gov. You may print the certification card online or contact ADF&G at (907) 267-2257 to obtain your certification card; proof of certification must be carried in the field.

OPE	N TO:	R = RES	IDENTS ONLY	= RESIDENTS AND NONRESIDENTS	N = NON	RESIDENTS ONLY				
OPEN TO:	UNIT/ AREA		BAG LIMIT AND	SPECIAL INSTRUCTIONS	PERMIT/ HUNT #*	SEASON				
Мо	ose	continued								
				at least one side or 50-inch antlers or antlers on at least one side by bow and arrow only	HT	Aug 22-Aug 29				
			One bull with a spike on with 3 or more brow tines	at least one side or 50-inch antlers or antlers on at least one side	П					
R	15C rema	remainder	One bull by permit		DM512 DM514 DM518	Sept 1-Sept 25				
				pplications available online only, Oct 1-31 may be announced; Basic Hunter Education	AM550	may be announced				
N			One bull with 50-inch an least one side	HT	Sept 1-Sept 25					
She	еер	• Definition of	nt hunters must be accompar of full-curl horn and drawin must be sealed within 30 da							
R			er Lake trail, south of Dike a straight line from the	One ram with full-curl horn or larger by permit						
N	15A	the divide s Juneau Cre	Dike Creek, east through couth of Trout Lake to eek, west of Juneau Creek of the Sterling Hwy	One ram with full-curl horn or larger every four regulatory years by permit	DS150	Aug 10-Sept 20				
R			One ram with full-curl he	orn or larger. Youth hunt only						
N	15	remainder	One ram with full-curl he hunt only	orn or larger every four regulatory years. Youth	НТ	Aug 1-Aug 5				
R			One ram with full-curl he			Aug 10-Sept 20				
N				orn or larger every four regulatory years		1.5.5.0.000,20				
Wo	• Hides must be sealed within 30 days of kill. • No nonresident locking-tag required.									
В	B 15 Five wolves Aug 10-Apr 30									
Wo	Wolverine •Hides must be sealed within 30 days of kill.									
В	15	One wolve	rine			Sept 1-Mar 31				



Rusty and Finn Reynolds, father and son, on a Sitka black-tailed deer hunt, Prince of Wales Island



Unit 16 Lower Susitna

Unit 16: The drainages into Cook Inlet between Redoubt Creek and the Susitna River, including Redoubt Creek drainage, and the drainages on the west side of the Susitna River (including the Susitna River) upstream to its junction with the Chulitna River; the drainages into the west side of the Chulitna River (including the Chulitna River) upstream to the Tokositna River (including the Tokositna River), and drainages into the south side of the Tokositna River upstream to the base of the Tokositna Glacier, including the drainage of the Kanikula Glacier and all seaward waters and lands within three miles of these coastlines;

Unit 16A: that portion of Unit 16 east of the east bank of the Yentna River from its mouth upstream to the Kahiltna River, east of the east bank of the Kahiltna River, and east of the Kahiltna Glacier;

Unit 16B: the remainder of Unit 16.

A portion of this unit is within a predator control area; see predator control supplement for special regulations online at hunt, alaska.gov.

		s unit is within a predator control area; see predator co	- '' '	_								
	N TO:	R = RESIDENTS ONLY B = RESIDE	ENTS AND NONRESIDENTS		RESIDENTS ONLY							
OPEN TO:	UNIT/ AREA	BAG LIMIT AND SPECIAL IN	ISTRUCTIONS	PERMIT/ HUNT #*	SEASON							
Bla	• See pgs. 24-27 for bear information and salvage requirements. • Evidence of sex must remain naturally attached as required. • Same day airborne hunting of black bear in Unit 16 from Oct 1-Aug 9 is allowed, see pg. 19.											
В	16B	within one mile of the mouth of Wolverine Creek (60.80° N. lat., 152.31° W. long.)	bears	HT	Sept 15-May 31							
В	B 16 remainder Five bears HT											
Gri	•No resident locking-tag required. •Nonresident hunters must be accompanied by a guide, see pg. 10. •See pgs. 24-27 for additional bear hunting information. •Evidence of sex must remain naturally attached to the hide.											
В	16A	Two bears every regulatory year			no closed season							
В	16B	within one mile of the mouth of Wolverine Creek (60.80° N. lat., 152.31° W. long.)	bears every regulatory year		Sept 15-May 31							
В	16B	remainder Two bears every regulatory year			no closed season							
Cai	ribou	•In bag limit, "caribou" means an animal of eithe •In all hunts limited to one sex, evidence of sex m		eat.								
В	16A	One bull		HT	Aug 10-Sept 20							
В	16B	One bull		HT	Aug 10-Sept 30							
Мо	ose	 In bag limit, "moose" means an animal of either se. Spike-fork, 50-inch antlers, and brow tines are defined in all hunts limited to one sex, evidence of sex must Nonresident moose hunters are required to success, to hunting, proof of completion is required in the field. 	ned on pgs. 30-31. remain naturally attached to the meat. fully complete a Nonresident Moose H		tion course prior							
В	16A	One bull with spike-fork antlers or 50-inch antlers of at least one side by bow and arrow only	or antlers with 3 or more brow tines	ЦΤ	Aug 10-Aug 19							
	IUA	One bull with spike-fork antlers or 50-inch antlers on at least one side		Aug 20-Sept 25								
		One bull with spike-fork antlers or 50-inch antlers on at least one side	or antlers with 3 or more brow tines	HT	Aug 20-Sept 25							
R	16B	One bull by permit		HT TM565 TM567 TM569	Dec 15-Mar 31							
N		One bull with spike-fork antlers or 50-inch antlers on at least one side	or antlers with 3 or more brow tines	HT	Aug 20-Sept 25							
She	еер	 Nonresident hunters must be accompanied by a guide See definition of full-curl horn and drawings on pg. Ram horns must be sealed within 30 days of kill and 	33.									
R		One ram with full-curl horn or larger. Youth hunt	only		Αμα 1-Δμα 5							
N	16	One ram with full-curl horn or larger every four reg	HT	Aug 1-Aug 5								
R	10	One ram with full-curl horn or larger		111	Aug 10-Sept 20							
N		One ram with full-curl horn or larger every four reg	gulatory years		, lag 10-00pt 20							

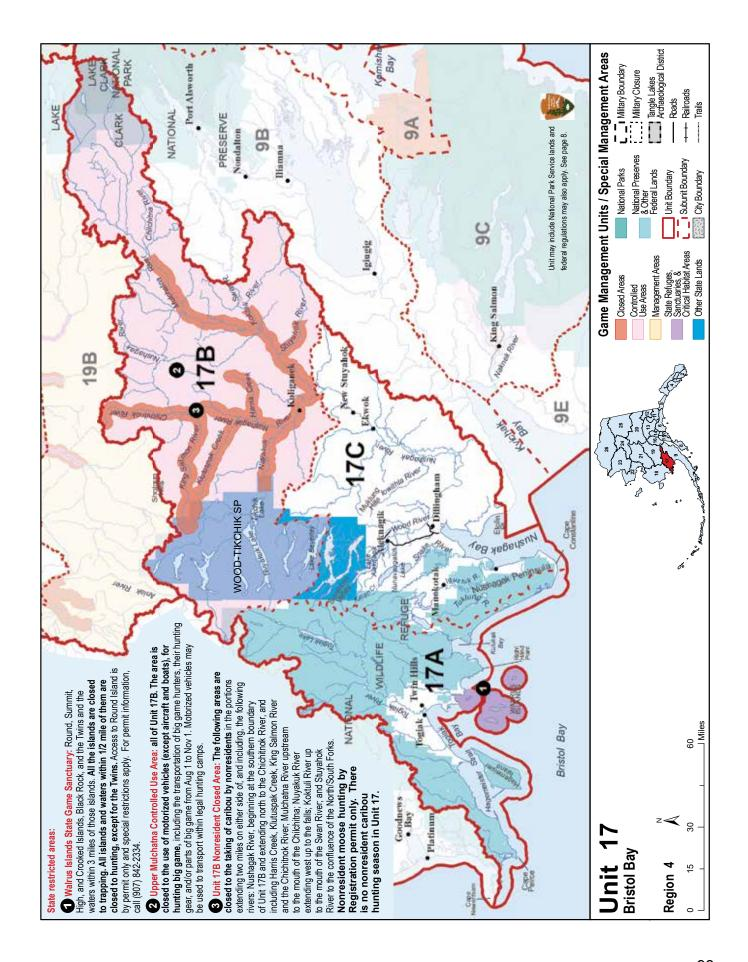
OPE	N TO:	R	= RESIDENTS ONLY	В	= RESIDENTS AND NONRESIDENTS	N	= NON	RESIDENTS ONLY				
OPEN TO:	UNIT/ AREA		BAG LIMIT AND SPECIAL INSTRUCTIONS PERMIT/ HUNT #*									
Wolf *Hides must be sealed within 30 days of kill. No nonresident locking-tag required.												
В	16A	Ten	wolves, no more than five per d	lay				Aug 10-Apr 30				
В	16B	Ten	wolves					Aug 10-Apr 30				
Wo	lver	ine	• Hides must be sealed within .	30 da <u>.</u>	ys of kill.							
В	16A One wolverine											
В	16B	16B One wolverine										

*Hunt numbers starting with "D" = Drawing, "HT" = Harvest ticket, "R" = Registration, "T" = Tier II. See pages 14-15.





Summit Dittman harvested this black bear with his family, pictured here with his brother North Dittman.



Unit 17 Bristol Bay

Unit 17: Drainages into Bristol Bay and the Bering Sea between Etolin Point and Cape Newenham, and all islands between these points, including Hagemeister Island and the Walrus Islands and all seaward waters and lands within three miles of these coastlines;

Unit 17A: that portion of Unit 17 in the drainages between Cape Newenham and Cape Constantine, and Hagemeister Island and the Walrus Islands;

Unit 17B: that portion of Unit 17 in the Nushagak River drainage upstream from and including the Mulchatna River drainage, and the Wood River drainage upstream from the outlet of Lake Beverley;

Unit 17C: the remainder of Unit 17.

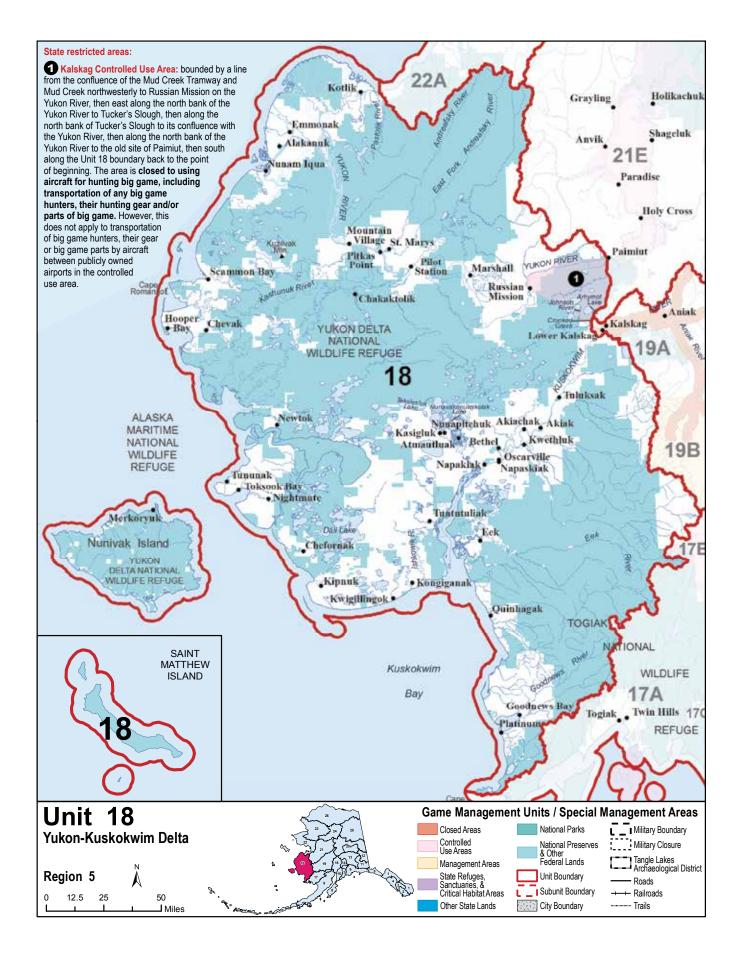
A portion of this unit is within a predator control area; see predator control supplement for special regulations online at hunt.alaska.gov.

OPE	N TO:	R = RESIDI	ENTS ONLY	В =	RESIDENTS AND NONRESIDENTS	N	= NON	RESIDENTS ONLY					
OPEN TO:	UNIT/ AREA		BAG LIMIT AN	ID SPEC	CIAL INSTRUCTIONS		RMIT/ NT #*	SEASON					
Bla	ck B				n and salvage requirements. ally attached as required.								
В	17	Three bears						no closed season					
		Bear Se	e pgs. 24-27 for addit	ist be acc tional bea	l. ompanied by a guide, see pg. 10. ar hunting information. urally attached to the hide.								
В	17	Two bears en	very regulatory year					no closed season					
	In add	dition to other	tion to other regulations, subsistence regulations apply to the following "Residents Only" hunt (see pg. 25)										
R	17	Two bears en	very regulatory year b	y permit	available in Dillingham beginning June 27	RI	3500	no closed season					
 Proxy hunting restrictions apply, see pg. 12. Federal restrictions may apply, see pg. 8. In bag limit, "caribou" means an animal of either sex. Meat taken prior to Oct 1 must remain on the bones of the front quarters and hindquarters until removed from the field or processed for human consumption. In all hunts limited to one sex, evidence of sex must remain naturally attached to the meat. 													
R	17A	all drainages that terminate east of Right Hand Point	person in Anchora Salmon, Palmer, S	Two caribou by permit available online at hunt.alaska.gov and in person in Anchorage, Bethel, Dillingham, Fairbanks, Homer, King Salmon, Palmer, Soldotna, and at local license vendors beginning July 11									
N			1					no open season					
R	17A 17B 17C		ast banks of the Woo leknagik, Agulowak		One caribou by permit	R	C503	no open season					
N		Lake Nerka a	nd the Agulukpak R	River				no open season					
R	17C	remainder	person in Anchorage	, Bethel,	lable online at <u>hunt.alaska.gov</u> and in Dillingham, Fairbanks, Homer, King d at local license vendors beginning July 11	R	C501	may be announced					
N								no open season					
Wo			ealed within 30 days o ocking-tag required.	f kill.									
В	B 17 Ten wolves per day Aug 10-Apr 30												
Wo	Wolverine • Hides must be sealed within 30 days of kill.												
В	17	One wolveri	ne					Sept 1-Mar 31					
				·	" - Hanyast ticket "P" - Pagistration "T" - Tic								

^{*}Hunt numbers starting with "D" = Drawing, "HT" = Harvest ticket, "R" = Registration, "T" = Tier II. See pages 14-15.

OPE	N TO:	R = RES	IDENTS ONLY	B = RESIDENTS AND NONRESIDENTS	N = NON	RESIDENTS ONLY
OPEN TO:	UNIT/ AREA		BAG LIMIT AND	SPECIAL INSTRUCTIONS	PERMIT/ HUNT #*	SEASON
Мо	ose	processed j • In all hunts • Nonresider to hunting,	<u>'</u> .	ed from the field or tion course prior		
		No aircre at <u>hunt.a</u>	aft use on, or within 2 mile <u>daska.gov</u> for details.	rson in Dillingham and Togiak beginning Aug 8. s of specific rivers and lakes; see hunt area map	RM573	- Aug 25-Sept 25
R	17A	beginning		available in person in Dillingham and Togiak a, or within 2 miles of specific rivers and lakes; ave for details.	RM571	7.03 20 30 7.20
	17A			untlered bull (RM575), only one antiered bull	RM575	lon 1 Fab 29
		person ii	Dillingham and Togiak be		RM576	Jan 1-Feb 28
N		by permit. Λ		ers with 4 or more brow tines on at least one side n 2 miles of specific rivers and lakes; see hunt ls.	DM570	Sept 1-Sept 20
		either side following ri	s extending 2 miles on of, and including, the vers: Nushagak River,	One bull by permit available in person in Dillingham July 11-Aug 29 and Nushagak River villages	RM583	Aug 20-Sept 15
R		beginning at the southern boundary of Unit 17B and extending north to the Chichitnok River, and including Harris Creek, Klutuspak Creek, King Salmon River and the Chichitnok River; Mulchatna River upstream to the mouth of the Chilchitna;	B and extending north to nok River, and including	antlers or antlers with 3 or more brow tines on at least one side	НТ	Sept 1-Sept 15
	17B		One antlered bull by permit available in person in Dillingham and Nushagak River villages	RM585	may be announced	
N		Nuyakuk R up to the fa the mouth of Stuyahok F	the of the official west was alls; Koktuli River up to of the Swan River; and River to the confluence of outh Forks	One bull with 50-inch antlers or antlers with 4 or more brow tines on at least one side by permit available in person in Dillingham July 11-Sept 5	RM587	
			one bull by permit a and Nushagak River v	vailable in person in Dillingham July 11-Aug 29 villages	RM583	Aug 20-Sept 15
R	47D	romoindor	OR One bull with spike- more brow tines on a	fork antlers or 50-inch antlers or antlers with 3 or t least one side	HT	Sept 1-Sept 15
	17B	remainder	One antlered bull bull bull bull bull bull bull bul	by permit available in person in Dillingham and ges	RM585	may be announced
N			One bull with 50-inch a least one side	ntlers or antlers with 4 or more brow tines on at	HT	Sept 5-Sept 15
		River vill		rson in Dillingham July 11-Aug 29 and Nushagak	RM583	Aug 20-Sept 15
R	17C		ll with spike-fork antlers or at least one side	50-inch antlers or antlers with 3 or more brow	HT	Sept 1-Sept 15
		villages		lable in person in Dillingham and Nushagak River	RM585	may be announced

^{*}Hunt numbers starting with "D" = Drawing, "HT" = Harvest ticket, "R" = Registration, "T" = Tier II. See pages 14-15.



N = NONRESIDENTS ONLY

Unit 18 Yukon-Kuskokwim Delta

OPEN TO: R = RESIDENTS ONLY

Unit 18: That area draining into the Yukon and Kuskokwim Rivers westerly and downstream from a line starting at the downriver boundary of Paimiut on the north bank of the Yukon River then south across the Yukon River to the northern terminus of the Paimiut Portage, then south along the Paimiut Portage to its intersection with Arhymot Lake, then south along the northern and western bank of Arhymot Lake to the outlet at Crooked Creek (locally known as Johnson River), then along the south bank of Crooked Creek downstream to the northern terminus of Crooked Creek to the Yukon-Kuskokwim Portage (locally known as the Mud Creek Tramway), then along the west side of the tramway to Mud Creek, then along the westerly bank of Mud Creek downstream to an unnamed slough of the Kuskokwim River (locally known as First Slough or Kalskag Slough), then along the west bank of this unnamed slough downstream to its confluence with the Kuskokwim River, then southeast across the Kuskokwim River to its southerly bank, then along the south bank of the Kuskokwim River upriver to the confluence of a Kuskokwim River slough locally known as Old River, then across Old River to the downriver terminus of the island formed by Old River and the Kuskokwim River, then along the north bank of the main channel of Old River to Igyalleq Creek (Whitefish Creek), then along the south and west bank of Igyalleq Creek to Whitefish Lake, then directly across Whitefish Lake to Ophir Creek, then along the west bank of Ophir Creek to its headwaters at 61° 10.22' N. lat., 159° 46.05' W. long., and the drainages flowing into the Bering Sea from Cape Newenham on the south to and including the Pastolik River drainage on the north; Nunivak, St. Matthews, and adjacent islands between Cape Newenham and the Pastolik River, and all seaward waters and lands within three miles of these coastlines.

A portion of this unit is within a predator control area; see predator control supplement for special regulations online at hunt.alaska.gov.

B = RESIDENTS AND NONRESIDENTS

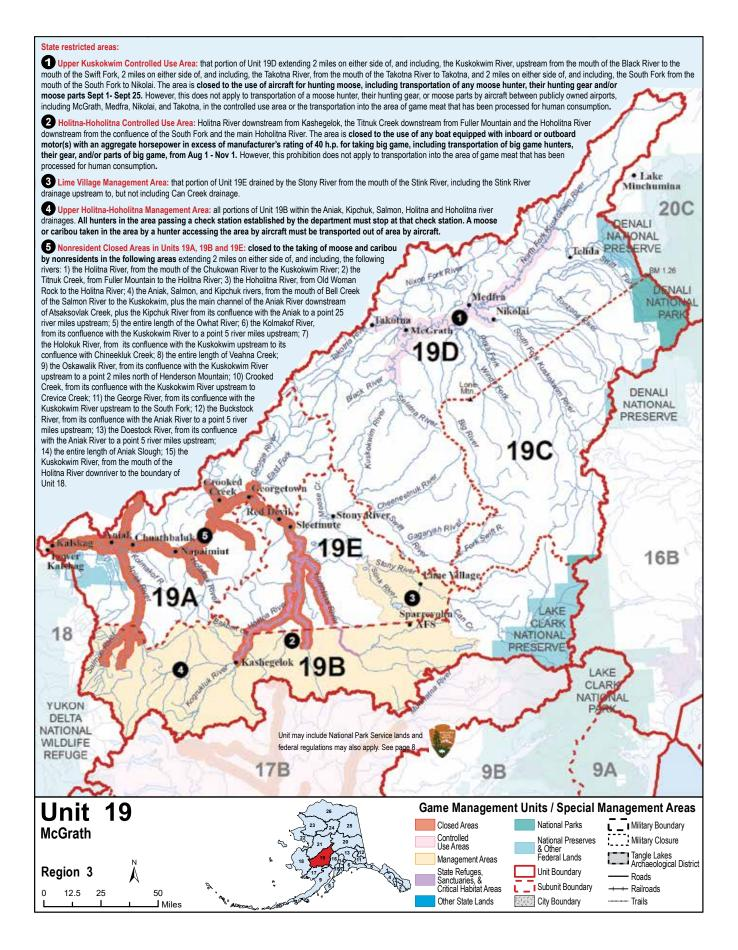
OFL	N IU.	- 1/L3	DIDENTS ONLY	-	RESIDENTS AND NONRESIDENTS	- 140141	RESIDENTS ONLY		
OPEN TO:	UNIT/ AREA		BAG LIMIT AND	SPE	CIAL INSTRUCTIONS	PERMIT/ HUNT #*	SEASON		
Bla	ck B	ear · See	pgs. 24-27 for bear inform	ation a	nd salvage requirements.				
В	18	Three bea	rs				no closed season		
•No resident locking-tag required. •Nonresident hunters must be accompanied by a guide, see pg. 10. •See pgs. 24-27 for additional bear hunting information. •Evidence of sex must remain naturally attached to the hide.									
В	18	Two bears	every regulatory year				Sept 1-June 30		
	In add	dition to oth	er regulations, subsisten	ice reg	ulations apply to the following "Residents	Only" hunt (see pg. 25)		
R	18	Two bears	every regulatory year by p	permit	available in Bethel beginning July 1	RB698	Sept 1-June 30		
 In bag limit, "caribou" means an animal of either sex. Meat taken prior to Oct 1 must remain on the bones of the front quarters and hindquarters until report or processed for human consumption. In all hunts limited to one sex, evidence of sex must remain naturally attached to the meat. 									
R	18	One carib	ou by permit		,	RC503	no open season		
N							no open season		
Мо	ose	 Federal restrictions may apply, see pg. 8. In bag limit, "moose" means an animal of either sex; "bull" means a male moose. Meat taken prior to Oct 1 must remain on the bones of the front quarters and hindquarters until removed processed for human consumption. In all hunts limited to one sex, evidence of sex must remain naturally attached to the meat. Nonresident moose hunters are required to successfully complete a Nonresident Moose Hunter Orientation to hunting, proof of completion is required in the field, see pg. 31. 							
R	Zone 1 Detailed zone description and zone maps can be found online at hunt. alaska.gov and at vendors within the hunt area. Refer to Registration perm.		e he	One bull, excluding male calves by permit available online at hunt.alaska.gov July 31-Oct 15 and in person in Bethel and villages within the hunt area July 31-Aug 26	RM615	Sept 1-Sept 8			
			nt conditions for more de		One antierless moose by permit	DM612	Sept 1-Sept 9		
N							no open season		
	18	alaska.gov and at vendors within the hunt area. Refer to Registration permit		One bull, excluding male calves by permit available online at hunt.alaska.gov July 31-Oct 15 and in person in Bethel and villages within the hunt area July 31-Aug 26	RM615	Sept 1-Oct 15			
N		RM615 hu	nt conditions for more de	etails.			no open season		
		*Hunt number	re starting with "D" - Drawin	20 "UT	" = Harvest ticket "R" = Registration "T" = Tier	II See pages	14 15		

^{*}Hunt numbers starting with "D" = Drawing, "HT" = Harvest ticket, "R" = Registration, "T" = Tier II. See pages 14-15.

OPEN TO:		R = RESI	DENTS ONLY	В	= RESIDENTS	AND NONRESIDENTS	N = NON	RESIDENTS ONLY
OPEN TO:	UNIT/ AREA		BAG	LIMIT AND SP	ECIAL INSTE	RUCTIONS	PERMIT/ HUNT #*	SEASON
Мо	ose	continued						
R	18	south of the drainage an and includin	nd north of			es by permit available in person uliak beginning July 31	RM617	Sept 1-Oct 15
N		Bay drainag	_					no open season
R	18	that portion that drains i Kuskokwim Bay south o Carter Bay	into <u>hu</u> OR Ju of <u>cla</u>	ne bull excluding nt.alaska.gov and ly 31-Aug 25. Ha osed by emergenc	d in person in (rvest quota to t y order when q	RM620	Sept 1-Sept 30	
		drainage (5: 10.8' N; 162	\boldsymbol{g}	ne moose by peatinum. Season m		RM621	may be announced	
N		0.2' W)						no open season
R		remainder		moose , only one e a calf, or a cow		be an antlered bull, no person by a calf		Aug 1-Sept 30
, and	18	(includes Lower	OWER I I hree antierless moose			HT	Oct 1-Nov 30	
		Yukon	L Three				• • • • • • • • • • • • • • • • • • • •	Dec 1-Apr 30
N		hunt area)	OR	ntlered bull ntlerless moos				Sept 1-Sept 30 Dec 1-Mar 15
Mu	skox		cking-tag req		ee reduced to \$	25 for Registration hunts.		200 T Wal 10
		Г	One bull	by permit	· · · · · ·		DX001	Aug 1-Sept 30
			One bull	by permit			DX003	Jan 15-Mar 31
В	18	Nunivak Island		by permit availal Bethel on July 2		Permits issued on a first- come first-served basis, up to 5 permits available	RX060	Aug 1-Sept 30
		L	at ADF&G	by permit availal in Bethel on Jan yuk beginning Ja	6, 8 a.m.	Permits issued on a first-come first-served basis, number of permits to be announced	RX061	Jan 15-Mar 31
	40	INCIDUII	One bull b	y permit		able in person in Toksook Bay	RX070	5 1 4 M 04
В	18	Island L	One cow b	80am. Number of permits to be Only one permit per household.	RX071	Feb 1-Mar 31		
В	18	remainder						no open season
Wo		lides must be s lo nonresident		30 days of kill. required.				
В	18	Ten wolves	3					Aug 10-Apr 30
Wolverine • Hides must be sealed within 30 days of kill.								
В	18	Two wolve	rines					Sept 1-Mar 31

^{*}Hunt numbers starting with "D" = Drawing, "HT" = Harvest ticket, "R" = Registration, "T" = Tier II. See pages 14-15.

In Unit 18, taking game under provisions of either a hunting or trapping license using a shotgun or using loose shot in a muzzleloading firearm is ONLY ALLOWED using nontoxic shot size T (.20" diameter) or smaller, and hunters may not be in immediate possession of lead shot. Lead shot size T (.20" diameter) or smaller is prohibited.



Unit 19 McGrath

Unit 19: the Kuskokwim River drainage upstream, excluding the drainages of Arhymot Lake, from a line starting at the outlet of Arhymot Lake at Crooked Creek (locally known as Johnson River), then along the south bank of Crooked Creek downstream to the northern terminus of Crooked Creek to the Yukon-Kuskokwim Portage (locally known as the Mud Creek Tramway), then along the west side of the tramway to Mud Creek, then along the westerly bank of Mud Creek downstream to an unnamed slough of the Kuskokwim River (locally known as First Slough or Kalskag Slough), then along the west bank of this unnamed slough downstream to its confluence with the Kuskokwim River, then southeast across the Kuskokwim River to its southerly bank, then along the south bank of the Kuskokwim River upriver to the confluence of a Kuskokwim River slough locally known as Old River, then across Old River to the downriver terminus of the island formed by Old River and the Kuskokwim River, then along the north bank of the main channel of Old River to Igyalleq Creek (Whitefish Creek), then along the south and west bank of Igyalleq Creek to Whitefish Lake, then directly across Whitefish Lake to Ophir Creek then along the west bank of Ophir Creek to its headwaters at 61° 10.22' N. lat., 159° 46.05' W. long.;

Unit 19A: that portion of Unit 19 in the Kuskokwim River drainage downstream from and including the George River drainage, and downstream from and excluding the Downey Creek drainage;

Unit 19B: that portion of Unit 19 in the Aniak River drainage upstream from and including the Salmon River drainage, the Holitna River drainage upstream from and including the Bakbuk Creek drainage, that area south of a line from the mouth of Bakbuk Creek to the radar dome at Sparrevohn Air Force Base, including the Hoholitna River drainage upstream from that line, and the Stony River drainage upstream from and including the Can Creek drainage;

Unit 19C: that portion of Unit 19 south and east of a line from Benchmark M#1.26 (approximately 1.26 miles south of the northwest corner of the original Mt. McKinley National Park boundary) to the peak of Lone Mountain, then due west to Big River, including the Big River drainage upstream from that line, and including the Swift River drainage upstream from and including the North Fork drainage;

Unit 19D: that portion of Unit 19 in the Kuskokwim River drainage upstream from and including the Swift River drainage, excluding Unit 19C;

Unit 19E: the remainder of Unit 19.

A portion of this unit is within a predator control area; see predator control supplement for special regulations online at hunt.alaska.gov.												
OPE	N TO:	R = RESID	ENTS ONLY	В	= RESIDENTS AND NONRESIDENTS	N = NON	RESIDENTS ONLY					
OPEN TO:	UNIT/ AREA		BAG LIMIT	AND SF	PECIAL INSTRUCTIONS	PERMIT/ HUNT #*	SEASON					
Bla	ck B	ear ·See pg	gs. 24-27 for bear i	nformati	on and salvage requirements.							
В	19	Five bears					no closed season					
	•No resident locking-tag required. •See pgs. 24-27 for additional bear hunting information. •Nonresident hunters must be accompanied by a guide, see pg. 10. •Evidence of sex must remain naturally attached to the hide.											
R	19	Two boors o					no closed season					
N	17	I WO Dears e	very regulatory yea	r			Aug 10-June 30					
	In add	ition to other r	egulations, subsi	stence r	regulations apply to the following "Residents	Only" hunts	(see pg. 25)					
R	19A		downstream of and including the Aniak River drainage Two bears every regulatory year by permit available in Galena, Fairbanks, and McGrath beginning July 8									
R	19B	Aniak River drainage	Two bears every Fairbanks, and M		ory year by permit available in Galena, peginning July 8	RB601	no closed season					
Bis	on ·	Meat taken prid	an only win one bis or to Oct 1 must res sed for human cons	main on i	the bones of the front quarters, hindquarters, and	l ribs until ren	noved from the					
R		One bison e	DI351	Aug 22-Oct 10								
N	19C	One bison p	er lifetime by perm	it		Dissi	Aug 22-00: 10					
R	19D	One bull ever	ry ten regulatory ye	ears by p	ermit	DI352	Mar 1-Mar 31					
N			lifetime by permit			B.002	mai i mai o i					
Cai	 Proxy hunting restrictions apply, see pg. 12. Meat taken prior to Oct 1 must remain on the bones of the front quarters, hindquarters, and ribs until the field or processed for human consumption. In bag limit, "caribou" means an animal of either sex; "bull" means male caribou. In all hunts limited to one sex, evidence of sex must remain naturally attached to the meat. 											
R	19B											
N												
В	19C	One bull				HT	Aug 10-Sept 20					

^{*}Hunt numbers starting with "D" = Drawing, "HT" = Harvest ticket, "R" = Registration, "T" = Tier II. See pages 14-15.

OPEN TO:	UNIT/ AREA		ВА	G LIMIT AND	SPECIAL INSTRUC	TIONS		PERMIT/ HUNT #*	SEASON
Ca	ribou	continued	l .						
В		One bull						HT	Aug 10-Sept 20
R	19D	One bull by Takotna beg			on at license vendors in I	McGrath, Nik	colai, and	RC795	Feb 1-Feb 28
Мо	ose	Meat taken field or proSpike-fork,In all huntsNonresiden	 Federal restrictions may apply, see pg. 8. Meat taken prior to Oct 1 must remain on the bones of the front quarters, hindquarters, and ribs until renfield or processed for human consumption. Spike-fork, 50-inch antlers, and brow tines are defined on pgs. 30-31. In all hunts limited to one sex, evidence of sex must remain naturally attached to the meat. Nonresident moose hunters are required to successfully complete a Nonresident Moose Hunter Orientation to hunting, proof of completion is required in the field, see pg. 31. 						
R	19A	Kuskokwim including, th from and ex	he George	red bull by	TM680	Aug 25-Sept 20			
R	19B	within the N Closed Area			vith spike-fork antlers o ore brow tines on at lea		lers or antlers	HT	Sept 1-Sept 20
R	19B	remainder	One bul	with spike-for the with spike on	ork antlers or 50-inch at least one side	antlers or a	ntlers with 4	НТ	Sept 1-Sept 20
N	175	remainaer	One bull least one s		ntlers or antlers with 4	or more brow	tines on at	111	Sept 5-Sept 20
R	19C	west of the Fork Kusko East of the Fork Kusko	kwim, Windy kwim	with 4 or r or available of Anchorage	with spike-fork antlers . nore brow tines on at le online at <u>hunt.alaska.go</u> e, Fairbanks and Palme	RM653	Sept 1-Sept 20		
	170	between 62	nd north of a line etween 62° 24' N,		One bull by permit available in person in McGrath and Nikolai beginning Jan 15; aircraft prohibited Jan 1-Feb 28			RM655	Feb 1-Feb 28
N		154° 7' W a 30' N, 153°	20114/		s 50-inch antlers or antle st one side by permit.	DM681 DM682	Sept 1-Sept 20		
					e-fork antlers or 50-inch at least one side	antlers or an	tlers with 4 or	HT	Sept 1-Sept 20
R			One	bull by permit				DM656	
	19C	remainder	beginning Jan 15. Aircraft prohibited Jan 1-Feb 28.						Feb 1-Feb 28
N			least one s	side	ntlers or antlers with 4			НТ	Sept 1-Sept 20
R				ered bull by pully 28-Aug 22	permit available in perso	on in McGrati	h, Nikolai, and	RM650	Sept 1-Sept 25
N							I		no open season
R	19D	upstream from Selatna River	stream Selatna River upstream to the Fork and the North Fork of the slatna 2 miles either side from the		miles on either side from the mouth of the er upstream to the confluence of the South e North Fork of the Kuskokwim River, and er side from the mouth of the South Fork and 2 miles either side of the Takotna River		нт	Sept 1-Sept 25	
N	River				bridge at Takotna				no open season
R		excluding Black River drainage and Selatna One bull by permit available in person in McGrath, Nikolai, and Takotna Jan 15.		RM660	Feb 1-Feb 28				
N		*Hunt numbers	River dra		 ng, "HT" = Harvest ticket,	"R" = Registi	ration "T" = Tier	II See nages	no open season

B = RESIDENTS AND NONRESIDENTS

= NONRESIDENTS ONLY

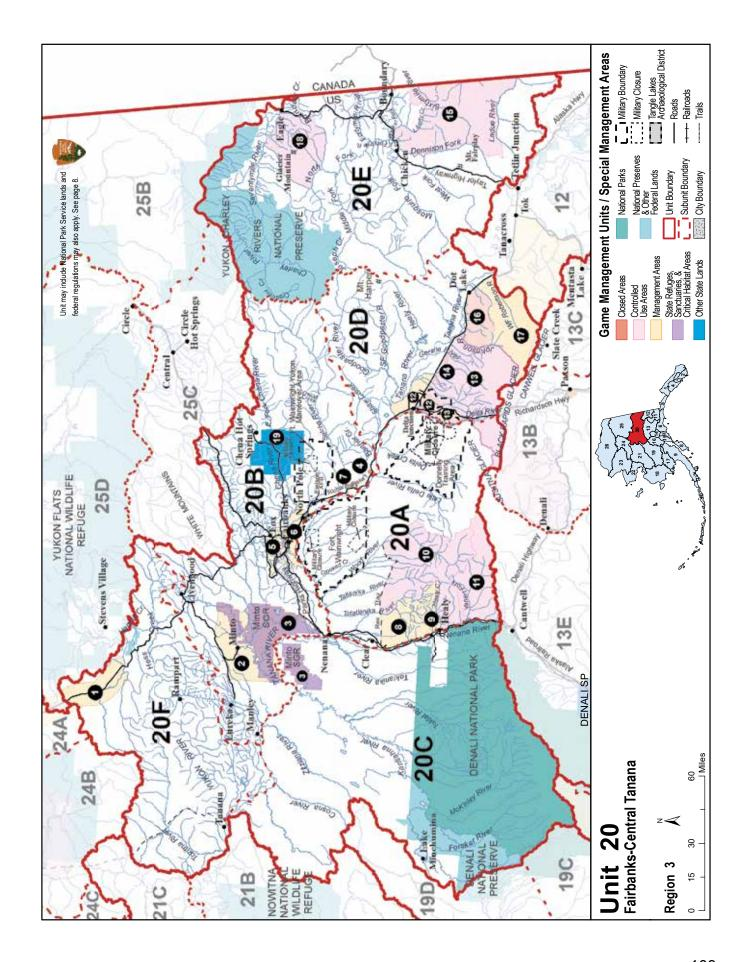
OPEN TO:

R = RESIDENTS ONLY

^{*}Hunt numbers starting with "D" = Drawing, "HT" = Harvest ticket, "R" = Registration, "T" = Tier II. See pages 14-15.

OPE	N TO:	R = RES	IDENTS C	NLY		В	= RESIDENTS	S AND NONRESIDENTS	N = NON	RESIDENTS ONLY
OPEN TO:	UNIT/ AREA		В	SAG LIN	IIT AND	SPI	ECIAL INST	RUCTIONS	PERMIT/ HUNT #*	SEASON
Мо	ose	continued								
R	19D	downstrear Selatna Riv and Gagar	ver, exclu	uding Cl	heeneet		person in M July 28-Aug		RM650	Sept 1-Sept 25
		miles of the				One antiered bull		HT	Sept 1-Sept 20	
N			<u> </u>							no open season
R		remainder (between a the Cheene		_	OR Mc	Grath	n, Nikolai, and	y permit available in person in I Takotna July 28-Aug 22	RM650	Sept 1-Sept 25
	19D	Gagaryah river dra		Gagaryah river drainages, One antlered b		tlered bull				
N		excluding v the Swift R		niles of	1		rith 50-inch ar on at least one	ntlers or antlers with 4 or more e side	HT	Sept 1-Sept 20
R	19E	Lime Villag Manageme	Two b	ulls by p	permi	it		TM684	Aug 10-Sept 25 Nov 20-Mar 31	
N		wanageme							no open season	
R	19E	remainder	online d		laska.go	<u>v</u> , or	it available in Sleetmute	Permits issued on a first-come first-served basis, number of permits to be announced	RM682	Sept 1-Sept 10
Z					;					no open season
She	eep	• Horns mus • All sheep n	 Nonresident hunters must be accompanied by a guide, see pg. 10. Horns must accompany meat from the field. All sheep must be sealed within 30 days of kill. See definition of 3/4 and full-curl horn and drawings on pg. 33. 							
R	19A	One ram u								
N	19B	One ram w	ith full-ci	url horn	or large	r evei	ry four regula	tory years. Youth hunt only		Aug 1-Aug 5
R	19D	One ram n	rith full-ci	url horn	or large	r			HT	Aug 10-Sept 20
N	19E	One ram n	rith full-ci	ırl horn	or largei	r evei	ry four regula	tory years		Aug 10-Sept 20
R							uth hunt only			no open season
N							ry four regula	tory years. Youth hunt only		-
R		One ram					f			no open season
N	19C						ry four regula			no open season
R	One ram with 3/4 curl horn or less, excluding rams with both tips broken, by per available online at hunt.alaska.gov or in person in McGrath and Nikolai beginnin 29. Check in/out required due to small quota; aircraft prohibited; contact McGra (907) 524-3323.							rath and Nikolai beginning Sept	RS380	Oct 1-Apr 30
Wolf *Hides must be sealed within 30 days of kill. No nonresident locking-tag required.										
В	19	Ten wolve	s							Aug 1-Apr 30
Wo	lver	ine •Hid	les must b	e sealed	within 3	0 day	vs of kill.			
В	19									Sept 1-Mar 31
	*Hunt numbers starting with "D" = Drawing "HT" = Harvest ticket "D" = Registration "T" = Tier II. See pages 14-15									

^{*}Hunt numbers starting with "D" = Drawing, "HT" = Harvest ticket, "R" = Registration, "T" = Tier II. See pages 14-15.



Unit 20 Fairbanks-Central Tanana

Unit 20: The Yukon River drainage upstream from and including the Tozitna River drainage to and including the Hamlin Creek drainage, drainages into the south bank of the Yukon River upstream from and including the Charley River drainage, the Ladue River and Fortymile River drainages, and the Tanana River drainage north of Unit 13 and downstream from the east bank of the Robertson River;

Unit 20A: that portion of Unit 20 bounded on the south by the Unit 13 boundary, bounded on the east by the west bank of the Delta River, bounded on the north by the north bank of the Tanana River from its confluence with the Delta River downstream to its confluence with the Nenana River, and bounded on the west by the east bank of the Nenana River including Seventeen Mile Slough and Lost Slough;

Unit 20B: that portion of Unit 20 in drainages into the north bank of Tanana River from and including Hot Springs Slough upstream to and including Banner

Unit 20C: that portion of Unit 20 bounded on the east by the east bank of the Nenana River including Seventeen Mile Slough and Lost Slough and on the north by the north bank of the Tanana River downstream from the Nenana River;

Unit 20D: that portion of Unit 20 bounded on the east by the east bank of the Robertson River and on the west by the west bank of Delta River, and drainages into the north bank of the Tanana River from its confluence with the Robertson River downstream to, but excluding, the Banner Creek drainage;

Unit 20E: that portion of Unit 20 in drainages into the south bank of the Yukon River upstream from and including the Charley River drainage and the Ladue River drainage;

Unit 20F: the remainder of Unit 20.

A portion of this unit is within a predator control area; see predator control supplement for special regulations online at hunt.alaska.gov.

Army impact areas permanently closed, call (907) 361-9686 for information. Unexploded ordnance may be present in portions of Unit 20A, 20B, and 20D. More information is available at https://usartrak.isportsman.net/

State restricted areas in Unit 20 (see corresponding numbers on map, page 103):

- Hunting with firearms is prohibited by statute. Motorized vehicle restrictions exist, contact AKDOT and land managers for details.
- 2 Minto Flats Management Area: Unit 20B bounded by Elliott Highway beginning at Mile 118, then northeasterly to mile 96, then east to the Tolovana Hotsprings Dome, then east to the Winter Cat Trail, then along the Cat Trail south to the Old Telegraph Trail at Dunbar, then westerly along the trail to a point where it joins the Tanana River three miles upstream from Old Minto, then along the north bank of the Tanana River (including all channels and sloughs except Swan Neck Slough*), to the confluence of the Tanana and Tolovana Rivers and then northerly to the point of beginning. (*Note: The area between Swan Neck Slough and the Tanana River is within the Minto Flats Management Area.) Aircraft or airboats may not be used for moose hunting or to transport moose, moose hunters or moose hunting equipment within the Management Area.
- 1 Dalton Highway Corridor Management Area (DHCMA): 3 Minto Flats State Game Refuge: Use of four-wheelers and Units 20 and 24-26 extending five miles from each side of the other wheeled/tracked vehicles is generally prohibited within the Dalton Highway, including the drivable surface of the Dalton refuge. Individuals with private inholdings may be permitted to Highway, from the Yukon River to the Arctic Ocean, and including use vehicles on authorized routes only for access to and from the Prudhoe Bay Closed Area. The area within the Prudhoe inholdings. However, a General (public) Permit has been issued Bay Closed Area is closed to the taking of big game; the authorizing the 'non-winter' use of fully-tracked vehicles with a remainder of the DHCMA is closed to hunting; however, big curb weight of 1,500 pounds or less and a ground contact pressure game, small game, and fur animals may be taken in the area by rating of 2.0 pounds per square inch or less on limited portions of bow and arrow only, and small game may be taken by falconry. the refuge (described in the permit) from May 1 through October Any hunter traveling on the Dalton Highway must stop at any 14. The 'winter' use of tracked or wheeled (non-highway) vehicles check station operated by the department within the DHCMA. is authorized refuge-wide from October 15 through April 30, provided there is sufficient snow cover, ground frost, and frozen water surfaces to prevent penetration of, or disturbance to, the soil surface, vegetation root system, and water quality. This is only a synopsis of the general permit. To view the refuge management plan, refuge map, and the general permit for a description of the refuge boundary and additional permit restrictions and authorizations visit our Conservation Areas website at http://www.authorizations.nit visit out of the conservation and the conservation are sufficient at the conservation and the conservation are sufficient at the conservation at the cons adfg.alaska.gov/index.cfm?adfg=mintoflats.main. For further information on the refuge or other Special Areas contact the ADF&G, Habitat Section, Fairbanks office (907) 459-7289.
 - 4 Lost Lake (Mile 306.1 Richardson Highway) Closed Area: the area within 1/2 mile of the lake is closed to the taking of big game with firearms and crossbows.
 - 5 Creamer's Field Migratory Waterfowl Refuge: In this portion of Unit 20B hunting and trapping are allowed by registration only. The department may use its discretionary authority to implement the management plan for the refuge. Weapons restrictions and motorized vehicle restrictions apply.

dike to its intersection with the Tanana River, and then westerly that has been processed for human consumption. along the north bank of the Tanana River to the point of beginning. The area is open to moose hunting by bow and arrow only and Creamer's Field is also open to muzzleloaders.

7 Birch Lake (Mi. 306 Richardson Highway) & Harding Lake for big game hunting, including transportation of big game mile of these lakes is closed to taking big game.

8 Ferry Trail Management Area: Unit 20A bounded on the north by the Rex Trail; bounded on the west by the east bank of the Nenana River from its intersection with the Rex Trail south to the divide forming the north boundary of the Lignite Creek drainage; bounded on the south by that divide easterly and southerly to by a line beginning at the confluence of Donnelly Creek and the the headwaters of Sanderson Creek at Usibelli Peak, then along Delta River, then up Donnelly Creek to Richardson Highway (MP a southwesterly line to the confluence of Healy Creek and Coal 238), then north along the east side of the highway to the "12-mile Creek, then upstream easterly along the south bank of Healy crossing trail" (Mile 252.4) then east along the south side of the "12-Creek to the north fork of Healy Creek, then along the north fork of mile crossing trail" and across Jarvis Creek to the 33-mile loop road. Healy Creek to its headwaters; bounded on the east by a straight then northeast along the 33-mile loop road to the intersection with line from the headwaters of Healy Creek to the headwaters of the Alaska Highway (MP 1414), then southeast along the north side Dexter Creek, then along Dexter Creek to the Totatlanika River, of the Alaska Highway to the bridge at Sawmill Creek (MP 1403.9), then down the east bank of the Totatlanika River to the Rex Trail. Open to caribou hunting by permit only.

9 Healy-Lignite Management Area: Unit 20A that includes the entire Lignite Creek drainage, and that portion of the Nenana River drainage south of the Lignite Creek drainage and north of a boundary beginning at the confluence of the Nenana River and Healy Creek, then easterly along the south bank of Healy Creek to its confluence with Coal Creek, then northeasterly to the headwaters of Sanderson Creek at Usibelli Peak. Open to hunting by bow and arrow only, small game may also be taken by falconry and shotgun.

6 Fairbanks Management Area: that portion of Unit 20B 10 Wood River Controlled Use Area: Unit 20A bounded on the bounded by a line from the confluence of Rosie Creek and the north by the south side of the Rex Trail beginning at its intersection Tanana River, northerly along Rosie Creek to the middle fork of with the east bank of the Totatlanika River, then easterly along Rosie Creek through section 26 to the Parks Highway, then east the Rex Trail to Gold King airstrip, then from Gold King airstrip along the Parks Highway to Alder Creek, then upstream along along the trail's extension along the north side of Japan Hills to Alder Creek to its confluence with Emma Creek, then upstream the Wood River; bounded on the east by the east bank of the along Emma Creek to its headwaters, then northerly along the Wood River, including the Wood River drainage upstream from hydrographic divide between Goldstream Creek drainages and and including the Snow Mountain Gulch Creek drainage; bounded Cripple Creek drainages to the summit of Ester Dome, then down on the south by the divide separating the Yanert River drainage Sheep Creek to its confluence with Goldstream Creek, then from the drainages of the Healy Creek, Moody Creek, Montana easterly along Goldstream Creek to Sheep Creek Road, then Creek, and the Wood River; and bounded on the west by the east north on Sheep Creek Road to Murphy Dome Road, then west bank of the Nenana River from the divide separating the drainage on Murphy Dome Road to Old Murphy Dome Road, then east on of the Yanert River and Montana Creek north to Healy Creek, Old Murphy Dome Road to the Elliot Highway, then south on the then easterly along the south bank of Healy Creek to the north Elliot Highway to Davidson Ditch, then southeasterly along the fork of Healy Creek, then along the north fork of Healy Creek to its Davidson Ditch to its confluence with the tributary to Goldstream headwaters, then along a straight line to the headwaters of Dexter Creek in Section 29, then downstream along the tributary to its Creek, then along the east bank of Dexter Creek to the Totatlanika confluence with Goldstream Creek, then in a straight line to First River, and then down the east bank of the Totatlanika River to Chance Creek, then up First Chance Creek to the summit of the Rex Trail. The area is closed to the use of any motorized Tungsten Hill, then southerly along Steele Creek to its intersection vehicle, except aircraft for big game hunting including the with the Trans-Alaska Pipeline right-of-way, then southeasterly transportation of any big game hunters, their hunting gear, along the easterly edge of the Trans-Alaska Pipeline right-of-way and/or parts of big game, Aug 1-Sept 30; however, this does not to the Chena River, then along the north bank of the Chena River prohibit motorized access via, or transportation of game on, the to the Moose Creek dike, then southerly along the Moose Creek Parks Highway or the transportation into the area of game meat

11 Yanert Controlled Use Area: Unit 20A drained by the Nenana River upstream from and including the Yanert Fork drainage. The area is closed to any motorized vehicle, except aircraft, (Mi. 319 Richardson Highway) Closed Area: the area within 1/2 hunters, their hunting gear, and/or parts of big game Aug 1-Oct 31. However, this does not prohibit motorized access via. and transportation of game on, the Parks Highway or the transportation into the area of game meat that has been processed for human consumption.

> 12 Delta Junction Management Area: Unit 20D bounded then down the west bank of Sawmill Creek to its confluence with Clearwater Creek and down the south bank of Clearwater Creek to its confluence with the Tanana River, then down the Tanana River to its confluence with the Delta River, and upstream along the east bank of the Delta River to the point of beginning at Donnelly Creek, the area is open to moose hunting by permit only.

- and 20D beginning at the confluence of Miller Creek and the Delta use of any motorized land vehicle for hunting, including the River then west to Vertical Angle Bench mark (VABM) Miller, then transportation of hunters, their hunting gear, and/or parts of west to include all drainages of Augustana Creek and Black Rapids game, Aug 24-Sept 20. However, this does not prohibit motorized Glacier, then north and east to include all drainages of McGinnis access or transportation of game on the Nine Mile and Liberty Creek to its confluence with the Delta River, then east in a straight Creek trails, U.S./Canada border, or the Boundary Cutoff of the line across the Delta River to the east bank of the Delta River, then Taylor Highway or the transportation into the area of game meat north along the east bank to a point opposite the intersection of that has been processed for human consumption; the Nine Mile the Alaska and Richardson highways then east in a straight line to the intersection of the Alaska and Richardson highways, then east ATV trail beginning along the Taylor Highway at 63° 24.233' N. lat., along the Alaska Highway, to the west bank of the Johnson River, 142° 28.422' W. long., entering the western portion of the defined then south along the west bank of the Johnson River and Johnson controlled use area at 63° 23.879' N. lat., 142° 09.073' W. long. Glacier to the head of the Canwell Glacier, then west along the north and terminating at 63° 32.420' N. lat., 141° 27.995' W. long., only bank of the Canwell Glacier, and Miller Creek to the Delta River. the single primary trail including connected bypasses no more than The area is closed to any motorized vehicle or pack animal for 20 feet. big game hunting, including the transportation of big game hunters, their hunting gear, and/or parts of big game, Aug 5-25. However, this does not prohibit motorized access to the area for hunting, or transportation of game on the Richardson Highway, or Prospect Creek, and the east bank of Bear Creek (Mile 1357.3). The the use of aircraft at the Charlie Boyd airstrip (63° 29' 30" N. lat., 144° 50' 45" W. long.) along the Johnson River.
- 2 field complexes within the Delta Junction Bison Range in Unit Lake, and motorized vehicles, including aircraft, to, from, and on the 20D as follows: (i) the Panoramic Field hunting area is located Dry Creek Airstrip at Mile 1379 Alaska Highway or the transportation 3/4 mile south of the Alaska Highway between MP 1404.0 and 1407.6, and bounded by a line beginning at the northeast corner (latitude/longitude 63° 53.299'/145° 14.714'), then northwest **17 Tok Management Area:** portions of Units 12, 13C, and 20D 3.5 miles to 63°54.956'/145°20.767', then southwest 2.4 miles to 63°53.206'/145°23.232', then southeast 1.5 miles to 63° 52.537'/145° 20.758', then northeast 1.0 mile to 63° 53.301'/145° 19.659', then southeast 2.0 miles to 63° 52.330'/145°16.075', then northeast 1.0 miles to the beginning point; and (ii) the Gerstle Field hunting area is located 3/4 mile south of the Alaska Highway between MP 1394.1 and 1396.8, and bounded by a line beginning at the northeast corner (latitude/longitude 63°48.984'/144°57.766'), then northwest 2.9 miles to 63°50.242′/145°02.874′, then southwest 1.1 miles to 63°49.102′/145°04.197′, then southeast 2.3 miles to 63°48.239'/145°00.339', then northeast 1.6 miles to the beginning point. The area is closed to motorized vehicles for hunting July 1-Sept 30, including the transportation of hunters, their 18 Glacier Mountain Controlled Use Area: Unit 20E bounded by hunting gear or parts of game, in the area.
- **15** Ladue River Controlled Use Area: Unit 20E bounded on the west by the east bank of the Dennison Fork of the Fortymile River from its confluence with the South Fork of the Fortymile River upstream to the confluence with the unnamed creek that drains north from Son Mountain, then south along the east bank of this creek to the top of Son Mountain; on the south by a straight line east from the top of Son Mountain to the north bank of the Ladue River, then along the north bank of the Ladue River to the U.S./ Canada border; on the east by the U.S./Canada border; and on the north from the intersection of the U.S./Canada border and the divide on the north side of the mainstem of the Sixtymile drainage. then westerly along this divide to the unnamed tributary of Liberty Creek at N 63° 53.630', W 141° 15.370', then downstream along the south bank of the unnamed tributary to its confluence with the mainstem of Liberty Creek, then downstream along the south bank of Liberty Creek to the confluence with the Walker Fork of the Fortymile River then downstream along the west bank of the Walker Fork of the Fortymile River, to the Taylor Highway then westerly along the Taylor Highway to the Taylor Highway bridge over the 19 Chena River State Recreation Area: Hunting and ORV South Fork of the Fortymile River, then upstream along the east bank of the South Fork of the Fortymile River to the confluence with

- 13 Delta Controlled Use Area: those portions of Units 13B, 20A, the Dennison Fork of the Fortymile River; the area is closed to the Trail as referenced in this regulation refers to the single primary
- 16 Macomb Plateau Controlled Use Area: Unit 20D, south of the Alaska Highway, draining into the south side of the Tanana River between the east bank of the Johnson River upstream to area is closed to any motorized vehicle for hunting including the transportation of hunters, their hunting gear, and/or parts 14 Bison Range Controlled Use Area: the area consists of of game, from August 10-Sept 30 except for a floatplane on Fish into the area of game meat that has been processed for human consumption.
 - bounded by a line along the Alaska Highway east from the west side of the Johnson River bridge to Tok Junction, then south along the Tok-Slana Cutoff (Glenn Highway) to the Slana River, then west along the north bank of the Slana River to its confluence with Lost Creek, then up the north side of Lost Creek to the divide between Lost Creek and Jack Creek, then north to the Unit 12 boundary then west along the Unit 12 boundary to Mount Kimball (63° 17' N. lat., 144° 40' W. long.), then west in a straight line to Mount Gakona (63° 17' N. lat., 145° 12' W. long.), then southwesterly to the head of Canwell Glacier, then northerly to the head of the Johnson Glacier, then northerly along the west bank of the Johnson Glacier and Johnson River to the Johnson River Bridge; the area is open to sheep hunting by permit only.
 - a line beginning at mile 140 of the Taylor Highway, then north along the highway to Eagle, then west along the cat trail from Eagle to Crooked Creek, then from Crooked Creek southwest along the west bank of Mogul Creek to its headwaters on North Peak, then west across North Peak to the headwaters of Independence Creek, then southwest along the west bank of Independence Creek to its confluence with the North Fork of the Fortymile River, then easterly along the south bank of the North Fork of the Fortymile River to its confluence with Champion Creek, then across the North Fork of the Fortymile River to the south bank of Champion Creek and easterly along the south bank of Champion Creek to its confluence with Little Champion Creek, then northeast along the east bank of Little Champion Creek to its headwaters, then northeasterly in a direct line to mile 140 on the Taylor Highway. The area is closed to any motorized vehicle for hunting, including transportation of hunters, their hunting gear, and/or parts of game, during July 26-Sept 20. However, this does not prohibit motorized access via, or transportation of game on, the Taylor Highway or the transportation into the area of game meat that has been processed for human consumption.
 - restrictions apply, call (907) 451-2695 or visit http://dnr.alaska.gov/parks/ for details.

Unit 20 Fairbanks-Central Tanana

Portions of Unit 20F are in DHCMA and additional restrictions apply, see pg. 104. = NONRESIDENTS ONLY OPEN TO: = RESIDENTS ONLY = RESIDENTS AND NONRESIDENTS UNIT/ PERMIT/ OPEN **BAG LIMIT AND SPECIAL INSTRUCTIONS SEASON** TO: AREA **HUNT #*** • See pgs. 24-27 for bear information and salvage requirements. Black Bear • In Unit 20B, evidence of sex must remain naturally attached as required. 20 Three bears HT no closed season • No resident locking-tag required. Brown/ • Nonresident hunters must be accompanied by a guide, see pg. 10. • See pgs. 24-27 for additional bear hunting information. **Grizzly Bear** • Evidence of sex must remain naturally attached to the hide. 20A В One bear every regulatory year Sept 1-June 15 20B remainder that portion of the drainage of the Middle (East) Fork of **20B** the Chena River and that portion of the Salcha River В drainage upstream from and including Goose Creek One bear every regulatory year Aug 10-June 30 **20C** 20F One bear every regulatory year by permit available online at hunt.alaska.gov or in В 20D **RB640** Aug 10-June 30 person in Delta Junction, Tok, and Fairbanks beginning July 16 В 20E Aug 10-June 30 Two bears every regulatory year Bison • Nonresidents can only win one bison permit per lifetime. R One bull every ten regulatory years by permit Sept 27-Mar 31 20D DI403

*Hunt numbers starting with "D or Y" = Drawing, "HT" = Harvest ticket, "R" = Registration, "T" = Tier II. See pages 14-15.

Fortymile Caribou Hunt Zones and Information

All Fortymile/White Mountains caribou hunts are subject to openings and closings on short notice.

Call the Fortymile hotline at (907) 267-2310 for information before departing for the field.

Detailed zone descriptions, zone maps, and restricted areas available at <u>hunt.alaska.gov</u> or ADF&G offices in Fairbanks, Tok, Delta Junction, Douglas, Anchorage, and Palmer.

		tions of Units		B, 20D, 20E, and 25C Zone 4: portions of Zone 4: portions of		0F, and 25C	
OPEN TO:	UNIT/ AREA			BAG LIMIT AND SPECIAL INSTRUCTIONS	PERMIT/ HUNT #*	SEASON	
	Zon	ones 1, 3 & 4 One bull (Fall) by		One caribou (Fall) by permit. Apply in Nov and Dec. You only	ith hunt	YC831	Aug 1-Aug 21
В	Zone			One bull (Fall) by permit available online at hunt.alaska.s			Aug 20-Sept 30
	Z	one 2		Tok, Delta Junction, Eagle, Fairbanks, Central, Glennallen Anchorage, and Palmer beginning July 16	, Douglas,	RC860	Aug 10-Sept 30
R	Zones 1, 2, 3 & 4		L	One caribou (Winter) by permit available online at <u>hunt.gov</u> or Tok, Delta Junction, Eagle, Fairbanks, Central, Gled Anchorage, and Palmer beginning Oct 3		RC867	Oct 27-Mar 31

N

One bull per lifetime by permit

OPE	N TO:	R = F	RESIDE	ENTS ON	LY	В	:	= RESIDENTS AND NONRESIDENTS	N	= NON	RESIDENTS ONLY
OPEN TO:	UNIT/ AREA	·		ВА	G LIMIT	AND SI	PE	ECIAL INSTRUCTIONS		RMIT/ NT #*	SEASON
Ca	 Before hunting the Fortymile Herd, call (907) 267-2310. Proxy hunting restrictions apply, see pg. 12. In bag limit, "caribou" means an animal of either sex; "bull" means male caribou. In all hunts limited to one sex, evidence of sex must remain naturally attached to the meat. 										
R									DO	C827	
N	20A	One bu	ll by p	ermit					DO	C826	Aug 10-Sept 20
									DO	C828	
В				following		only		aribou per lifetime by permit. Youth hunt	Y	C831	For additional
					Elliott and ∪nit 20l		e b	ull by permit	R	C860	information, see pg. 107
	20B				s to Unit		е са	aribou by permit	R	C867	PS. 107
R			undary		nile/White	e One onlin	One caribou by permit. Applications available online only, Oct 1-31 at <u>hunt.alaska.gov</u> ; season may be announced.			C999	may be announced
В	20B	remaind	der C	ne bull				НТ	Aug 10-Sept 20		
В	20C										no open season
В		north of	f the s	outh bar	nk of the	Tanana	9	One bull by permit	RC860		For additional
R	20D				e Mtn. he			One caribou by permit	R	C867	information, see pg. 107
R	20D	south of River and of Jarvis	nd eas	st			by permit available online at <u>hunt.alaska.gov</u> or in Delta Junction, Tok, and Fairbanks beginning Aug 1		RC835		Aug 10-Aug 27
N		(Macon	nb Hei	rd)							no open season
В				One ca	ribou per	r lifetime	e b	y permit. Youth hunt only	Y	C831	For additional
		(Fortym	-				, no	ot possess RM865 at the same time as RC860.		C860	information, see
	20E	White N Herd)	⁄ltn.		ribou by	•			R	C867	pg. 107
R		Ticiu)						plications available online only, Oct 1-31 at v be announced.	A	C999	may be announced
В							ull	by permit	R	C860 For additional	
R	20F	south of	on River hite Mtn.	herds)	One ca	ne caribou by permit		RC8		information, see pg. 107	
В	20F	west of	the D	alton Hig	ghway ar	nd south	h o	f the Yukon River One bull	HT		Aug 10-Sept 20
R	20F One caribou								HT	Aug 10-Mar 31	
N		Yukon River							'		Aug 10-Sept 30

*Hunt numbers starting with "A"= Targeted, "D or Y"= Drawing, "HT"= Harvest ticket, "R"= Registration, "T"= Tier II. Pages 14-15.

All Fortymile/White Mountains caribou hunts are subject to openings and closings on short notice. Call the Fortymile hotline at (907) 267-2310 for information before departing for the field.

For detailed zone descriptions, maps, and restricted areas go to http://www.adfg.alaska.gov/index.cfm?adfg=caribouhunting.40mile

OPE	N TO:	R = RESII	DENTS ONLY	B = RESIDENTS AND NONRESIDENTS	N = NON	RESIDENTS ONLY	
OPEN TO:	UNIT/ AREA		BAG LIMIT AND	SPECIAL INSTRUCTIONS	PERMIT/ HUNT #*	SEASON	
Мо	ose	Spike-fork,In bag limiIn all huntsNonresiden	t, "moose" means an and limited to one sex, evide t moose hunters are requ	pg. 12. w tines are defined on pgs. 30-31. mal of either sex; "bull" means a male moose. nce of sex must remain naturally attached to the medired to successfully complete a Nonresident Moose quired in the field, see pg. 31.		ation course prior	
		Ferry Trail	One bull with sp 4 or more brow t at hunt.alaska.go	ike-fork antlers or 50-inch antlers or antlers with nes on at least one side by permit available online or in person in Fairbanks, Delta Junction, Tok, enana, and Central beginning July 1	RM781	Sept 1-Sept 25	
R		Managemer Area, Wood River		moose by permit. However, no person may take	DM771 DM774 DM641-		
		Controlled Use Area,	a cow accompan	ed by a calf	DM665	no open season	
	20A	and the		zleloader only by permit	DM766	Nov 1-Dec 15	
		Yanert Controlled Use Area	_	how and arrow, crossbow, or shotgun only by ons available online only, Oct 1-31 at <u>hunt.alaska.</u> be announced.	AM751	may be announced	
N			on at least one side b	h antlers or antlers with 4 or more brow tines permit available online at <u>hunt.alaska.gov</u> or in Delta Junction, Tok, Minto, Tanana, Nenana, and y I	RM781	Sept 1-Sept 25	
				h antlers or antlers with 4 or more brow tines on uzzleloader only by permit	DM766	Nov 1-Dec 15	
			or more brow tines <u>hunt.alaska.gov</u> or i	fork antlers or 50-inch antlers or antlers with 3 n at least one side by permit available online at a person in Fairbanks, Delta Junction, Tok, Minto, d Central beginning July 1	RM781	0 140 105	
			One bull by permin		DM768 DM769 DM772 DM773	Sept 1-Sept 25	
R	20A	remainder		One antierless m accompanied by a c	pose, however, no person may take a cow lf, by permit	DM628 DM639, DM668- DM679	no open season
			accompanied by a c		RM768		
				o and arrow, crossbow, or shotgun only by permit. le online only, Oct 1-31 at <u>hunt.alaska.gov;</u> season	AM751	may be announced	
N			One bull with 50-inch antlers or antlers with 4 or more brow tines on at least one side by permit available online at hunt.alaska.gov or in person in Fairbanks, Delta Junction, Tok, Minto, Tanana, Nenana, and Central beginning July 1		RM781	Sept 1-Sept 25	
В	within Creamer's Field		only by permit avail	fork antlers or greater antlers by bow and arrow able online at <u>hunt.alaska.gov</u> or in person in action, Tok, Minto, Tanana, Nenana, and Central	RM781	Sept 1-Sept 30 Nov 21-Nov 27	
	Migratory Waterfowl Refuge	One antierless m	oose by bow and arrow only by permit	DM786 DM788	Sept 1-Nov 27		
R				pose by muzzleloader only by permit g, "HT" = Harvest ticket, "R" = Registration, "T" = Tie	DM789	Dec 1-Jan 31	

^{*}Hunt numbers starting with "D" = Drawing, "HT" = Harvest ticket, "R" = Registration, "T" = Tier II. See pages 14-15.

OPE	N TO:	R = RE	SIDENTS O	NLY B = RESIDENTS AND NONRESIDENTS	N = NON	RESIDENTS ONLY
OPEN TO:	UNIT/ AREA		В	AG LIMIT AND SPECIAL INSTRUCTIONS	PERMIT/ HUNT #*	SEASON
Мо	ose	continued				
В	- Tomamuci			bull with spike-fork or greater antlers by bow and arrow only by it available online at hunt.alaska.gov or in person in Fairbanks, a Junction, Tok, Minto, Tanana, Nenana, and Central beginning	RM781	Sept 1-Sept 30 Nov 21-Nov 27
	20B	of Fairbanks Management Area		antlerless moose by bow and arrow only by permit	DM786 DM788	Sept 1-Nov 27
R			Appl	moose by bow and arrow, crossbow, or shotgun only by permit. ications available online only, Oct 1-31 at hunt.alaska.gov ; season be announced.	AM751	may be announced
			OR (One bull by permit available online at <u>hunt.alaska.gov</u> or in person Fairbanks, Delta Junction, Tok, Minto, Tanana, Nenana, and Central beginning July 1		Aug 21-Aug 27
R	20B	within the Minto Fla Managen Area	ts nent 3	One bull with spike-fork antlers or 50-inch antlers or antlers with or more brow tines on at least one side by permit available online thunt.alaska.gov or in person in Fairbanks, Delta Junction, Tok, Minto, Tanana, Nenana, and Central beginning July 1	RM781	Sept 8-Sept 25
N				bull with 50-inch antlers or antlers with 4 or more brow tines on ast one side by permit	DM784	
R		drainage of the		by permit available online at <u>hunt.alaska.gov</u> or in person in s, Delta Junction, Tok, Minto, Tanana, Nenana, and Central July 1		
N	20B	Middle (East) Fork of the	least one	with 50-inch antlers or antlers with 4 or more brow tines on at side by permit available online at hunt.alaska.gov or in person mks, Delta Junction, Tok, Minto, Tanana, Nenana, and Central July 1	RM781	Sept 1-Sept 25
В		Chena River	gov or in	by bow and arrow only by permit available online at hunt.alaska. person in Fairbanks, Delta Junction, Tok, Minto, Tanana, Nenana, val beginning July 1		Sept 26-Sept 30
R		Salcha River	Fairbar beginni	lll by permit available online at <u>hunt.alaska.gov</u> or in person in oks, Delta Junction, Tok, Minto, Tanana, Nenana, and Central ong July 1		
N	20B	drainage upstream from and including	least on in Fairb	Ill with 50-inch antlers or antlers with 4 or more brow tines on at e side by permit available online at hunt.alaska.gov or in person banks, Delta Junction, Tok, Minto, Tanana, Nenana, and Central and July 1	RM781	Sept 1-Sept 25
В		Goose Creek	alaska.g	by bow and arrow only by permit available online at hunt. ov or in person in Fairbanks, Delta Junction, Tok, Minto, Tanana, and Central beginning July 1		Sept 26-Sept 30
		southeas		One bull by permit available online at <u>hunt.alaska.gov</u> or in person in Fairbanks, Delta Junction, Tok, Minto, Tanana,		Sept 1-Sept 15
R		Moose Co within a h	alf mile	One moose by bow and arrow, crossbow, or muzzleloader only by permit	DM783	Sept 21-Feb 28
	20B	of each side of OB the Richardson Highway excep Birch, Harding,		e Richardson by permit. Applications available online only, Oct 1-31 at		may be announced
N		and Lost closed ar	Lake	One bull with 50-inch antlers or antlers with 4 or more brow tines on at least one side by permit available online at <u>hunt</u> . <u>alaska.gov</u> or in person in Fairbanks, Delta Junction, Tok, Minto, Tanana, Nenana, and Central beginning July 1	RM781	Sept 5-Sept 15

^{*}Hunt numbers starting with "D" = Drawing, "HT" = Harvest ticket, "R" = Registration, "T" = Tier II. See pages 14-15.

OPE	N TO:	R = RESID	ENTS O	NLY B = RESIDENTS AND NONRESIDENTS	N = NON	RESIDENTS ONLY
OPEN TO:	UNIT/ AREA		В	AG LIMIT AND SPECIAL INSTRUCTIONS	PERMIT/ HUNT #*	SEASON
Мо	ose	continued	,			
R			Fairban beginnir	lll by permit available online at <u>hunt.alaska.gov</u> or in person in oks, Delta Junction, Tok, Minto, Tanana, Nenana, and Central ng July 1	RM781	Sept 1-Sept 15
	20B	remainder	Applica	OOSe by bow and arrow, crossbow, or shotgun only by permit. tions available online only, Oct 1-31 at hunt.alaska.gov ; season announced.	AM751	may be announced
N			least on in Fairb	Ill with 50-inch antlers or antlers with 4 or more brow tines on at e side by permit available online at hunt.alaska.gov or in person banks, Delta Junction, Tok, Minto, Tanana, Nenana, and Central and July 1	RM781	Sept 5-Sept 15
R				vailable online at <u>hunt.alaska.gov</u> or in person in Fairbanks, Delta Tanana, Nenana, and Central beginning July 1. Youth hunt only		Aug 25-Aug 31
N	20C	Junction, Tok, One bull with by permit avail	Minto, h 50-inc ilable or	vailable online at <u>hunt.alaska.gov</u> or in person in Fairbanks, Delta Tanana, Nenana, and Central beginning July 1 th antlers or antlers with 4 or more brow tines on at least one side nline at <u>hunt.alaska.gov</u> or in person in Fairbanks, Delta Junction, Nenana, and Central beginning July 1	RM781	Sept 1-Sept 25
R	20D	of the west b	ank of Rober ce of ea	Ank of Tanana River and east Johnson River, excluding that online at <a href="https://excluding-thitting.com/https://excluding-thitting.com/https://excluding-thitting.com/https://excluding-thitting.com/https://excluding-thitting.com/https://excluding-thitting.com/https://excluding.com/</th><th>RM749</th><th>Sept 1-Sept 15</th></tr><tr><th>R</th><th></th><th>within the Ro</th><th></th><th></th><th></th><th>Sept 1-Sept 15</th></tr><tr><th>N</th><th>20D</th><th>of the conflue
east and wes
and within 1
west of the w</th><th>st forks,
mile</th><th>tines on at least one side by permit available online at <u>hunt</u>. alaska.gov or in person in Fairbanks, Delta Junction, and Tok</th><th>RM749</th><th>Sept 5-Sept 15</th></tr><tr><th>R</th><th></th><th>south of the
north bank o
Tanana Rive
and west of t</th><th>r</th><th>One bull with spike-fork antlers or 50-inch antlers or antlers with 4 or more brow tines on at least one side by permit available online at hunt.alaska.gov or in person in Fairbanks, Delta Junction, and Tok beginning July 1	RM749	Sept 1-Sept 15
N	20D	west bank of Johnson Riv excluding the Delta Junction Managemen	er, e on	One bull with 50-inch antlers or antlers with 4 or more brow tines on at least one side by permit available online at <u>hunt</u> . <u>alaska.gov</u> or in person in Fairbanks, Delta Junction, and Tok beginning July 1	RM749	Sept 5-Sept 15
R		and the Biso Range Conti	n	One antlerless moose per lifetime, however, no person may take a cow accompanied by a calf, by permit. Youth hunt only	YM763	Sept 16-Sept 25
		Use Area		One bull per lifetime by permit. Youth hunt only	YM765	
R	20D	within the Bis	rolled	One antlerless moose per lifetime, however, no person may take a cow accompanied by a calf, by permit. Youth hunt only	YM763	Sept 16-Sept 25
		Use Area		One bull per lifetime by permit. Youth hunt only bull with spike-fork antlers or 50-inch antlers or antlers with 4 or	YM765	
R		within the	One	e brow tines on at least one side by permit bull with 50-inch antlers or antlers with 4 or more brow tines on	DM790	Sept 1-Sept 15
В	20D	Delta Junction Managemen	One	ast one side by permit moose, however, no person may take a calf or cow accompanied calf by permit. Qualified disabled, Purple Heart veterans only	DM795	
R		Area	One	e antlerless moose per lifetime, however, no person may take a accompanied by a calf, by permit. Youth hunt only	YM763	Sept 16-Sept 25
				bull per lifetime by permit. Youth hunt only	YM765	35p. 10 30p. 20

*Hunt numbers starting with "D or Y" = Drawing, "HT" = Harvest ticket, "R" = Registration, "T" = Tier II. See pages 14-15.

OPE	N TO:	R = RI	ESIDENTS ONLY	В	= RE	SIDENTS AND NONRESIDENTS	N	= NONE	RESIDENTS ONLY
OPEN TO:	UNIT/ AREA		BAG LIMIT	AND SP	ECIA	L INSTRUCTIONS		MIT/ IT #*	SEASON
Мо	ose	continued							
R	20D	within the Healy River	OR <u>alaska.gov</u> or in <u>July 1</u> One bull by per	person in	e-fork antlers by permit available online at <u>hunt.</u> rson in Fairbanks, Delta Junction, and Tok beginning t available online at <u>hunt.alaska.gov</u> or in person in			749	Aug 15-Aug 28
		drainage				Tok beginning July 1			Sept 1-Sept 20
N			Fairbanks, Delta Ju			e at <u>hunt.alaska.gov</u> or in person in beginning July 1			
В	20D	including east to in	the north bank of the the Volkmar River of clude the Billy Creek of the Healy River dra	lrainage, k drainage	ainage, at <u>hunt.alaska.gov</u> or in person in drainage, Fairbanks, Delta Junction, and Tok			749	Sept 1-Sept 20
В	20D	remainde	One hull by permit available online at hunt alaska gov or in person in					749	Sept 1-Sept 15
R	205		s of the Middle Fork		One	bull		<u>.</u>	Aug 24-Aug 28 Sept 8-Sept 17
N	20E		River upstream fror the Joseph Creek d			bull with 50-inch antlers or antlers 4 or more brow tines on at least one side	HT		Sept 8-Sept 17
		Ladue C	ontrolled Use Area,	led Use Area, One bull by permit				794	Nov 1-Dec 10
R		the 1) De	xcluding that portion within the 1) Dennison River rainage upstream of the ast Fork and downstream of		One bull by permit available online at hunt.alaska. gov or in person in Tok, Delta Junction, Eagle, and Fairbanks beginning Aug 1. May not possess RC860 at the same time as RM865				Aug 24-Aug 28 Sept 8-Sept 17
N	20E	Creek dr of Tom F 3) Ladue	Creek, and 2) Liberty ainage downstream Paine Creek, and River drainage on the mouth of the ork	or more availab Tok, De	One bull with 50-inch antlers or antlers with 4 or more brow tines on at least one side by permit available online at hunt.alaska.gov or in person in Tok, Delta Junction, Eagle, and Fairbanks beginning Aug 1. May not possess RC860 at the same time as RM865			RM865	Sept 8-Sept 17
R				n, Eagle, a	and Fa	ne at <u>hunt.alaska.gov</u> or in person in irbanks beginning Aug 1. May not 1865			Aug 24-Aug 28 Sept 8-Sept 17
N	20E	remainde	least one side by poin Tok, Delta Junc	ermit avail tion, Eagle	lable o	untlers with 4 or more brow tines on at online at <u>hunt.alaska.gov</u> or in person Fairbanks beginning Aug 1. May not RM865	RM	865	Sept 8-Sept 17
R	20F	downstre including	or in			rmit available online at <u>hunt.alaska.gov</u> Fairbanks, Delta Junction, Tok, Minto, a, and Central beginning July I	RM	781	Sept 5-Sept 25 Dec 1-Dec 15
R	20F	Tanana River drainage	Fairbanks, Delta Junction, Tok, Minto, Tanana, Nenana, and Central						Sept 5-Sept 25
R	20F	remainde	One bull by permit available online at <u>hunt.alaska.gov</u> or in person in					781	Sept 1-Sept 15

^{*}Hunt numbers starting with "D" = Drawing, "HT" = Harvest ticket, "R" = Registration, "T" = Tier II. See pages 14-15.

OPE	N TO:	R = RES	IDENTS O	NLY	B = RE	SIDENTS AND NONRI	ESIDENTS	N	= NON	RESIDENTS ONLY
OPEN TO:	UNIT/ AREA		В	AG LIMIT AN	D SPECIA	AL INSTRUCTIONS			RMIT/ NT #*	SEASON
Sh	eep									
В	20D	within Tok Manageme	nt Area	our regulatory years	DS	S102	Aug 10-Sept 20			
R			One ra	m with full-cur	l horn or la	arger by permit		DS	3203	
N	20A	portions within Delta	One ra	m with full-cur	l horn or la	urger every four regul	atory years by		3003 3207	Aug 10-Aug 25
R	20D	Controlled	One ra	m with full-cur	l horn or la	arger by permit		DS	5204	
N		Use Area	One ra	m with full-cur	l horn or la	arger every four regul	atory years by	DS	S205	Aug 26-Sept 20
R	20D	and west of	f the non	Highway; and th bank of the	Middle	One ram with full-one by permit	curl horn or larger	D	S206	Aug 10-Sept 20
N	20E			e River upstre oseph Creek d		One ram with full-of every four regulatory				7.43 10 Ocht 20
В	20E	that portion	within th	he Glacier Mod	untain Cor	ntrolled Use Area				no open season
R			One ra	m with full-cur	l horn or la	arger. Youth hunt onl	y			
N	20	remainder	One ra	-	l horn or la	arger every four regulo	atory years. Youth	ı	НT	Aug 1-Aug 5
R				m with full-cur						Aug 10-Sept 20
N						arger every four regul	atory years			7 tag 10 00pt 20
Wo		Iides must be Io nonresiden		ithin 30 days of tag required.	kill.					
В	20C	west of a line beginning at 63° 48.146' N. lat., 148° 59.934' W. long., north to 63° 49.445' N. lat., 148° 59.935' W. long., then								Aug 10-Apr 15
В	20	remainder					Ten wolves			Aug 1-Apr 30
Wo	lver	ine •Hid	es must b	e sealed within	30 days of	kill.				
В	20	One wolve	rine							Sept 1-Mar 31

*Hunt numbers starting with "D" = Drawing, "HT" = Harvest ticket, "R" = Registration, "T" = Tier II. See pages 14-15.

WING COLLECTIONS: Grouse and Ptarmigan Hunters

ADF&G is asking for your help in the collection of wings, tails, and heads from hunter harvested grouse and ptarmigan. These samples allow biologists to better understand sex and age structure of the harvest which is important for managing these valuable resources.

If you are interested in helping, please:

1. Remove from each bird:

a. One clean and intact wing (grouse and ptarmigan)

b. Tail fan (ONLY grouse), head (ONLY ptarmigan)

2. Place the wing and tail/head in a wing bag (available at your local ADF&G office) or other paper bag.

3. Record approximate location and date of harvest on the bag. Include contact information if you would like the results of your samples returned.

4. Wings can be taken to your nearest ADF&G office at your convenience OR mailed directly to:

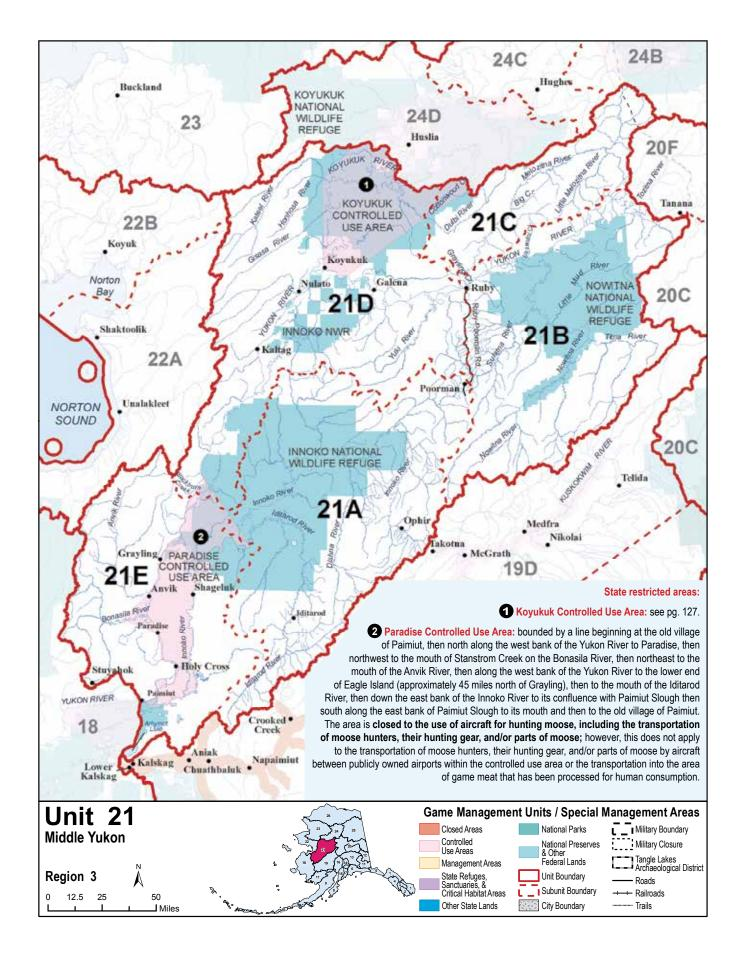
Alaska Dept. of Fish and Game
ATTN: Small Game Program
1801 S Margaret Dr, Ste 2
Palmer, AK 99645

Alaska Dept. of Fish and Game
ATTN: Small Game Program
1300 College Road
Fairbanks, AK 99701

(postage paid return envelopes also available at ADF&G offices)

5. The results of your samples will be returned to you quickly and a final report summarizing the status of small game will be sent to you or available online (http://smallgame.adfg.alaska.gov) by early summer for your review.

Your efforts will have a direct impact on understanding the fall harvest composition and age structure of these unique and valuable resources. Thank you!



Unit 21 Middle Yukon

Unit 21: drainages into the Yukon River and Arhymot Lake upstream from a line starting at the downriver boundary of Paimiut on the north bank of the Yukon River then south across the Yukon River to the northern terminus of the Paimiut Portage, then south along the Portage to its intersection with Arhymot Lake, then south along the northern and western bank of Arhymot Lake to the outlet at Crooked Creek (locally known as Johnson River) drainage then to, but not including, the Tozitna River drainage on the north bank, and to but not including the Tanana River drainage on the south bank, and excluding the Koyukuk River drainage upstream from the Dulbi River drainage:

Unit 21A: that portion of Unit 21 in the Innoko River drainage upstream from and including the Iditarod River drainage;

Unit 21B: that portion of Unit 21 in the Yukon River drainage upstream from Ruby and east of the Ruby-Poorman Road, downstream from and excluding the Tozitna River and Tanana River drainages, and excluding the Melozitna River drainage upstream from Grayling Creek;

Unit 21C: that portion of Unit 21 in the Melozitna River drainage upstream from Grayling Creek, and the Dulbi River drainage upstream from and including the Cottonwood Creek drainage;

Unit 21D: that portion of Unit 21 in the Yukon River drainage from and including the Blackburn Creek drainage upstream to Ruby, including the area west of the Ruby-Poorman Road, excluding the Koyukuk River drainage upstream from the Dulbi River drainage, and excluding the Dulbi River drainage upstream from Cottonwood Creek:

Unit 21E: that portion of Unit 21 in the Yukon River and Arhymot Lake drainages upstream from a line starting at the downriver boundary of Paimiut on the north bank of the Yukon River, then south across the Yukon River to the northern terminus of the Paimiut Portage, then south along the Portage to its intersection with Arhymot Lake, then along the northern and western bank of Arhymot Lake to the outlet at Crooked Creek (locally known as Johnson River) drainage, then to, but not including, the Blackburn Creek drainage, and the Innoko River drainage downstream from the Iditarod River drainage.

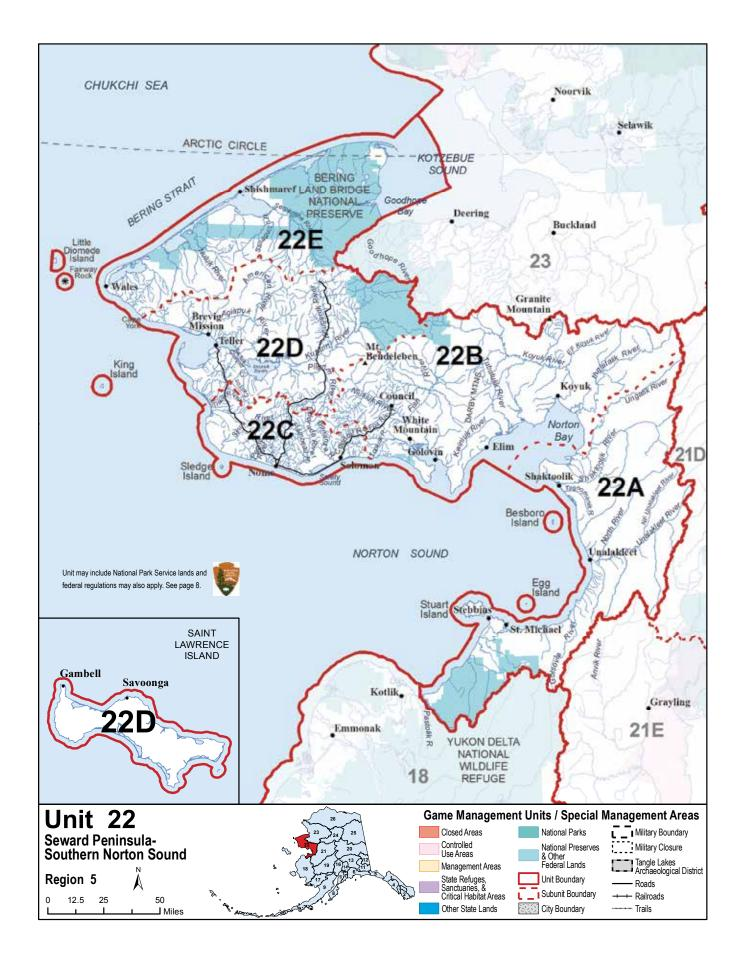
	N TO:		DENTS ONLY		В	Ť		TS AND NON		Sileani iloni t	N		RESIDENTS ONLY
OPEN TO:	UNIT/ AREA		BAG L	IMIT	AND SP	ECI	AL INS	TRUCTION	ıs			RMIT/ NT #*	SEASON
Bla	ck B	ear ·See p	ogs. 24-27 for	bear ii	nformatio	n and	nd salvag	ge requireme	nts.				
В	21	Three bears	S										no closed season
	•No resident locking-tag required. •Nonresident hunters must be accompanied by a guide, see pg. 10. •See pgs. 24-27 for additional bear hunting information. •Evidence of sex must remain naturally attached to the hide.												
R	21A	Two bears	every regulato	ry yea	r								no closed season
N	21E	One bear ev	very regulatory	year year									Aug 10-June 30
R	21B 21C	Two bears	every regulato	ry yea	r								Aug 10 June 20
N	21D	One bear ev	very regulatory	year									Aug 10-June 30
	In add	dition to other	r regulations,	subs	istence r	egul	lations a	apply to the	following	"Residents	Only	" hunt (see pg. 25)
R	21D	Two bears of McGrath beg	every regulato inning July 8	ry yea	r by perm	iit av	vailable	in Galena, F	airbanks, a	und	RI	B601	Aug 10-June 30
Cai	ribou		en prior to Oc or processed f							hindquarters	, and	ribs unt	il removed from
В		One bull										HT	Aug 10-Sept 20
R	21A	One bull by Takotna begin	permit availai nning Jan 15	ble in j	person at	licer	nse vend	lors in McGi	ath, Nikola	i, and	R	C795	Feb 1-Feb 28
В		within the N	owitna	One	caribou							HT	Aug 10-Sept 30
R	21B	River draina upstream fro Mud River d	om the Little					ble in perso cotna beginn		vendors in	R	C795	Feb 1-Feb 28
В	21B	north of the	Yukon River	and c	lownstre	am f	from Uk	awutni Cre	ek				no open season
В	21B	remainder	One caribo	u								HT	Aug 10-Sept 30
В	21C	Dulbi River	drainage and	Melo	zitna Riv	er d	drainage	es downstre	am from E	Big Creek			no open season
В	21C	remainder	One caribo	u								HT	Aug 10-Sept 30
R	21D		Yukon River Koyukuk Rive		Two ca	ribo	ou may b	oe taken duri	ng winter s	eason		HT	may be announced
R	21D	remainder Five caribou per day, however, calves may not be taken HT						HT	July 1-Oct 14 Feb 1-June 30				
	210 /	_		Cows		'S		Sept 1-Mar 31					
N		One bull, however, calves may not be taken									Aug 1-Sept 30		

OPE	N TO:	R = RI	SIDENTS ONLY	В	= RESIDENTS AND NONRESID	ENTS	N = NON	RESIDENTS ONLY			
OPEN TO:	UNIT/ AREA		BAG LIMIT AN	D SF	PECIAL INSTRUCTIONS		PERMIT/ HUNT #*	SEASON			
Ca	ribou	continu	ed								
В	21E	One cari	oou				HT	Aug 10-Sept 30			
Мо	ose	 Proxy hunting restrictions apply, see pg. 12. 50-inch antlers and brow tines are defined on pgs. 30-31. Meat taken prior to Oct 1 must remain on the bones of the front quarters, hindquarters, and ribs untifield or processed for human consumption. In bag limit, "moose" means an animal of either sex; "bull" means a male moose. In all hunts limited to one sex, evidence of sex must remain naturally attached to the meat. Nonresident moose hunters are required to successfully complete a Nonresident Moose Hunter Oriento hunting, proof of completion is required in the field, see pg. 31. 									
R	21A	ADF&G i One bull side by pe	ered bull by permit availa n McGrath, Anchorage, Pa with 50-inch antlers or ant mit available online at <u>hur</u> n, Palmer, or Fairbanks Au	least one	RM835	Sept 5-Sept 25					
R	21B	upstream drainage	Nowitna River drainage from the Little Mud Rive and outside a corridor	er	One bull One bull		HT	Aug 22-Aug 31			
N			two miles on either side cluding, the Nowitna Riv		One bull with 50-inch antlers of 4 or more brow tines on at least			Sept 5-Sept 25			
			or in person at lice	One bull by permit available online at hunt.alaska.gov or in person at license vendors in Units 21B, 21D, 24, and ADF&G in Fairbanks beginning Aug 5 Trophy value must be destroyed			RM834	Aug 22-Aug 31 Sept 5-Sept 25			
R	21B	remainde	One bull by perm	DM802 DM806 DM808 DM810	Sept 5-Sept 25						
N				One bull with 50-inch antlers or antlers with 4 or more brow tines on at least one side by permit							
R	21C	Dulbi Riv drainage outside ti Koyukuk Controlle Use Area	Units 21B, 21D, 24, and one bull with 50-includes to one side by perm at license vendors in U	nd Al h anti vit avo	ble at <u>hunt.alaska.gov</u> or at licer DF&G in Fairbanks Aug 5 lers or antlers with 4 or more br ailable online at <u>hunt.alaska.gov</u> 21B, 21D, 24, and ADF&G in F	ow tines on at	RM838	Sept 5-Sept 25			
R N	21C	remainde	One bull	antle	ers or antlers with 4 or more bro	w tines on at	НТ	Sept 5-Sept 25			
R					uilable at a check station rtment, Huslia or Hughes	Trophy value must be destroyed	RM832	Sept 1-Sept 25			
	21C	within the Koyukuk	One bull by perm	it			DM828	Sept 5-Sept 14			
	21D	Controlle					DM830	Sept 16-Sept 25			
N		Use Area		One bull with 50-inch antlers or antlers with 4 or more brow tines on at least one side by permit			DM823 DM827 DM825	Sept 5-Sept 14			
		*Unt	ers starting with "D" = Draw	trotion "T" - Tier	DM829	Sept 16-Sept 25					

^{*}Hunt numbers starting with "D" = Drawing, "HT" = Harvest ticket, "R" = Registration, "T" = Tier II. See pages 14-15.

OPE	N TO:	R = RESID	ENTS ONLY	B = RESIDENTS AND	NONRESIDE	NTS	N = NONE	RESIDENTS ONLY
OPEN TO:	UNIT/ AREA		BAG LIMIT AN	D SPECIAL INSTRUCT	IONS		PERMIT/ HUNT #*	SEASON
Мо	ose	continued						
R	21D	south of the south bank of the Yukon River, downstream of the up-rive entrance of	a calf, by perm at ADF&G in a OR One bull by p gov or in perso 24, and ADF&	however, no person may to it available online at <u>hunt.</u> Galena and Fairbanks beg ermit available online at <u>h</u> on at license vendors in Un G in Fairbanks beginning	<u>alaska.gov</u> o ginning Feb 2 gunt.alaska. gits 21B, 21D	Trophy	RM831 RM834	may be announced Aug 22-Aug 31 Sept 5-Sept 25
N		Kala Slough, and west of Kala Creek		One bull by permit One bull with 50-inch antlers or antlers with 4 or more brow tines on at least one side by permit				
			One bull by perm	it available online at <u>hunt.</u> t license vendors in Units 2 n Fairbanks beginning Aug	21B, 21D,	Trophy value must be destroyed	RM834	Aug 22-Aug 31 Sept 5-Sept 25
R	21D	remainder	One bull by perm	it				Sept 5-Sept 25
N			One bull with 50-inch least one side by permi	antlers or antlers with 4 c	tines on at	DM815- DM820		
				ailable online at <u>hunt.alask</u> DF&G (McGrath and Fair			RM836	Sept 1-Sept 25
R	21E	available o		may take a cow accompan or in person at license ve eb 2			RM837	Feb 15-Mar 15
N		One bull with by permit	h 50-inch antlers or ant	tlers with 4 or more brow t	ines on at led	ast one side	DM837 DM839	Sept 5-Sept 25
Mu	skox		king-tag required. evidence of sex must re	emain naturally attached to	o the meat.			
В	21A 21B 21C 21E							no open season
R	21D	One bull by j					DX080	Feb 1-Mar 15
Wo			ealed within 30 days of locking-tag required.	kill.				
В	21	Ten wolves						Aug 1-Apr 30
Wo	lver	ine •Hides	must be sealed within.	30 days of kill.				
В	21	One wolveri	ne					Sept 1-Mar 31

^{*}Hunt numbers starting with "D" = Drawing, "HT" = Harvest ticket, "R" = Registration, "T" = Tier II. See pages 14-15.



Unit 22 Seward Peninsula-Norton Sound

Unit 22: Bering Sea, Norton Sound, Bering Strait, Chukchi Sea, and Kotzebue Sound drainages from, but excluding, the Pastolik River drainage in southern Norton Sound to, but not including, the Goodhope River drainage in southern Kotzebue Sound, and all adjacent islands in the Bering Sea between the mouths of the Goodhope and Pastolik rivers, and all seaward waters and lands within three miles of these coastlines;

Unit 22A: that portion of Unit 22 in Norton Sound drainages from, but excluding, the Pastolik River drainage to, and including, the Ungalik River drainage, and Stuart and Besboro islands;

Unit 22B: that portion of Unit 22 in Norton Sound drainages from, but excluding, the Ungalik River drainage to, and including, the Topkok Creek drainage; Unit 22C: that portion of Unit 22 in Norton Sound and Bering Sea drainages from, but excluding, the Topkok Creek drainage to, and including, the Tisuk River drainage, and King and Sledge islands;

Unit 22D: that portion of Unit 22 draingin into the Bering Sea north of but not including the Tisuk River to and including Cape York, and St. Lawrence Island; Unit 22E: that portion of Unit 22 in Bering Sea, Bering Strait, Chukchi Sea, and Kotzebue Sound drainages from Cape York to, but excluding, the Goodhope River drainage, and including Little Diomede Island and Fairway Rock.

	N TO:		SIDENTS ONLY			ENTS AND NONRESIDENTS	N	= NON	RESIDENTS ONLY		
OPEN TO:	UNIT/ AREA		BAG LIN	IT AND SPE	CIAL I	NSTRUCTIONS	l	RMIT/ NT #*	SEASON		
Bla	ck B	ear ·See	e pgs. 24-27 for bed	ır information	and sal	vage requirements.					
В	22	Three bea	ars						no closed season		
	•No resident locking-tag required. •See pgs. 24-27 for additional bear hunting information. •Nonresident hunters must be accompanied by a guide, see pg. 10. •Evidence of sex must remain naturally attached to the hide.										
R	22A		nd including the			egulatory year			Aug 1-May 31		
N		Golsovia F	River drainage	One bear ev		gulatory year			,		
R	22A	remainder	Two bears every						Aug 1-June 15		
R		Two bear			ar				Aug 1-June 30		
N	22B		If undersubscribed, surplus permits will be available, contact ADF&G in Nome at (907) 443-2271								
R	22C	license ven		inning July 1.	Harves	e online at <u>hunt.alaska.gov</u> or at st quota to be announced; season will d.	RB	670	Aug 1-June 30		
N	220	One bear	every regulatory ye	ear by permit		If undersubscribed, surplus permits will be available, contact ADF&G in Nome at (907) 443-2271	DE	685	Aug 1-Oct 31 Apr 1-June 15		
R		Two bears	s every regulatory	year			l		Aug 1-June 30		
N	22D 22E		every regulatory yo	·		If undersubscribed, surplus permits will be available, contact ADF&G in Nome at (907) 443-2271	DB	690	Aug 1-June 15		
	In add			bsistence reg	ulation	s apply to the following "Residents	Only"	hunts	(see pg. 25)		
R	22A		nd including the River drainage	Two bears of Nome beginns	-	egulatory year by permit available in v 1			Aug 1-May 31		
R	22A	remainder	8699	Aug 1-June 15							
R	22B 22D 22E		s every regulatory	บบชช	Aug 1-June 30						
R	22C	One bear	ne bear every regulatory year by permit available in Nome beginning July 1								

^{*}Hunt numbers starting with "D" = Drawing, "HT" = Harvest ticket, "R" = Registration, "T" = Tier II. See pages 14-15.

OPE	N TO:	R = RESI	DENTS ONLY	В	= RESIDENTS AND NONRESIDENTS		N = NON	RESIDENTS ONLY
OPEN TO:	UNIT/ AREA		BAG I	IMIT AND S	SPECIAL INSTRUCTIONS		PERMIT/ HUNT #*	SEASON
Car	ribou				nce of sex must remain naturally attached nimal of either sex; "bull" means male ca			female caribou.
R		north of the			only one of which may be a cow by hunt.alaska.gov or in person in Nome	Bulls	RC800	no closed season
	22A	Golsovia River			n Unit 22 beginning June 20	Cow	NC000	July 1-Mar 31
N		drainage	One bull				HT	Aug 1-Sept 30
R	22A	remainder	Jan 31; cows	may not be ta <u>ov</u> or in perso	o to 5 per day. Bulls may not be taken Oct ken Apr 1-Aug 31. Permit available onlin on in Nome and license vendors within Un	e at	RC800	may be announced
N			One bull				HT	
		west of Gol west of the	west banks	cow by perm	ibou total, only one of which may be a it available online at hunt.alaska.gov or	Bulls		
R		of Fish and rivers below	v the Libby	22 beginning		Cow	RC800	may be announced
	22B	River (exclu Libby River and Niukluk drainage ak	drainage River	taken Apr 1-	ibou total, up to 5 per day. Cows may n Aug 31. Permit available online at <u>hunt.a</u> rson in Nome and license vendors within t une 20	<u>laska.</u>		announced
N		mouth of th River)	e Libby	One bull			НТ	may be announced
				bou total, only one of which may be a cow by permit ine at hunt.alaska.gov or in person in Nome and rs within Unit 22 beginning June 20			D0000	no closed season
R	22B	remainder					RC800	July 1-Mar 31
N			One bull				HT	Aug 1-Sept 30
R	22C	may not be to	aken Apr 1-Au	g 31. Permit c	Bulls may not be taken Oct 15-Jan 31; convailable online at <u>hunt.alaska.gov</u> or in p to 22 beginning June 20		RC800	may be announced
N		One bull					HT	
			available onl	ine at <u>hunt.alc</u>	nly one of which may be a cow by permit uska.gov or in person in Nome and t 22 beginning June 20	Bulls		
R	22D	Pilgrim River drainage	Fifteen cari 31. Permit av	bou total , սր ailable online	o to 5 per day. Cows may not be taken Api e at <u>hunt.alaska.gov</u> or in person in Nome t 22 beginning June 20	· 1-Aug	RC800	may be announced
N			One bull				НТ	may be announced
R		in the Kuzit drainage (e	rin River excluding the		ibou total, only one of which may be a it available online at <u>hunt.alaska.gov</u> or	Bulls	RC800	no closed season
K	22D	Pilgrim River drainage) and the Agiapuk River			in person in Nome and license vendors within Unit 22 beginning June 20			July 1-Mar 31
N		drainage		One bull			HT	Aug 1-Sept 30
R	22D	remainder	Jan 31; cows	may not be ta <u>ov</u> or in perso	o to 5 per day. Bulls may not be taken Oct ken Apr 1-Aug 31. Permit available onlin on in Nome and license vendors within Un	e at	RC800	may be announced
N			One bull	_			HT	

^{*}Hunt numbers starting with "D" = Drawing, "HT" = Harvest ticket, "R" = Registration, "T" = Tier II. See pages 14-15.

OPE	N TO:	R = RESID	DENTS ONLY	B = RESIDENTS A	ND NONRESIDENTS	N = NON	RESIDENTS ONLY
OPEN TO:	UNIT/ AREA		BAG LIMI	T AND SPECIAL INSTRU	ICTIONS	PERMIT/ HUNT #*	SEASON
Car	ibou	continued					
R		east of and including the		oou total, only one of which le online at <u>hunt.alaska.gov</u>		RC800	no closed season
	22E	Sanaguich River	Nome and lices	nse vendors within Unit 22 b			July 1-Mar 31
N		drainage	One bull			HT	Aug 1-Sept 30
R	22E	remainder	Jan 31; cows may	s may not be taken Oct 15- Permit available online at ense vendors within Unit 22	RC800	may be announced	
N			One bull			HT	
Мо	ose	• 50-inch antle • In all hunts a • Nonresident	limited to one sex, moose hunters are	s are defined on pgs. 30-31. evidence of sex must remain	n naturally attached to the meat mplete a Nonresident Moose H pg. 31.		tion course prior
R	22A	north of the	One bull	<u> </u>			Aug 1-Sept 30
N	•	Egavik Cree drainage	One bull with at least one side	n 50-inch antlers or antlers w de	vith 4 or more brow tines on	HT	Sept 1-Sept 20
R	22A	Unalakleet River drainage and all drainages flowing into Norton Sound north One bull by permit available online at hunt.alaska.ge and in person in Unalakleet beginning Jul 2. Harvest quota to be announced; season will be closed by emergency order when quota is reached.				RM841	Aug 1-Sept 30
	•		d south of g the Egavik	One antlered bull by pe hunt.alaska.gov and in per Unalakleet beginning Nov	rson at license vendors in	RM844	Dec 1-Feb 28
N		Creek draina	age				no open season
R			One bull				Aug 1-Sept 30
	22A	remainder	∟ One antlere			HT	Jan 1-Jan 31
N			least one side	0-inch antlers or antlers with	1 4 or more brow tines on at		Sept 1-Sept 30
R		east of the	OR ——	bull		HT	Aug 1-Sept 30
N	22B	Darby Mtns. including Kw Tubutulik, Ko and Inglutali drainages	viniuk, oyuk, ik river antlers w	antlered bull With 50-inch antlers or with 4 or more brow tines st one side by permit	If undersubscribed, surplus permits will be available, contact ADF&G in Nome at (907) 443-2271	DM845	Nov 1-Dec 31
R	22B	remainder	Nome, Teller OR quota to be a when quota i.		July 25-Aug 25. Harvest osed by emergency order	RM840	Sept 1-Sept 14
	•	. Smanraor	One antlered bull by permit available in person in White Mou and Golovin beginning Dec 1. Harvest quota to be announced; s will be closed by emergency order when quota is reached.	uota to be announced; season	RM843	Jan 1-Jan 31	
N					et "R" = Registration "T" = Tier		no open season

^{*}Hunt numbers starting with "D" = Drawing, "HT" = Harvest ticket, "R" = Registration, "T" = Tier II. See pages 14-15.

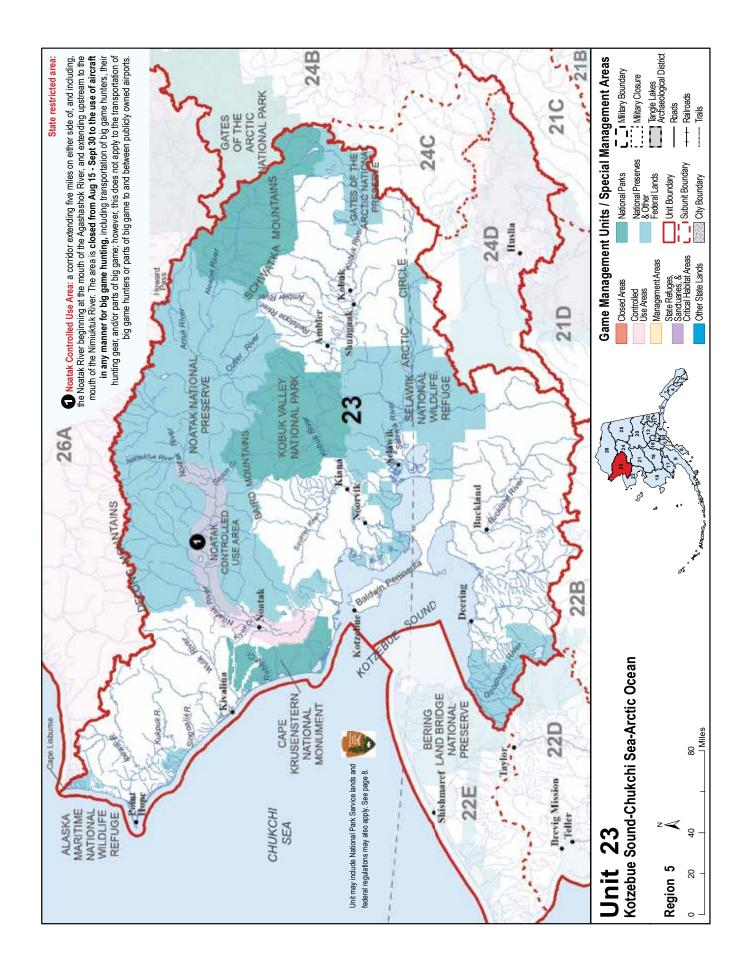
OPE	N TO:	R = RESIDENTS ONLY B = RESIDENTS AND NONRESIDENTS					DENTS	N = NON	RESIDENTS ONLY
OPEN TO:	UNIT/ AREA		BAG LIMIT	AND SF	PECIAL INST	RUCTIONS		PERMIT/ HUNT #*	SEASON
Мо	ose	continued							
R		or will be d	ill by permit availabi ite Mountain from Ju closed by emergency itlered bull by pern	ly 25-Au order wh uit availa	g 25. Harvest q en quota is rea ble online at <u>hı</u>	nuota to be annot iched. <u>int.alaska.gov</u> or	inced; season in person	RM840	Sept 1-Sept 14
	22C		g Mission, Golovin, . ced Jan 1 - Jan 31.	Nome, Te	eller, and White	e Mountain. Seas	on may be	RM849	announced
N		One bull was side by perm Mountain from	ith 50-inch antlers of it available in perso om July 25-Aug 25. I order when quota is r	ler, and White	RM840	Sept 1-Sept 14			
R	22D	(includes Kand Pilgrim	rivers), and or	Missic from J	on, Golovin, No July 25-Aug 25. 1 will be closed	available in pers ome, Teller, and Harvest quota t by emergency o	White Mountain	RM840	Sept 1-Sept 14
	•	bank of Car beginning a Creek conti	inuing to	<u>hunt.a</u> Golov	<u>laska.gov</u> or in	by permit availa person in Brevi; er, and White Mo nn 1-Jan 31.	g Mission,	RM849	may be announced
N		Tuksuk Cha							no open season
R	22D	remainder	Nome, Teller, a OR to be announced is reached.	nd White d; season	Mountain fron will be closed	n in Brevig Missi n July 25-Aug 25 by emergency on	. Harvest quota der when quota	RM840	Aug 10-Sept 14
	220	remainder		g Missior	ı, Golovin, Non	e online at <u>hunt.c</u> ne, Teller, and W 1.		RM849	may be announced
N									no open season
R	22E	One bu	ıll ıtlered bull					НТ	Aug 1-Dec 31 Jan 1-Mar 15
N	•		ith 50-inch antlers of	antlers	with 4 or more	brow tines on at	least one side	DM855	Sept 1-Sept 14
Mu	skox	• C Feder • Subsisten • Aircraft 1 • No reside • In all hur	ral restrictions may once muskox hunts are may NOT be used to ent locking-tag requints limited to one sex identification inform	open to transport red in suit, evidence	Alaska residen t muskox hunte bsistence musk e of sex must re	rs, muskox, or m ox hunts.		eat.	ce hunts.
R	22A	One bull by						TX090	Aug 1-Mar 15
R	22B		Darby Mtns., includ Ibutulik, Koyuk and			One bull by pe	rmit	TX105	Aug 1-Mar 15
R	22B	remainder One bull by permit						TX105	Jan 1-Mar 15
R	22C	that portion of the Snake River drainage downstream of the Glacier Creek confluence and including the Glacier Creek drainage, that portion of the Nome One Orientation River drainage downstream of and including the Calculate Transport of the Nome One Orientation River drainage downstream of and including the One Orientation River drainage downstream of and including the One Orientation River drainage downstream One One Orientation Orientation One Orientation Orientation One Orientation One Orientation One Orientation One Orientation Orientation One Orientation One Orientation One Orientation Orientation One Orientation Orie						TX095	Aug 1-Mar 15
		Basin Creek and Shepard Creek drainages, and all by permit see permit					conditions for	TX096	

^{*}Hunt numbers starting with "D" = Drawing, "HT" = Harvest ticket, "R" = Registration, "T" = Tier II. See pages 14-15.

OPE	N TO:	R = RESI	DENTS ONLY	B = RESIDENTS AND NONRI	ESIDENTS	N = NONE	RESIDENTS ONLY					
OPEN TO:	UNIT/ AREA		BAG LIMIT ANI	D SPECIAL INSTRUCTIONS		PERMIT/ HUNT #*	SEASON					
Mu	skox	continued										
R	22C	the east bar drainage, 2) Creek conflu 3) the Nome Basin Creek the Nome R	nk of the Penny River a the Snake River drain uence and excluding the River drainage upstra and Shepard Creek o	nage upstream of the Glacier the Glacier Creek drainage, eam of and excluding the drainages, and 4) between west bank of the Flambeau	One muskox by permit	TX096	Aug 1-Mar 15					
R	22C	remainder					no open season					
R	22D	of the unnar	med creek originating a	r drainage, west of the west b at the unit boundary opposite ek and west of the west bank ith Tuksuk Channel	One bull by	TX103	Jan 1-Mar 15					
R	22D		er drainage (Includes nd Pilgrim rivers)	One bull by permit		TX102	Jan 1-Mar 15					
R	22D	remainder	One bull by permit			17.102	Aug 1-Mar 15					
R	22E	One bull by	permit			TX104	Aug 1-Mar 15					
Wo	olf ·	Hides must be	sealed within 30 days of	kill.								
В	B 22 Twenty wolves Aug 1-May 31											
Wo	Wolverine • Hides must be sealed within 30 days of kill.											
В	22	One wolver	rine				Sept 1-Mar 31					

*Hunt numbers starting with "D" = Drawing, "HT" = Harvest ticket, "R" = Registration, "T" = Tier II. See pages 14-15.





nit 23 Kotzebue

Unit 23: Kotzebue Sound, Chukchi Sea, and Arctic Ocean drainages from and including the Goodhope River drainage to Cape Lisburne, and all seaward waters and lands within three miles of these coastlines.

	N TO:		DENTS ONLY B = RESIDENTS AND NONRESIDENTS	N = NON	RESIDENTS ONLY					
OPEN TO:	UNIT/ AREA		BAG LIMIT AND SPECIAL INSTRUCTIONS	PERMIT/ HUNT #*	SEASON					
Bla	ck B		gs. 24-27 for bear information and salvage requirements. ederal restrictions may apply, see pg. 8.							
В	23	Three bear			no closed season					
	wn/ zzly									
R			every regulatory year		no closed season					
N	23		s every regulatory year by permit available online at <u>hunt.alaska.gov</u> or in Kotzebue, Nome, and Galena beginning July 1	RB760	Aug 1-Oct 31					
		person at	s every regulatory year by permit available online at <u>hunt.alaska.gov</u> or in Kotzebue, Nome, and Galena beginning April 1	RB770	Apr 15-May 31					
	In add		regulations, subsistence regulations apply to the following "Residents	Only" hunt (see pg. 25)					
R	23	Two bears	every regulatory year by permit available in Kotzebue beginning July 1	RB700	no closed season					
Cai	ibou	 Meat take the field In all hu In bag li 	al restrictions may apply, see pg. 8. In prior to Oct 1 must remain on the bones of the front quarters, hindquarters or processed for human consumption. Its limited to one sex, evidence of sex must remain naturally attached to the nit, "caribou" means an animal of either sex; "bull" means male caribou; ".	neat.						
R	23	north of and including Singoalik	Fifteen caribou total , only one of which may be a cow by permit available online at <u>hunt.alaska.gov</u> or in person in Kotzebue, Utqiagvik, and at license vendors in Units 23 and 26A beginning June 3	RC907	no closed season					
N		River drainage	One bull by permit	DC923	Aug 1-Sept 30					
R	23		Fifteen caribou total, only one of which may be a cow by permit available online at hunt.alaska.gov or in person in	RC907	no closed season					
		remainder	Kotzebue, Utqiagvik, and at license vendors in Units 23 and 26A beginning June 3		Sept 1-Mar 31					
N			One bull by permit	DC923	Aug 1-Sept 30					
Мо	ose	50-inch antIn bag limitIn all huntsMeat taken	restrictions may apply, see pg. 8. ers and brow tines are defined on pgs. 30-31. "moose" means an animal of either sex; "bull" means a male moose. limited to one sex, evidence of sex must remain naturally attached to the mea orior to Oct 1 must remain on the bones of the front quarters, hindquarters, a essed for human consumption.		emoved from the					
R	22	north of and	One antlered bull by permit available in person at license vendors within Unit 23 villages June 3-July 15	RM880	July 1-Dec 31					
K	23 Singoalik River		One bull with 50-inch antlers or antlers with 4 or more brow tines on at least one side	НТ	Sept 1-Sept 20					
N		drainage			no open season					
P	22		Cone antiered bull by permit available in person at license vendors within Unit 23 villages June 3-July 15	RM880	Aug 1-Dec 31					
R	23	remainder	One bull with 50-inch antlers or antlers with 4 or more brow tines on at least one side	НТ	Sept 1-Sept 20					
N		no open season								
			starting with "D" = Drawing "HT" = Harvest ticket "R" = Registration "T" = Tie							


*Hunt numbers starting with "D" = Drawing, "HT" = Harvest ticket, "R" = Registration, "T" = Tier II. See pages 14-15.

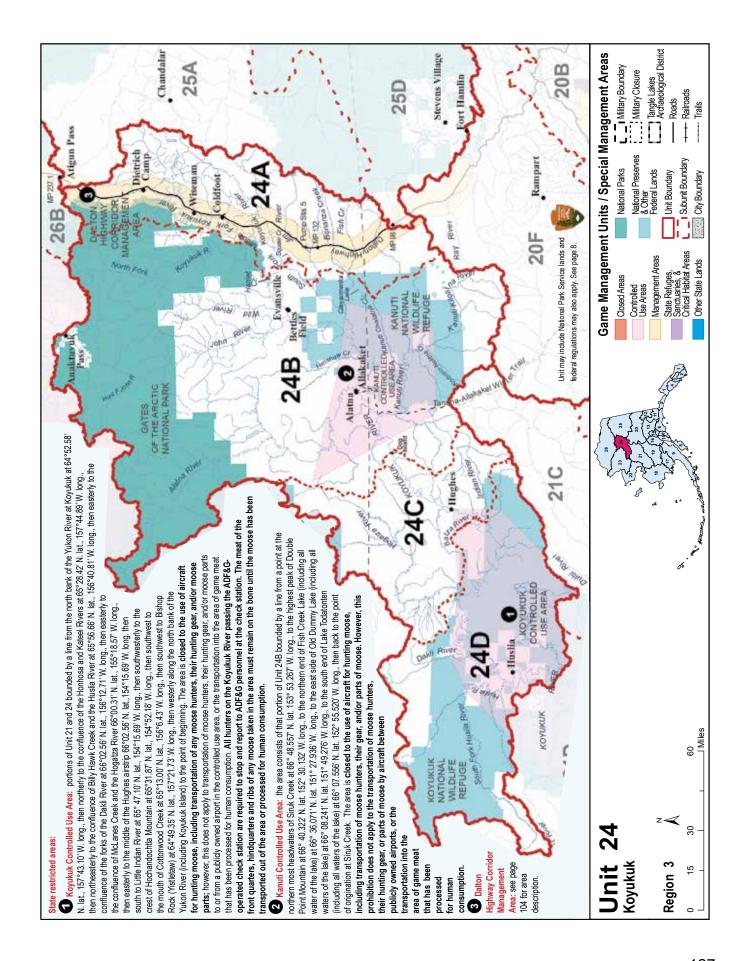
>>> Unit 23 pilots: see pg. 126. < < <

OPE	N TO:	R = RESI	DENTS ONLY	В	= RE	SIDENTS AND NONRESIDENTS	N = NOI	NRESIDENTS ONLY				
OPEN TO:	UNIT/ AREA		BAG LI	MIT AND SPI	ECIA	L INSTRUCTIONS	PERMIT/ HUNT #*	SEASON				
Mu	 Federal restrictions may apply, see pg. 8. Subsistence muskox hunts are open to Alaska residents only. Aircraft may NOT be used to transport muskox hunters, muskox, or muskox hunting gear in subsistence hunts. No resident locking-tag required in subsistence muskox hunts. In all hunts limited to one sex, evidence of sex must remain attached naturally to the meat. Muskox identification and trophy destruction information on pg. 32. 											
R	23	of and inclu	ninsula west Iding the Diver drainage	One bull by	One bull by permit			Aug 1-Mar 15				
R	23	that portion west of Kob drainage		One bull by permit		All skulls require trophy destruction at time of take in the field subject to permit conditions; specimens required	TX107	Aug 1-Mar 15				
R	23	Sheshalik S	Spit	One bull by permit		All skulls require trophy destruction at time of take in the field subject to permit conditions; specimens required	TX117	July 1-Oct 31 June 1-June 30				
В	23	remainder						no open season				
She	еер	• C Federal	restrictions ma	y apply, see pg	g. 8.							
В	23							no open season				
Wo			trictions may ap sealed within 30									
В	23	Twenty wo	lves					Aug 1-Apr 30				
Wo	lver		Federal restricti es must be seale									
В	23	One wolve	rine					Sept 1-Mar 31				

*Hunt numbers starting with "D" = Drawing, "HT" = Harvest ticket, "R" = Registration, "T" = Tier II. See pages 14-15.

In Unit 23, a pilot may not transport parts of **big game** with an aircraft without having, in actual possession, a certificate of successful completion of an ADF&G-approved education course regarding big game hunting and meat transportation in this unit; however, this provision does not apply to the transportation of parts of big game between state maintained airports. Contact the Kotzebue ADF&G office at 1-800-478-3420 or (907) 442-3420 or for more information visit <u>hunt.alaska.gov</u>.





Unit 24: the Koyukuk River drainage upstream from but not including the Dulbi River drainage;

Unit 24A: that portion of Unit 24 in the Middle Fork of the Koyukuk River drainage upstream from but not including the Harriet Creek and North Fork Koyukuk River drainages, the South Fork of the Koyukuk River drainage upstream from Squaw Creek, the Jim River drainage, the Fish Creek drainage upstream from and including the Bonanza Creek drainage, to the 1,410-foot peak of the hydrologic divide with the northern fork of the Kanuti Chalatna Creek near 66° 33.303' N. lat., 151° 03.637' W. long. and following the unnamed northern fork of the Kanuti Chalatna Creek to the confluence of the southern fork of the Kanuti Chalatna Creek near 66° 27.090' N. lat., 151° 23.841' W. long., 4.2 miles south by southwest (194° true) of Clawanmenka Lake and following the unnamed southern fork of the Kanuti Chalatna Creek to the hydrologic divide with the Kanuti River drainage near 66° 19.789' N. lat., 151° 10.102' W. long., 3.0 miles east by northeast (79° true) from the 2,055-foot peak on that divide, and the Kanuti River drainage upstream from the confluence of an unnamed creek near 66° 13.050' N. lat., 151° 05.864' W. long., 0.9 miles south by southeast (155° true) of a 1,980-foot peak on that divide, and following that unnamed creek to the Unit 24 boundary on the hydrologic divide to the Ray River drainage near 66° 04.683' N. lat., 150° 49.9' W. long. at the 2,920-foot peak of that divide;

Unit 24B: that portion of Unit 24 in the Koyukuk River drainage upstream from Dog Island to the Unit 24A boundary;

Unit 24C: that portion of Unit 24 in the Hogatza River drainage, the Koyukuk River drainage upstream from Batza River on the north side of the Koyukuk River, and upstream from and including the Indian River drainage on the south side of the Koyukuk River to the Unit 24B boundary; **Unit 24D:** the remainder of Unit 24.

OPE	N TO:	R = RES	IDENTS ONLY	NRESIDENTS	N = NON	RESIDENTS ONLY							
OPEN TO:	UNIT/ AREA		BAG LIMIT AN	D SP	ECIAL INSTRUCTION	NS	PERMIT/ HUNT #*	SEASON					
Bla	ck B		e pgs. 24-27 for bear info ortions of Unit 24A are wi				ee pg. 104.						
В	24	Three bea	rs					no closed season					
 No resident locking-tag required. Nonresident hunters must be accompanied by a guide, see pg. 10. See pgs. 24-27 for additional bear hunting information. Evidence of sex must remain naturally attached to the hide. Portions of Unit 24A are within the DHCMA and additional restrictions apply, see pg. 104. 													
В	24A	One bear	every regulatory year		July 25-June 30								
R	24B 24C	Two bears	Two bears every regulatory year										
N	24C 24D	One bear	One bear every regulatory year										
	In add	lition to othe	r regulations, subsister	nce re	egulations apply to the	following "Residents	Only" hunts ((see pg. 25)					
R	24A	One bear of beginning Ja	every regulatory year by p uly 8	permi	t available in Galena, Fo	airbanks and McGrath							
R	24B 24C 24D		s every regulatory year by ginning July 8	pern	nit available in Galena, l	Fairbanks and	RB601	Aug 10-June 30					
Cai	ribou	• Meat ta the field • In all hi	imit, "caribou" means ar ken prior to Oct 1 must ro or processed for human unts limited to one sex, ev s of Unit 24A are within t	emain consi idenc	on the bones of the fron imption. e of sex must remain nat	t quarters, hindquarters urally attached to the m	e, and ribs unt eat.						
R	24A	south of the	e south bank of the Kai	nuti F	River One caribou		HT	Aug 10-Mar 31					
N			Ten caribou					Aug 10-Sept 30					
R	24A	remainder	Two bulls				HT	July 1 - Apr 30 Aug 1-Sept 30					
R	245	from and in	e south bank of the Kar acluding that portion of	HT	Aug 10-Mar 31								
N	24B	drainage, bounded by the southeast bank of the Kodosin- Nolitna Creek, then downstream along the east bank of the Kanuti-Kilolitna River to its confluence with the Kanuti River						Aug 10-Sept 30					
R	0.45		Five caribou per day, however, calves may not be taken					July 1-Oct 14 Feb 1-June 30					
	24B	remainder	Cows			HT	July 15-Apr 30						
N			One bull, however, can		Aug 1-Sept 30								

^{*}Hunt numbers starting with "D" = Drawing, "HT" = Harvest ticket, "R" = Registration, "T" = Tier II. See pages 14-15.

OPE	N TO:	R	= RESI	DENTS O	NLY	В	= RESIDENTS AND NONRESIDE	NTS	N = 1	NON	RESIDENTS ONLY
OPEN TO:	UNIT/ AREA			В	AG LIMIT AN	ID SP	ECIAL INSTRUCTIONS		PERMI HUNT		SEASON
Cai	ribou] co	ntinued	!							
R	24C	Five	caribo	ou per da	y, however, cal	lves m	ay not be taken	Bulls	HT		July 1-Oct 14 Feb 1-June 30
<u>. </u>	24D	0	la cell 1		1			Cows			Sept 1-Mar 31
N					calves may not boons may apply,		•				Aug 1-Sept 30
Мо	ose	1.		emoved from the							
R			n the D				d in the field, see pg. 31. nd arrow only by permit				Sept 1-Sept 25
N	24A	High	way Co		One bull with	h 50-i	nch antlers or antlers with 4 or nesting side by bow and arrow only by		DM92 DM92		Sept 5-Sept 25
R				One bu	ıll						Sept 1-Sept 25
N	24A	rema	inder	One bu		antle	rs or antlers with 4 or more brov	v tines on at	HT		Sept 5-Sept 25
		.,, .	.,	┌ One	bull				HT		Sept 1-Oct 1
R	24B	withii Kanu Cont			One antlered bull by permit available online at <u>hunt.alaska.gov</u> or in person in Hughes, Allakaket, and Fairbanks beginning Dec 2				3	Dec 15-Apr 15	
N)	Use		One bu least on		antle	rs or antlers with 4 or more brov	v tines on at	НТ		Sept 5-Sept 25
				□ One	bull				HT		Sept 1-Sept 25
R	24B	rema	inder	C One			ermit available online at <u>hunt.al.</u> ket, and Fairbanks beginning De		RM83	3	Dec 15-Apr 15
N				least on	e side		rs or antlers with 4 or more brov	v tines on at	HT		Sept 5-Sept 25
				estai	bull by permi blished by the d nning Aug 30	t avaii leparti	lable at a check station ment, Huslia, and Hughes	Trophy value must be destroyed	RM83	2	Sept 1-Sept 25
R				OR One	bull by permi	t			DM82	8	Sept 5-Sept 14
		Within			wun oy permi				DM83	0	Sept 16-Sept 25
	24C Koyukuk Controlled Use Area		ntrolled Cone antiered bull by permit available online at hunt.alaska.gov or						RM83	3	Dec 15-Apr 15
N				ı	ne bull with 50-inch antlers or antlers with 4 or more brow tines on at					3 7	Sept 5-Sept 14
.4				least one side by permit DM82 DM82 Cone bull by permit available online at hunt.alaska.gov in person							Sept 16-Sept 25
					e bull by permi cense vendors i		RM83	8	Sept 5-Sept 25		

One antlered bull by permit available online at <u>hunt.alaska.gov</u> or in

person in Hughes, Allakaket, and Fairbanks beginning Dec 2 One bull with 50-inch antlers or antlers with 4 or more brow tines on at least one side by permit available online at <u>hunt.alaska.gov</u> or in person

at license vendors in Units 21B, 21D, 24, and ADF&G in Fairbanks

OR beginning Aug 5

beginning Aug 5

Dec 15-Apr 15

Sept 5-Sept 25

RM833

RM838

R

N

24C remainder

^{*}Hunt numbers starting with "D" = Drawing, "HT" = Harvest ticket, "R" = Registration, "T" = Tier II. See pages 14-15.

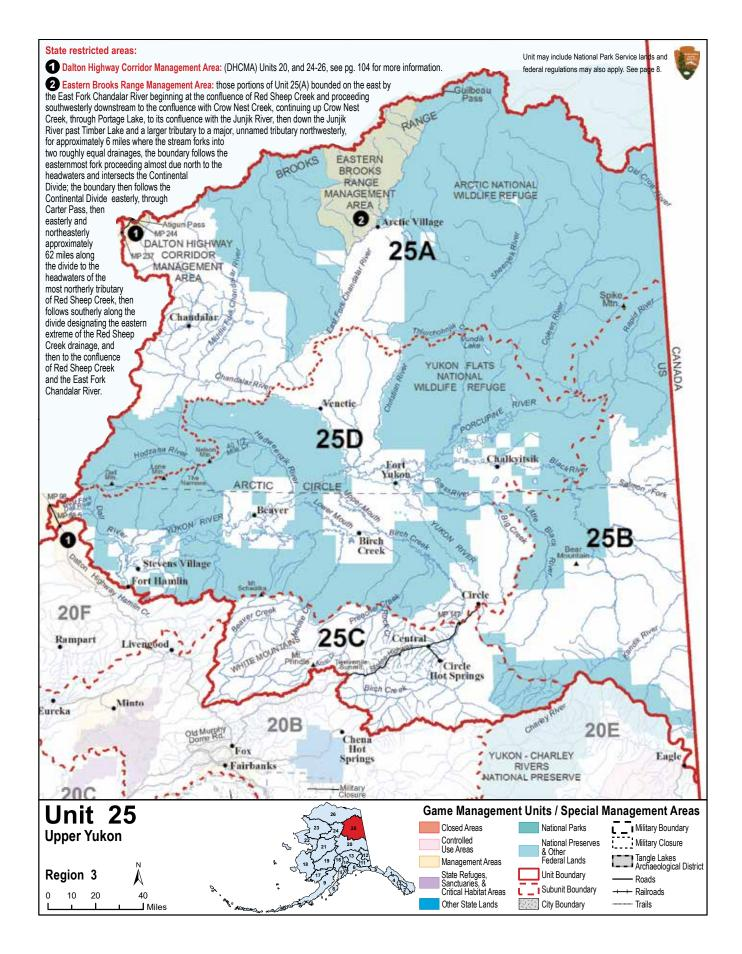
OPE	N TO:	R =	RESII	B = RESIDENTS AND NONRESIDENTS	N = NON	RESIDENTS ONLY
OPEN TO:	UNIT/ AREA			BAG LIMIT AND SPECIAL INSTRUCTIONS	PERMIT/ HUNT #*	SEASON
Mo	ose	continu	ied			
				One bull by permit available at a check station established by the department, Huslia, and Hughes beginning Aug 30 Trophy value must be destroyed	RM832	Sept 1-Sept 25
R		within	the	OR One bull by permit	DM828	Sept 5-Sept 14
	24D	Koyuk			DM830	Sept 16-Sept 25
	270	Contro		Cone bull	HT	Dec 1-Dec 10
N		USE AI	rea	One bull with 50-inch antlers or antlers with 4 or more brow tines on at	DM823 DM827	Sept 5-Sept 14
				least one side by permit	DM825 DM829	Sept 16-Sept 25
R	24D	east of	uk	One bull by permit available online at		

^{*}Hunt numbers starting with "D" = Drawing, "HT" = Harvest ticket, "R" = Registration, "T" = Tier II. See pages 14-15.

OPE	N TO:	R	= RES	IDENTS ONLY	В	= RESIDENTS AND NONRESIDENTS	N	= NONI	RESIDENTS ONLY		
OPEN TO:	OPEN TO: AREA BAG LIMIT AND SPECIAL INSTRUCTIONS								SEASON		
She	Sheep continued										
R											
N	24B								Aug 1-Aug 5		
R	W			One ram with full-curl horn or larger					Aug 10-Sept 20		
N				One ram with full-curl	horn	or larger every four regulatory years			Aug 10-3ept 20		
Wo						es must be sealed within 30 days of kill. 4 and additional restrictions apply, see pg. 104.					
В	B 24 Ten wolves								Aug 1-Apr 30		
Wo	Wolverine *Hides must be sealed within 30 days of kill. *Portions of Unit 24A are within the DHCMA and additional restrictions apply, see pg. 104.										
B 24 One wolverine								Sept 1-Mar 31			

*Hunt numbers starting with "D" = Drawing, "HT" = Harvest ticket, "R" = Registration, "T" = Tier II. See pages 14-15.





nit 25 Upper Yukon

Unit 25: The Yukon River drainage upstream from but not including the Hamlin Creek drainage, and excluding drainages into the south bank of the Yukon River upstream from the Charley River;

Unit 25A: that portion of Unit 25 in the Hodzana River drainage upstream from the Narrows, the Chandalar River drainage upstream from and including the East Fork drainage, the Christian River drainage upstream from Christian, the Sheenjek River drainage upstream from and including the Thluichohnjek Creek, the Coleen River drainage, and the Old Crow River drainage;

Unit 25B: that portion of Unit 25 in the Little Black River drainage upstream from but not including the Big Creek drainage, the Black River drainage upstream from and including the Salmon Fork drainage, the Porcupine River drainage upstream from the confluence of the Coleen and Porcupine rivers, and drainages into the north bank of the Yukon River upstream from Circle, including the Yukon River and islands in the Yukon River upstream from Circle; Unit 25C: that portion of Unit 25 in drainages into the south bank of the Yukon River upstream from Circle to the Subunit 20E boundary, the Birch Creek drainage upstream from the Steese Highway bridge (milepost 147) and south of the Steese Highway from the Birch Creek bridge (milepost 147) to where the Steese Highway intersects the Yukon River at Circle, the Preacher Creek drainage upstream from and including the Rock Creek drainage, and the Beaver Creek drainage upstream from and including the Moose Creek drainage;

Unit 25D: the remainder of Unit 25.

OPE	N TO:	R = RESI	DENTS ONLY	В	= RESIDENTS AND NONRESIDENTS	N	= NON	RESIDENTS ONLY			
OPEN TO:	UNIT/ AREA		BAG LIMIT	AND SP	PECIAL INSTRUCTIONS	I	ERMIT/ JNT #*	SEASON			
Bla	ck B				ion and salvage requirements. re within the DHCMA and additional restric	tions app	oly, see pg	g. 104.			
В	25A	Three bear	'S					no closed season			
В	25B 25C 25D	Five bears						no closed season			
•No resident locking-tag required. •Nonresident hunters must be accompanied by a guide, see pg. 10. •See pgs. 24-27 for additional bear hunting information. •Evidence of sex must remain naturally attached to the hide. •Portions of Units 25A and 25D are within the DHCMA and additional restrictions apply, se											
В	25A 25B	One bear e		July 25-June 30							
В	25C	One bear e	very regulatory year	•				Sept 1-June 15			
R		Two hears	every regulatory yea	ar.				July 1-Nov 30			
	25D	1 WO Dears	every regulatory yea					Mar 1-June 30			
N	230	One bear e	very regulatory year					Sept 1-Nov 30			
								Mar 1-June 15			
Caı	ribou	 In all hu In bag li Meat tak the field Proxy hi 	mit, "caribou" mean ken prior to Oct 1 mu or processed for hun unting restrictions ap	x, evidenc ns an anin ust remain nan consu oply, see p	the of sex must remain naturally attached to the mal of either sex; "bull" means male cariboth on the bones of the front quarters, hindqua tumption in Units 25A, 25B, and 25D.	u. rters, and					
R	25A		Ten caribou					July 1-Apr 30			
N	25B 25D	remainder	Two bulls				HT	Aug 1-Sept 30			
R N		One caribou per lifetime by permit. Youth hunt only (Fortymile/White Mtn. One bull by permit				Y	C831 For additional				
R N	25C					R	RC860	information, see pg. 107			

One caribou by permit. Applications available online only, Oct 1-31 at

may be

announced

RC867

AC999

R

Mtn. Herd)

One caribou by permit

hunt.alaska.gov; season may be announced.

^{*}Hunt numbers starting with "A"= Targeted, "C" = Community, "D or Y" = Drawing, "HT" = Harvest ticket, "R" = Registration, "T" = Tier II. See pages 14-15.

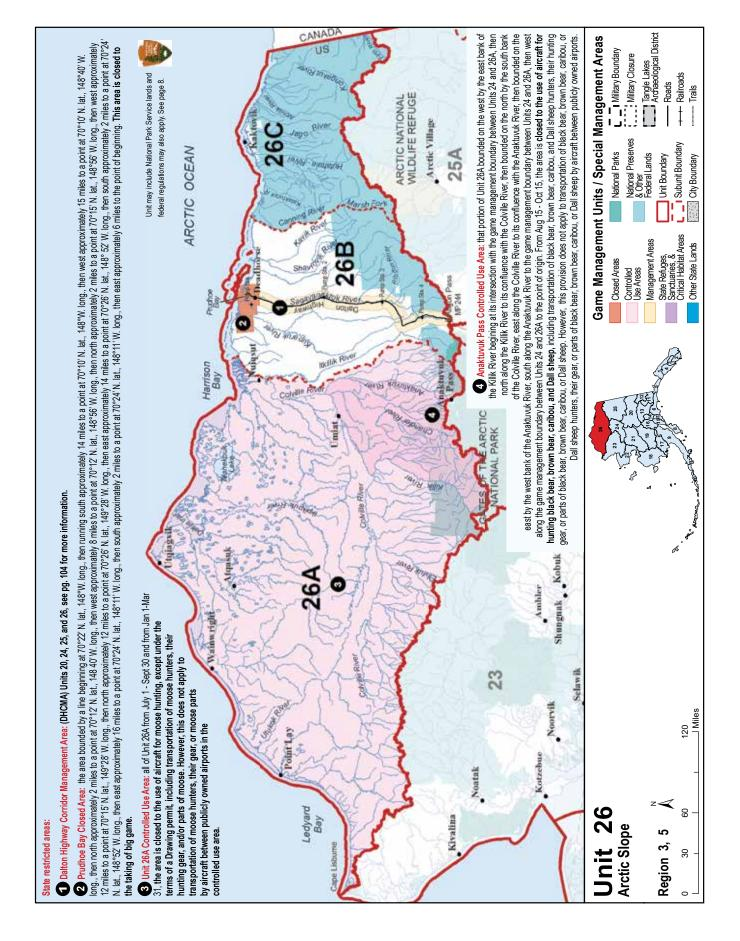
OPE	N TO:	R = RES	IDENTS C	NLY	В	= RESIDENTS AND NONRESIDEN	ITS	N = NONRESIDENTS OF		RESIDENTS ONLY	
OPEN TO:	UNIT/ AREA		В	AG LIMIT AN	ID SI	PECIAL INSTRUCTIONS			RMIT/ NT #*	SEASON	
Ca	ribou	continued	d								
R	25D	drained by	the west	fork of the Da	all	One caribou			HT	Aug 10-Mar 31	
N	230	River, west	t of 150°	W. long		One cambou				Aug 10-Sept 30	
Мо	ose	field or pro In all hunts Portions of	indquarters, and to the meat victions apply,	see pg	g. 104.	emoved from the tion course prior					
R		Dalton High	hway			and arrow only by permit				Sept 1-Sept 25	
N	25A	Corridor Manageme	ent Area	ore brow ermit	DN	И920	Sept 5-Sept 25				
R			One b								
N	25A	remainder	One b		h anti	ers or antlers with 4 or more brow	tines on at		HT	Sept 5-Sept 25	
R				e River draina		One bull					
N	25B	upstream f Coleen Riv		excluding the age		One bull with 50-inch antlers or 4 or more brow tines on at least or			HT	Sept 10-Sept 25	
R			One bu	ıll						Sept 5-Sept 25	
	25B	remainder						ı	HT	Dec 1-Dec 15	
N			least one		antle	ers or antlers with 4 or more brow t	ines on at			Sept 5-Sept 25	
R						<u>ınt.alaska.gov</u> or in person in Fairl ıd Central beginning July 1	banks, Delta			Sept 1-Sept 15	
N	25C	by permit av	ailable o	nline at <u>hunt.al</u>	aska.	with 4 or more brow tines on at lea gov or in person in Fairbanks, Deli		RN	Л781	Sept 5-Sept 15	
R	25D	west of a li Creek, then Birch Creed downstread islands) to along the v Forty and 0	ok, Minto, Tanana, Nenana, and Central beginning July I est of a line extending from the Unit 25D boundary on Preacher reek, then downstream along the west banks of Preacher Creek, irch Creek, and Lower Mouth Birch Creek to the Yukon River, then ownstream along the north bank of the Yukon River (including lands) to the confluence of the Hadweenzik River, then upstream ong the west bank of the Hadweenzik River to the confluence of orty and One-Half Mile Creek, then upstream along Forty and One-half Mile Creek to Nelson Mountain on the Unit 25D boundary								
R			One bu	ıll						Sept 10-Sept 20	
	25D	remainder HT Feb 18-Feb									
N			One bu		antle	ers or antlers with 4 or more brow t	r more brow tines on at			Sept 10-Sept 20	

^{*}Hunt numbers starting with "C" = Community, "D" = Drawing, "HT" = Harvest ticket, "R" = Registration, "T" = Tier II. See pages 14-15.

OPE	N TO:	R = RESID	ENTS ONLY	В	= RESIDENTS AND NONRESIDENTS	N = NON	RESIDENTS ONLY				
OPEN TO:	UNIT/ AREA		BAG LIMIT	AND SP	PECIAL INSTRUCTIONS	PERMIT/ HUNT #*	SEASON				
She	eep	See definitionNonresidentHorns must ofRam horns m	ccompany meat fro ust be sealed withi	and drawing companier on the field in 30 days	ngs on pg 33. d by a guide, see pg 10.	see pg 104.					
		east of the Middle			url horn or larger. Youth hunt only	HT	Aug 1-Aug 5				
R	25A	One ram with full-curl horn or larger Chandalar River, excluding the Eastern Brooks One ram with 3/4 curl horn or less by permit available online at hunt.alaska.gov or in person in Fairbanks and Kaktovik beginning Sept 5. The use of aircraft for access to hunt sheep and to transport harvested sheep is prohibited in this hunt except into and out of the Arctic Village and Kaktovik airports.		rl horn or less by permit available online at person in Fairbanks and Kaktovik beginning craft for access to hunt sheep and to transport phibited in this hunt except into and out of the	RS595	Aug 10-Sept 20 Oct 1-April 30					
N		Range Managemen			orn or larger every four regulatory years.	нт	Aug 1-Aug 5				
		Area			orn or larger every four regulatory years		Aug 10-Sept 20				
R		within the			orn or larger. Youth hunt only						
N	25A	Dalton Highway Corridor Management Area	A Highway Youth hunt only		HT	Aug 1-Aug 5					
R	3				orn or larger orn or larger every four regulatory years	_	Aug 10-Oct 5				
		Aica			url horn or larger. Youth hunt only	HT	Aug 1-Aug 5				
R	25A	Eastern Brooks Range Managemen Area	One ram with 3/4 curl horn or less every four regulatory years by permit available online at hunt.alaska.gov or in person in Fairbanks and Kaktovik beginning Sept 5. The use of aircraft for access to hunt alaska.gov and to transport hyposted sheep is prohibited in this hunt.				Oct 1-April 30				
R					n or larger. Youth hunt only						
N	25A				n or larger every four regulatory years. Youth	HT	Aug 1-Aug 5				
R			One ram with full One ram with full		n or larger n or larger every four regulatory years		Aug 10-Sept 20				
R			n full-curl horn or i								
N	25B		<u> </u>		ery four regulatory years. Youth hunt only	.,-	Aug 1-Aug 5				
R	25C 25D		h full-curl horn or i			HT	Aug 10 Cant 00				
N			Aug 10-Sept 20								
 Hides must be sealed within 30 days of kill. No nonresident locking-tag required. Portions of Units 25A and 25D are within the DHCMA and additional restrictions apply, see pg. 104. 											
В	25	Ten wolves					Aug 1-Apr 30				
Wo	lver		must be sealed wit ns of Units 25A an		ys of kill. e within the DHCMA and additional restrictions	apply, see pg.	104.				
В	25	One wolveri	One wolverine Sept 1-Mar 31								

^{*}Hunt numbers starting with "D" = Drawing, "HT" = Harvest ticket, "R" = Registration, "T" = Tier II. See pages 14-15.

Mule deer and white-tailed deer may be harvested. See page 28 for more information.



Unit 26 Arctic Slope

Unit 26: Arctic Ocean drainages between Cape Lisburne and the Alaska-Canada border, including the Firth River drainage within this state, and all seaward waters and lands within three miles of these coastlines;

Unit 26A: that portion of Unit 26 lying west of Itkillik River drainage, and west of the east bank of the Colville River between the mouth of the Itkillik River and the Arctic Ocean;

Unit 26B: that portion of Unit 26 east of Unit 26A, and west of a line following the west banks of the Staines River branch of the Canning River, the Canning River, and the Marsh Fork of the Canning River;

Unit 26C: the remainder of Unit 26.

OPE	N TO:	R	= RESID	ENTS ONLY	В	= RESIDENTS AND NO	NRESIDENTS	N				
OPEN TO:	UNIT/ AREA			BAG LIMI	T AND S	PECIAL INSTRUCTION	NS		RMIT/ NT #*	SEASON		
Bla	ck B	ear	• Ana	ktuvuk Pass Cont	rolled Use	tion and salvage requiren Area in Unit 26A, see ain the DHCMA and additio	rcraft restirctions on pg		104.			
В	26	Thre	e bears	5						no closed season		
	• Federal restrictions may apply, see pg. 8. • Nonresident hunters must be accompanied by a guide, see pg. 10. • No resident locking-tag required. • See pgs. 24-27 for additional bear hunting information. • Evidence of sex must remain naturally attached to the hide. • Anaktuvuk Pass Controlled Use Area in Unit 26A, see aircraft restirctions on pg. 136. • Portions of Unit 26B are within the DHCMA and additional restrictions apply, see pg. 104.											
R	R 26A Two bears every regulatory year											
N				ery regulatory ye						no closed season		
R	26B	One	bear ev	ery regulatory ye	ar			1		Aug 10-June 15		
N		One	bear ev	ery regulatory ye	ar by perm	it		DI	B987	7 tag 10 dano 10		
В	26C			ery regulatory ye						July 25-June 30		
						regulations apply to the				see pg. 25)		
R	26A					mit available in Utqiagvi	<u> </u>		B697	no closed season		
Car	ribou	• Ir • A • P	ı bag lin naktuvu ortions o	iit, "caribou" med k Pass Controlled	ans an anii Use Area ithin the D	ce of sex must remain nat mal of either sex; "bull", in Unit 26A, see aircraft HCMA and additional re e pg. 8.	means male caribou; " restrictions on pg. 136.	cow" i	neans a _.	female caribou.		
R	26A	upstr River Chuk	ream fro r, and d kchi Sea	r drainage om the Nuka rainages of the a south and including the	Fifteen caribou total, only one of which may be a cow by permit available online at hunt.alaska.gov or in person in Kotzebue, Utqiagvik, and at license vendors in Units 23 and 26A beginning June 3			R	C907	no closed season		
N				grua drainages	One bull				HT	July 15-Sept 30		
R			Colville I ream fro	River drainage	online at	ibou per day by permit a hunt.alaska.gov or in per	son in	- R	C907	July 1-Oct 14 Feb 1-June 30		
	26A	Anak		River to the	Units 23 d	Utqiagvik, and at license and 26A beginning June 3				July 15-Apr 30		
N					One bull				HT	July 15-Sept 30		
				Five bulls per d			Permits available online at <u>hunt.alaska.</u>			July 1-July 15 Mar 16-June 30		
R	26A	rema	ninder	Five caribou p cows; cows with		ee of which may be y not be taken.	gov or in person in Kotzebue, Utqiagvik, and at license	R	C907	July 16-Oct 15		
				Three cows pe	r day		- vendors in Units 23			Oct 16-Dec 31		
						per day three of which may be cows and 26A beginning				Jan 1-Mar 15		
N				One bull		"HT" = Harvest ticket "R"	June 3		HT	July 15-Sept 30		

^{*}Hunt numbers starting with "D" = Drawing, "HT" = Harvest ticket, "R" = Registration, "T" = Tier II. See pages 14-15.

OPE	N TO:	R	= RESIDENT	SONLY	B = RESI	DENTS AN	NRESIDENTS	N = NONI	RESIDENTS ONLY		
OPEN TO:	UNIT/ AREA			BAG LIMI	T AND SPECIAL	INSTRUC	стю	NS	PERMIT/ HUNT #*	SEASON	
Car	ribou	cor	ntinued								
R		east	bank of the	Kuparuk Riv	9°30' N. lat. and v er to a point at 7	0°10' N.		Five caribou Bulls		no closed season	
	26B				est approximatel W. long., then fo		^	per day Cows	HT	July 1-May 15	
N					ek to the Arctic O			One bull		Aug 1-Sept 15	
R	26B	rema			area is within the		Fiv	e caribou	HT	July 1-Apr 30	
N		TOTTIG	and	additional re	estrictions apply, so	ee pg. 104	Tw	o bulls		Aug 1-Sept 15	
R		Ten o	caribou tota	al				Any caribou		July 1-April 30	
	26C							Bulls	HT	June 23-June 30	
N			bulls				Aug 1-Sept 30				
Мо	• In bag limit, "moose" means an animal of either sex; "bull" means a male moose. • In all hunts limited to one sex, evidence of sex must remain naturally attached to the meat. • Portions of Unit 26B are within the DHCMA and additional restrictions apply, see pg. 104. • Federal restrictions may apply, see pg. 8. west of the eastern shore of Admiralty Bay where the One moose however, no										
R	26A	Alakt Alakt	ak River en ak River to	ers, followin 155° 00' W.	e moose however, no son may take a calf or accompanied by a calf	HT	July 1-Sept 14				
N			nern border,				no open season				
R	26A		Colville River		bove and er drainage, and	One bull			HT	Aug 1-Sept 30	
N	26A		inder							no open season	
		that "	antian	One bu	ll by permit				DM996	Sept 1-Sept 14	
R	26B		portion Iding Cannir	10	One bull, a 14-day season between Feb. 15-Apr. 15 may be announced.					may be	
N	•	River	r drainage	announc	ea.			announced			
	26B	rema	inder							no open season	
В	26C									no open season	
Mu	skox	• Si • Ai • Ni • In	ubsistence mu ircraft may N o resident loc a all hunts lim	skox hunts a OT be used t king-tag requited to one se	uired in subsistenc	: hunters, n e muskox h must remai	iusko unts. in nai	x, or muskox hunting geo		ace hunts.	
R	26A	Alakt	ak River en	ers, followin	Admiralty Bay whog the east bank o	of the Alak		One muskox by permit	TX109	Aug 1-Mar 15	
N					outh to the 26A so		oraer		T)//100	no open season	
R	26A 26B		inder, and of Dalton H		e muskox by peri	nit			TX108	Aug 1-Mar 31	
N	200									no open season	
R	26B	withir	of Dalton Hi n Dalton Hig dor Manage	One bull by peri	nit			DX112	Sept 1-Oct 10 Mar 10-Mar 30		
N				Then Area						no open season	
R	26B Dalton Highway One mu				by permit	.1.11 . 77	DX112	Sept 1-Oct 10 Mar 10-Mar 30			
			aor agement		e muskox by permit available in Kaktovik and Nuiqsut inning Oct 1.					Dec 15-Mar 31	
N		AICA								no open season	
В	26C									no open season	

^{*}Hunt numbers starting with "D" = Drawing, "HT" = Harvest ticket, "R" = Registration, "T" = Tier II. See pages 14-15.

OPE	N TO:	R = RESII	DENTS ON	LY	B = RESIDE	ENTS AND NONRESIDENTS	N = NON	RESIDENTS ONLY
OPEN TO:	UNIT/ AREA		ВА	G LIMIT AND	SPECIAL IN	ISTRUCTIONS	PERMIT/ HUNT #*	SEASON
She	еер	 Horns must See definition Ram horns to Nonresident Anaktuvuk I 	accompan on of full-c must be se t hunters n Pass Contr	ust be accompa colled Use Area	e field. awings on pg . lays of kill exc anied by a guid in Unit 26A, s	ept for the Registration hunt RS595.	4.	
В	26A							no open season
R	26A	east of and including the Etivluk River drainage, excluding Gates of the Arctic National Park		One ram with full-curl horn or larger. Youth hunt only				Aug 1-Aug 5
				One ram with full-curl horn or larger			НТ	Aug 10-Sept 20
				One ram with full-curl horn or larger every four regulatory years. Youth hunt only		Aug 1-Aug 5		
				One ram with years	ı full-curl horn	n or larger every four regulatory		Aug 10-Sept 20
R	26A			A A		Three sheep	HT	Aug 1-April 30
N	26B	within the G	ates of th	e Arctic Natior	nal Park 🚺			no open season
R		within the		e ram with full	-curl horn or l	n or larger. Youth hunt only		
N	26B	Dalton High Corridor	You	e ram with full ith hunt only	-curl horn or i	larger every four regulatory years.	НТ	Aug 1-Aug 5
R	•	Managemer	nt On	e ram with full	-curl horn or l	larger		Aug 10-Oct 5
N		Area	On	e ram with full	-curl horn or l	larger every four regulatory years		Aug 10-00: 5
R			One ran	am with full-curl horn or larger. Youth hunt only				
N	26A 26B	remainder remainder	hunt onl					Aug 1-Aug 5
R				ram with full-curl horn or larger				Aug 10-Sept 20
N				n with full-curl horn or larger every four regulatory years				
	26C	One ram with full-curl horn or larger. Youth hunt only					HT	Aug 1-Aug 5
		One ram with full-curl horn or larger						Aug 10-Sept 20
R		One ram with 3/4 curl horn or less by permit available online at <u>hunt.alaska.gov</u> or in person in Fairbanks, and Kaktovik beginning Sept 5. The use of aircraft for access to hunt sheep and to transport harvested sheep is prohibited in this hunt except into and out of the Arctic Village and Kaktovik airports.						Oct 1-April 30
		One ram with full-curl horn or larger every four regulatory years. Youth hunt only						Aug 1-Aug 5
N		One ram wi	th full-cur	l horn or larger	every four reg	gulatory years	HT	Aug 10-Sept 20
Wo	$lf \cdot H$	lides must be s	sealed with	ay apply, see pg ain 30 days of ki within the DHC	ill.	ional restrictions apply, see pg. 104.		
В	26A	Ten wolves						Aug 10-Apr 30
В	26B 26C	Ten wolves						Aug 1-Apr 30
Wo	lveri	ine •Hide	s must be	trictions may ap sealed within 30 it 26B are withi	days of kill.	and additional restrictions apply, see	e pg. 104.	
В	26A	One wolverine Sept 1-Mar 3						
В	26B 26C	One wolver	rine					Aug 20-Mar 31

^{*}Hunt numbers starting with "D" = Drawing, "HT" = Harvest ticket, "R" = Registration, "T" = Tier II. See pages 14-15.

Fur Animals, Small Game, Unclassified Game, and Deleterious Exotic Wildlife

- If you want to take fisher, marmot, marten, mink, muskrat, river otter, or weasel, you must follow trapping regulations.
- You may take beaver, coyote, fox, lynx, squirrel, wolf, or wolverine under either hunting regulations or trapping regulations, but you must follow the seasons, bag limits, and methods and means permitted by those regulations.
- In Unit 18, lead shot size T (.20" diameter) or smaller is prohibited. Taking game under provisions of either a hunting or trapping license using a shotgun or using loose shot in a muzzleloading firearm is ONLY ALLOWED using nontoxic shot size T (.20" diameter) or smaller, and hunters may not be in immediate possession of lead shot.
- See page 22 for salvage requirements.
- Portions of Units 20, and 24-26 are within the Dalton Highway Corridor Management Area (DHCMA) and additional restrictions apply. See page 104.

Fur Animals

- Fur animals MAY NOT be taken under the hunting regulations by the following methods:
 - with a dog (except coyote in Unit 20D after registering with ADF&G), trap, snare, net, or fish trap;
 - by disturbing or destroying dens;
 - the same day you have been airborne, unless you are at least 300 feet from the airplane;
 - with a nonresident small game license.

- with a nonresident small game license.	
Species, unit, and bag limit	open season
Beaver • Either the meat or hide of beaver must be salvaged.	
Units 1-8, 10-15, 17, 19-20, 21B, 21C, 21D, and 24-26: Unit 16: No limit. Units 9, 18, 22, and 23: No limit Units 21A and 21E: No limit.	Aug 10-May 31 no closed season
 In Unit 20D, dogs may be used to hunt coyote after registering with the ADF&G office in 1 Special area restrictions in Unit 14C. Summary available online at <u>hunt.alaska.gov</u> under for small game. 	Delta Junction. hunting regulations
Units 1-5, 18, and 22: Two coyotes Units 6-7, 9-17, 19-21, and 23-26: No limit	
Arctic Fox • Including blue and white phases.	
Unit 8: Two foxes	
Residents: No limit Nonresidents: Two foxes Unit 10, remainder: No limit Units 24 and 25: Two foxes	Sept 1-Apr 30 no closed season
 Including black, cross, and silver color phases. Special area restrictions in Unit 14C. Summary available online at hunt.alaska.gov under for small game. 	·
Units 1-7, and 15: Units 8-10, 14, and 16-17: Two foxes. Units 11-13 and 18-26: Ten foxes, however no more than 2 foxes may be taken before Oct I	Sept 1-Feb 15
 Lynx hides must be sealed within 30 days of kill. Special area restrictions in Unit 14C. Summary available online at <u>hunt.alaska.gov</u> under hur for small game. 	nting regulations
Units 1-5, 10: Units 7 and 15: Two lynx Units 6, 9, 11, 13, 14, 16, and 17: Two lynx Units 20A, 20B, 20C, 20D, 20F, and 25C: Two lynx Units 12, 20E: Two lynx Unit 18: Two lynx Units 19, 21, 24, and remainder of 25: Two lynx Units 22, 23, and 26: Two lynx	Jan 1-Feb 15 Nov 10-Feb 28 Dec 1-Jan 31 Nov 1-Mar 15 Nov 10-Mar 31 Nov 1-Feb 28
 Including flying, ground, and red squirrels. Either the meat or hide of a ground squirrel must be salvaged. Special area restrictions in Unit 14C. Summary available online at hunt.alaska.gov under for small game. 	r hunting regulations
11 to 4 62 M II to	1 1

Units 1-26: No limit

Species, unit and bag limit open season • Including ruffed, sharp-tailed, spruce, and sooty (formerly blue) grouse. · Special area restrictions in Unit 14C. Visit our website at hunt alaska gov or contact the Anchorage ADF&G Grouse office for permit requirements and more information. • Lead shot is prohibited in shotguns for all bird hunting in Unit 26. Units 7 and 15: Ten per day, twenty in possession; of which not more than one per day and two in **Units 13, 14A, 14B, and 16: Fifteen per day**, thirty in possession of which not more than two per day Unit 14C: Five per day, ten in possession, of which not more than two per day and four in possession may be Unit 20D, that portion lying west of the east bank of the Johnson River and south of the north bank of the Tanana River: Five per day, fifteen in possession, provided that not more than ten in possession may be either ruffed or By falconry only, Ten per day, ten in possession, provided that not more than two per day and • Including rock, white-tailed, and willow ptarmigan. • Special area restrictions in Unit 14C. Visit our website at hunt.alaska.gov or contact the Anchorage **Ptarmigan** ADF&G office for permit requirements and more information. • Lead shot is prohibited in shotguns for all bird hunting in Unit 26. Unit 15C, that portion north of Kachemak Bay and north of the Fox River: Five per day, ten in possession......Aug 10-Jan 31 Units 6D, 7, 11, 13A, 13C, 13D, 14A, 14B, 15A, 15B, 15C remainder, and 16: Units 8, 10, 17, 19, 21-22, 24, 25A, 25B, 25D, and Unit 26B within the DHCMA and Prudhoe Units 23 and 26, excluding Unit 26B within the DHCMA and Prudhoe Bay Closed Area: • Includes Alaska and snowshoe hare; does NOT include Belgian hare. • Special area restrictions in Unit 14C. Visit our website at hunt.alaska.gov or contact the Anchorage ADF&G office for permit requirements and more information. Hare • Hunters must salvage the hide or meat of Alaska hares taken in Units 18, 22, and 23. Hunters are also encouraged to report harvest of Alaska hares to ADF&G in King Salmon at (907) 246-3340. • Hunters must salvage the hide or meat of snowshoe hare. Units 1-5, and 14C: Five per day......Sept 1-Apr 30 Unit 9 and 17: Alaska hare: _______no open season Units 18, 22, 23:

WING COLLECTIONS: Grouse and Ptarmigan Hunters

ADF&G is asking for your help in the collection of wings, tails, and heads from hunter harvested grouse and ptarmigan. These samples allow biologists to better understand sex and age structure of the harvest which is important for managing these valuable resources. If you are interested in helping, see pg. 113 for more information.

Mule Deer and White-tailed Deer

Species, unit and bag limit open season Mule Deer and White-tailed Deer

Units 1, 5, 11-13, 20, 25: No limit no closed season

Unclassified Game

Species, unit and bag limit open season

Shrew, Mosquito, Mouse, and Porcupine * Special area restrictions in Unit 14C. Summary available online at hunt.alaska.gov under hunting regulations for small game.

Cormorant (Double-crested and Pelagic Cormorants only)

Units 6, 8-10, 17-18, 22, and 23:

Residents: No limit; however, a bird may be taken only if used for food or clothing, and no bird or

Units 1-9 and 15: Five per day; however, a bird may be taken only if used for food Mar 1-Apr 15 Units 10-14 and 16-26: _______no open season

• The hide or meat must be salvaged.

Units 12 and 20E: No limit no closed season Units 1-11, 13-19, 20A, 20B, 20C, 20D, 20F, and 21-26:......no open season

Snowy Owl • Lead shot is prohibited in shotguns for all bird hunting in Units 18 and 26.

Units 17, 18, 22, 23, and 26:

Residents: No limit, however, a bird may be taken only if used for food or clothing, and no bird or Nonresidents: no open season

Feral non-native game birds (Chukar, Partridge, Pheasant, Quail, and Wild Turkey)

Special area restrictions in Unit 14C. Summary available online at hunt, alaska, gov under hunting regulations for small game.

Units 1-26: No limit no closed season

Deleterious exotic wildlife

Unit and bag limit open season

English Sparrow, Eurasian Collared Dove, Raccoon, Starling, Feral Ferret, Feral Swine, unconfined or unrestrained: Belgian Hare, Muridae Rodent (gerbil, rat, true mice and their relatives), reindeer on Umnak Island in Unit 10, Rockdove (pigeon)

• Special area restrictions in Unit 14C. Summary available online at hunt.alaska.gov under hunting regulations for small game.

Units 1-26: No limit no closed season

Waterfowl and trapping regulations are published in separate documents. They are printed annually and are available in mid-August at license vendors and ADF&G offices.



Transfer of Possession Form

Hunter's Copy

5 AAC 92.135(a) for both permanent (given as a gift) or temporary transfer for the purpose of transport Hunter's Information:

Name:	Hunting License number:							
Address:	City: State: Zip:							
Species taken:	Specific Parts Transferred:							
Bear	Antlers/Horns	Hir	ndquarters					
Caribou	Backstrap	Ne	ck					
Moose	Brisket	Rib	os					
Sheep	Front Quarters	Oth	ner:					
Other								
Date of kill: Kill locatio	n:							
Recipient to retain permanent possession of m	eat and/or other game pa	arts						
Recipient to transport and then return possessi	ion to hunter							
Hunter's Signature:		Date: _						
Recipient's Information:								
Name:								
Address:	City:	State:	Zip:					
Recipient's Signature:		Date: _						
Transfer of Possession Form Solution Recipient's Copy 5 AAC 92.135(a) for both permanent (given as a gift) or temporary transfer for the purpose of transport Hunter's Information								
	or temporary transfer for	r the purpose	e of transport					
Hunter's Information	or temporary transfer for Hunting License numb		e of transport					
Hunter's Information	Hunting License numb	oer:	e of transport Zip:					
Hunter's Information Name:	Hunting License numb	oer: State: _						
Hunter's Information Name: Address:	_ Hunting License numb _ City:	oer: State: _						
Hunter's Information Name: Address: Species taken:	Hunting License numb City: Specific Parts Transfer	oer: State: _	Zip:					
Hunter's Information Name: Address: Species taken: Bear	Hunting License numb City: Specific Parts Transfer Antlers/Horns	oer: State: _	Zip:					
Hunter's Information Name: Address: Species taken: Bear Caribou	Hunting License numb City: Specific Parts Transfer Antlers/Horns Backstrap Brisket	oer: State: _	Zip: Hindquarters Neck					
Hunter's Information Name: Address: Species taken: Bear Caribou Moose	Hunting License numb City: Specific Parts Transfer Antlers/Horns Backstrap	oer: State: _	Zip: Hindquarters Neck Ribs					
Hunter's Information Name: Address: Species taken: Bear Caribou Moose Sheep	Hunting License numb City: Specific Parts Transfer Antlers/Horns Backstrap Brisket Front Quarters	oer: State: _	Zip: Hindquarters Neck Ribs					
Hunter's Information Name: Address: Species taken: Bear Caribou Moose Sheep Other	Hunting License numb City: Specific Parts Transfer Antlers/Horns Backstrap Brisket Front Quarters	State:	Zip: Hindquarters Neck Ribs					
Hunter's Information Name: Address: Species taken: Bear Caribou Moose Sheep Other Date of kill: Kill location	Hunting License numb City: Specific Parts Transfer Antlers/Horns Backstrap Brisket Front Quarters n: eat and/or other game pages	State:	Zip: Hindquarters Neck Ribs					
Hunter's Information Name: Address: Species taken: Bear Caribou Moose Sheep Other Date of kill: Recipient to retain permanent possession of m	Hunting License numb City: Specific Parts Transfer Antlers/Horns Backstrap Brisket Front Quarters n: eat and/or other game pages	State:	Zip: Hindquarters Neck Ribs					
Hunter's Information Name: Address: Species taken: Bear Caribou Moose Sheep Other Date of kill: Recipient to retain permanent possession of m Recipient to transport and then return possession	Hunting License numb City: Specific Parts Transfer Antlers/Horns Backstrap Brisket Front Quarters n: eat and/or other game pages	State:	Zip: Hindquarters Neck Ribs					
Hunter's Information Name: Address: Species taken: Bear Caribou Moose Sheep Other Date of kill: Recipient to retain permanent possession of m Recipient to transport and then return possession. Hunter's Signature:	Hunting License numb City: Specific Parts Transfer Antlers/Horns Backstrap Brisket Front Quarters n: eat and/or other game particular to hunter	State:	Zip: Hindquarters Neck Ribs					
Hunter's Information Name: Address: Species taken: Bear Caribou Moose Sheep Other Date of kill: Recipient to retain permanent possession of m Recipient to transport and then return possession. Hunter's Signature: Recipient's Information:	Hunting License numb City: Specific Parts Transfer Antlers/Horns Backstrap Brisket Front Quarters n: eat and/or other game particular to hunter	State:	Zip: Hindquarters Neck Ribs					

Choose Conservation - Choose Education SUPPORT ETHICAL HARVEST



Donate Today utdoor Heritage Foundation of Alaska

info@ohfak.org

www.ohfak.org

Alaska Fish and Wildlife Safeguard

Safeguard pays cash rewards for information about fish or wildlife violations.

Call 800-478-3377

If you see or hear of a fish or wildlife violation, call the tollfree number above to report it. You can also contribute to the reward fund which makes the program possible.

Contributions may be tax deductible. Checks should be made payable to Alaska Fish and Wildlife Safeguard and mailed to: PO Box 4752, Palmer, AK 99645

