PROPOSALS 38, 39, 40 & 41 5 AAC 99.015 Joint Board Nonsubsistence Areas

Prepared for Alaska Joint Board of Fisheries & Game October 2013 RC 5

Proposals 38, 39, 40, and 41

These proposals would make the following regulatory changes:

- Proposal 38: repeal current five nonsubsistence areas.
- Proposal 39: reduce size of Fairbanks Nonsubsistence Area based on Fortymile caribou herd range.
- Proposal 40: create a Kodiak nonsubsistence area.
- Proposal 41: create a Bethel nonsubsistence area.

Department Recommendations: Neutral.

State Statute

AS 16.05.258(c):

- "The boards [of Fisheries and Game], acting jointly, shall identify by regulation the boundaries of nonsubsistence areas."
- "A nonsubsistence area is an area or community where dependence upon subsistence is not a principal characteristic of the economy, culture, and way of life of the area or community."
- In determining whether dependence upon subsistence is a principal characteristic of the economy, culture, and way of life of an area or community under this subsection, the boards shall jointly consider the relative importance of subsistence in the context of the totality of the following [12] socio-economic characteristics of the area or community."

12 Socio-Economic Characteristics

- ' 1. The social and economic structure;
 - 2. The stability of the economy;
 - The extent and the kinds of employment for wages, including full-time, part-time, temporary, and seasonal employment;
 - 4. The amount and distribution of cash income among those domiciled in the area or community;



12 Socio-Economic Characteristics, Continued

- " 5. The cost and availability of goods and services to those domiciled in the area or community;
 - 6. The variety of fish and game species used by those domiciled in the area or community;
 - 7. The seasonal cycle of economic activity;
 - The percentage of those domiciled in the area or community participating in hunting and fishing activities or using wild fish and game;

12 Socio-Economic Characteristics, Continued

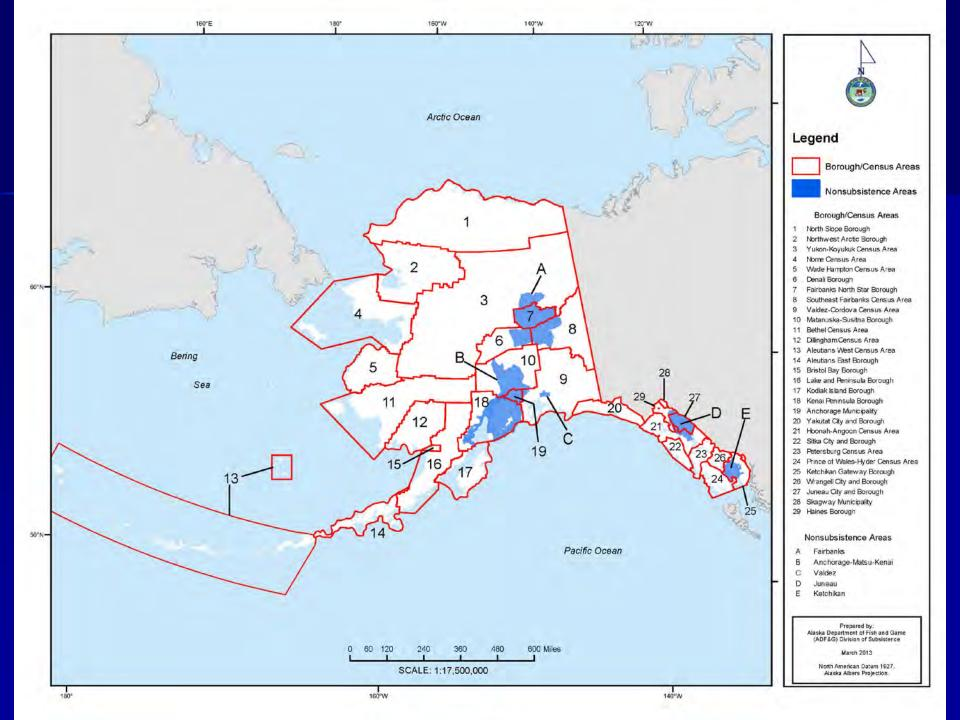
- " 9. The harvest levels of fish and game by those domiciled in the area or community;
 - The cultural, social, and economic values associated with the taking and use of fish and game;
 - 11. The geographic locations where those domiciled in the area or community hunt and fish;
 - 12. The extent of sharing and exchange of fish and game by those domiciled in the area or community."

Existing Nonsubsistence Areas

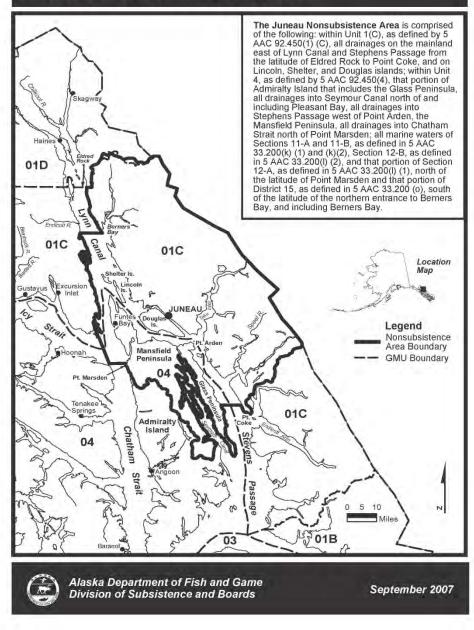
In 1992 and 1993, the Joint Board established five nonsubsistence areas (5 AAC 99.015).

The 1992 and 1993 Joint Boards wrote findings for each nonsubsistence area.

- (Appendices C–G in RC 3).
- 1. Juneau Nonsubsistence Area (#92-22-JB).
- 2. Ketchikan Nonsubsistence Area (#92-23-JB).
- 3. Fairbanks Nonsubsistence Area (#92-24-JB).
- 4. Anchorage-Matsu-Kenai Nonsubsistence Area (#92-25-JB).
- 5. Valdez Nonsubsistence Area (#93-27-JB).

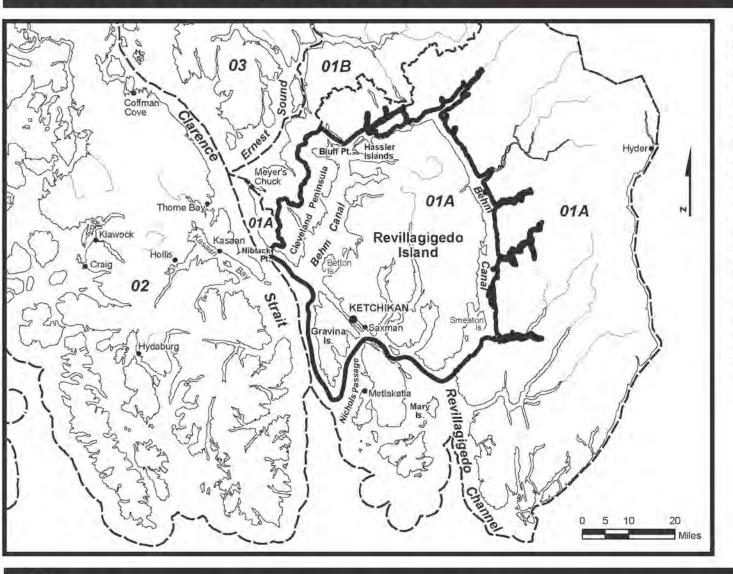


Juneau Nonsubsistence Area

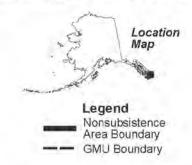


9

Ketchikan Nonsubsistence Area



The Ketchikan Nonsubsistence Area is comprised of the following: within Unit 1(A), as defined in 5 AAC 92.450(1) (A), all drainages of the Cleveland Peninsula between Niblack Point and Bluff Point, Revillagigedo, Gravina, Pennock, Smeaton, Bold, Betton, and Hassler Islands; all marine waters of Sections 1-C, as defined by 5 AAC 33.200(a) (3), 1-D, as defined by 5 AAC 33.200(a) (4), 1-E, as defined by 5 AAC 33.200(a) (5), that portion of Section 1-F, as defined by 5 AAC 33.200(a) (6), north of the latitude of the southernmost tip of Mary Island and within one mile of the mainland and the Gravina and Revillagigedo Island shorelines; and that portion of District 2, as defined by 5 AAC 33.200(b), within one mile of the Cleveland Peninsula shoreline and east of the longitude of Niblack Point.

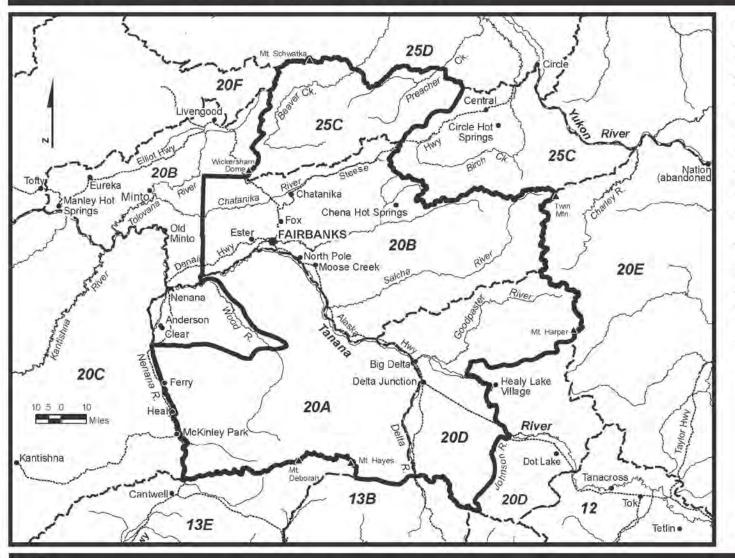




Alaska Department of Fish and Game - Division of Subsistence and Boards

September 2007

Fairbanks Nonsubsistence Area

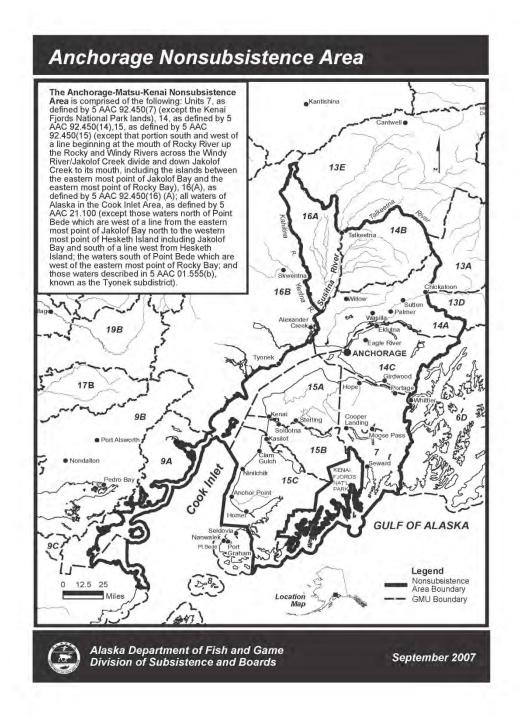


The Fairbanks Nonsubsistence Area is comprised of the following: within Unit 20(A), as defined by 5 AAC 92.450(20) (A), east of the Wood River drainage and south of the Rex Trail but including the upper Wood River drainage south of its confluence with Chicken Creek: within Unit 20(B), as defined by 5 AAC 92.450(20) (B), the North Star Borough and that portion of the Washington Creek drainage east of the Elliot Highway; within Unit 20(D) as defined by 5 AAC 92.450(20) (D), west of the Tanana River between its confluence with the Johnson and Delta Rivers, west of the east bank of the Johnson River, and north and west of the Volkmar drainage, including the Goodpaster River drainage; and within Unit 25(C), as defined by 5 AAC 92.450(25) (C), the Preacher and Beaver Creek drainages.



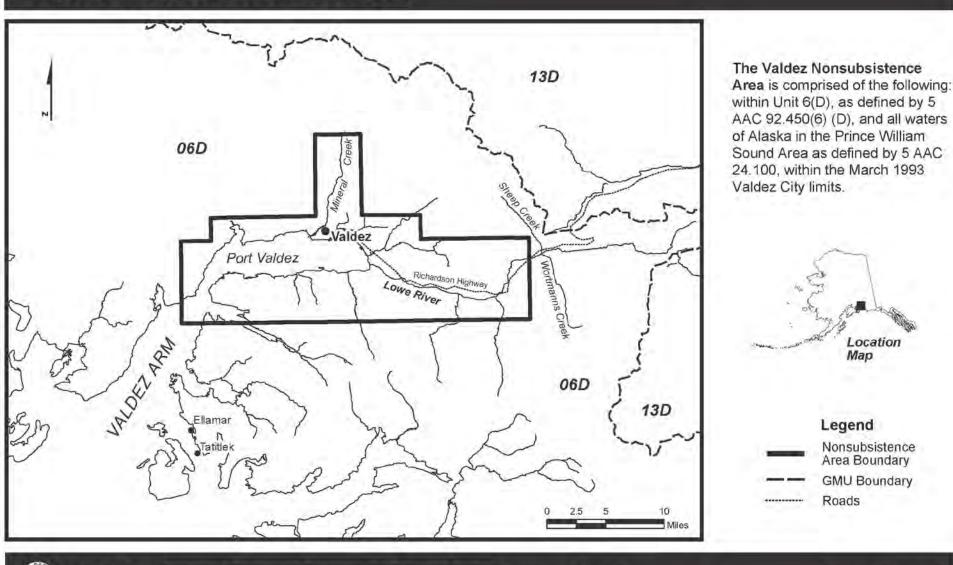
Alaska Department of Fish and Game - Division of Subsistence and Boards

September 2007



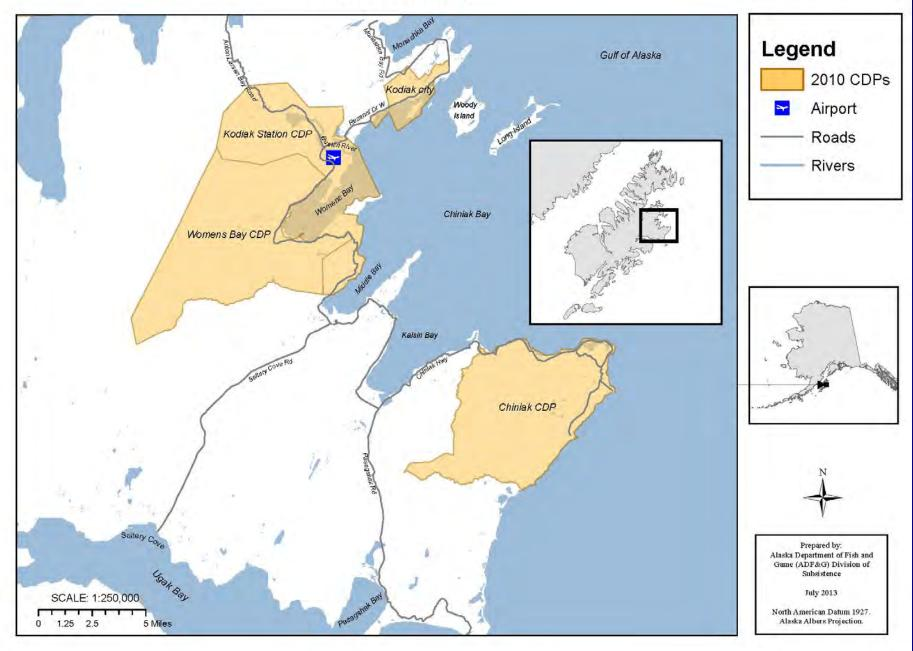
Valdez Nonsubsistence Area

1

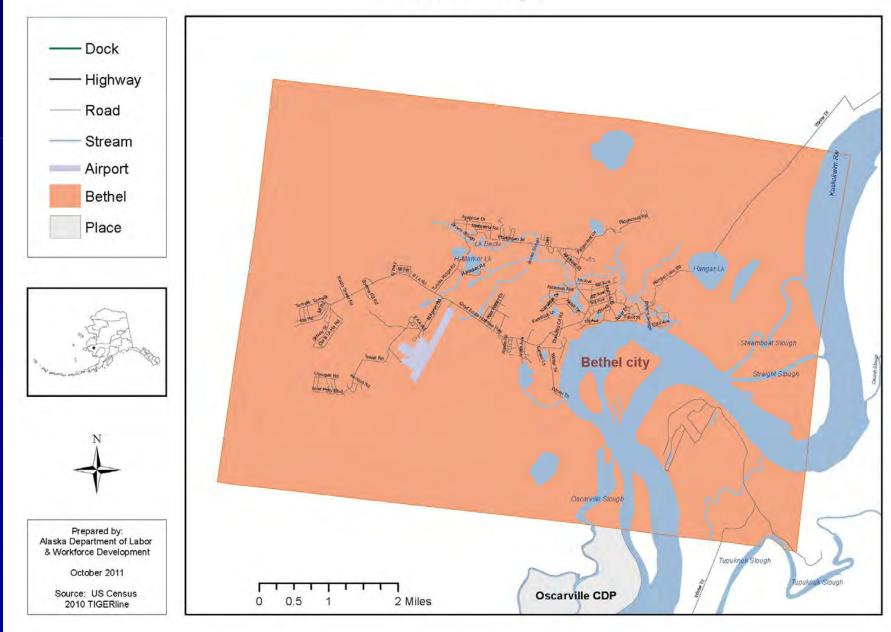


September 2007

Kodiak vicinity



Bethel City



Effect of Proposals

Under AS 16.05.258(c), "The boards may not permit subsistence hunting or fishing in a nonsubsistence area."

- Proposals 38 and 39—eliminate or reduce size of current nonsubsistence areas:
 - Individual boards could then consider proposals for subsistence hunting and fishing in these areas, including making customary and traditional use (C&T) determinations and findings of amounts reasonably necessary for subsistence (ANS).
- Proposals 40 and 41—create new nonsubsistence areas:
 - Subsistence hunting and fishing would not be permitted in identified nonsubsistence areas.

Considerations

Details in department written report "Report on Proposed Changes to Nonsubsistence Areas" (RC 3).

- Modeled after 1992 department report.
- Summarizes updated information for each of the 12 socio-economic characteristics for areas addressed in proposals.
- Includes 1992 and 1993 nonsubsistence area findings.

Considerations, Continued

Creation of nonsubsistence areas does not affect individual eligibility to participate in subsistence hunting and fishing.

Residents of nonsubsistence areas may participate in any subsistence fishery or hunt authorized by the Board of Game or Board of Fisheries.

Considerations, Continued:

"5 AAC 99.016. Activities permitted in a nonsubsistence area.

(a) A nonsubsistence area is an area or community where dependence upon subsistence is not a principal characteristic of the economy, culture, and way of life of the area [or] community. In a nonsubsistence area, the following activities will be permitted if so provided by the appropriate board by regulation:

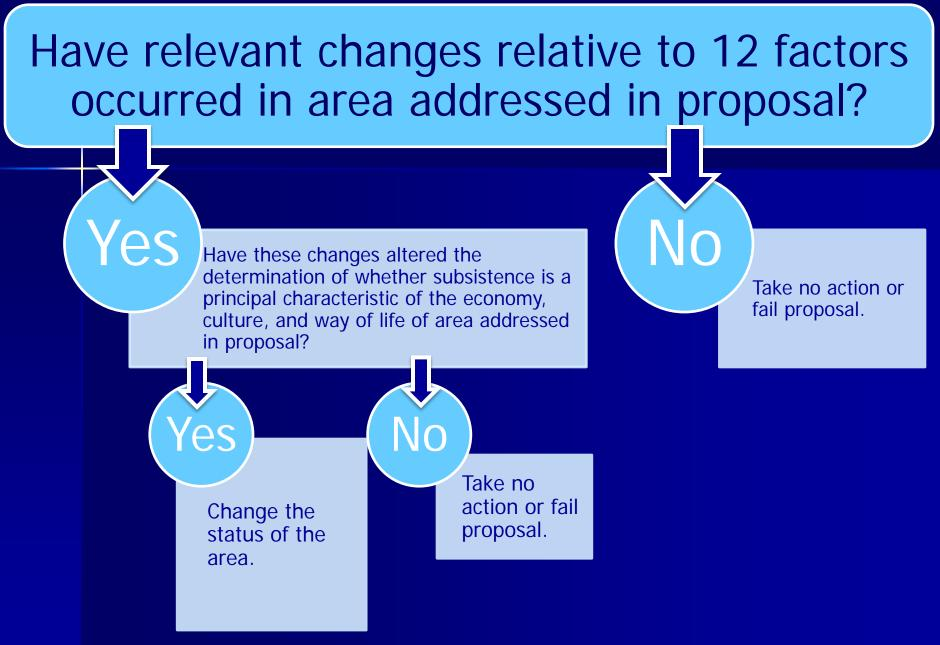
(1) general hunting, including drawing and registration permit hunts;

(2) personal use, sport, guided sport, commercial fishing, and other fishing authorized by permit.

(b) Subsistence hunting and fishing regulations will not be adopted for these areas and the subsistence priority does not apply."

Joint Board Steps

- Joint Board reviews department report (RC 3) and other information (such as public comments) to determine if relevant changes relative to 12 factors have occurred in areas addressed in proposals.
 - If yes, the Joint Board should evaluate the new information to determine if the determination of whether subsistence is a principal characteristic of the economy, culture, and way of life of area under review should be changed.
 - If no relevant changes have occurred, the Joint Board may take no action or vote to not adopt a proposal.



Background

Population trends (factors 1 and 2). Cash income, poverty level (Factor 4). Costs of living/food (Factor 5). Harvest levels (Factor 9). Nutritional contribution (Factor 9). Location of hunting (Factor 11).

Sources of Information

- US Bureau of the Census: decennial census and American Community Survey.
- Geographic Differential Study; market basket surveys.
- Alaska Department of Labor.
- Alaska Department of Fish and Game:
 - Divisions of Commercial Fisheries, Sport Fish, Subsistence, and Wildlife Conservation.

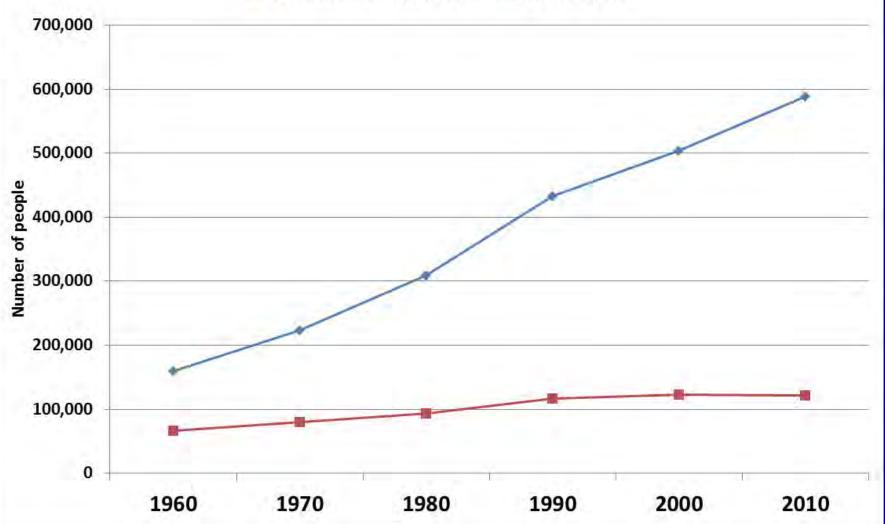
Associations Between Factors

Relatively high harvest levels.

- Diverse harvests.
- Low cash incomes.
- High costs of living.
- Seasonal employment.
- Higher unemployment.

Figure 2.2-1. Population of Nonsubsistence Areas and Other Alaska Areas, 1960 - 2010

----Nonsubsistence Areas ----Other Areas



25

Figure 2.2-3. Change in Population, 2010 Compared to 1990

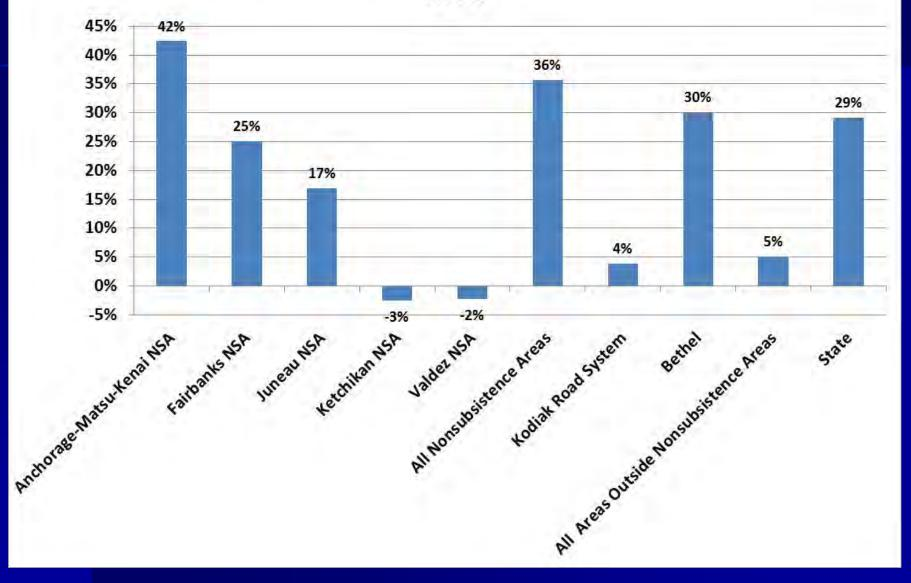


Figure 2.3-1. Per capita income by census area, 2007-2011 annual average

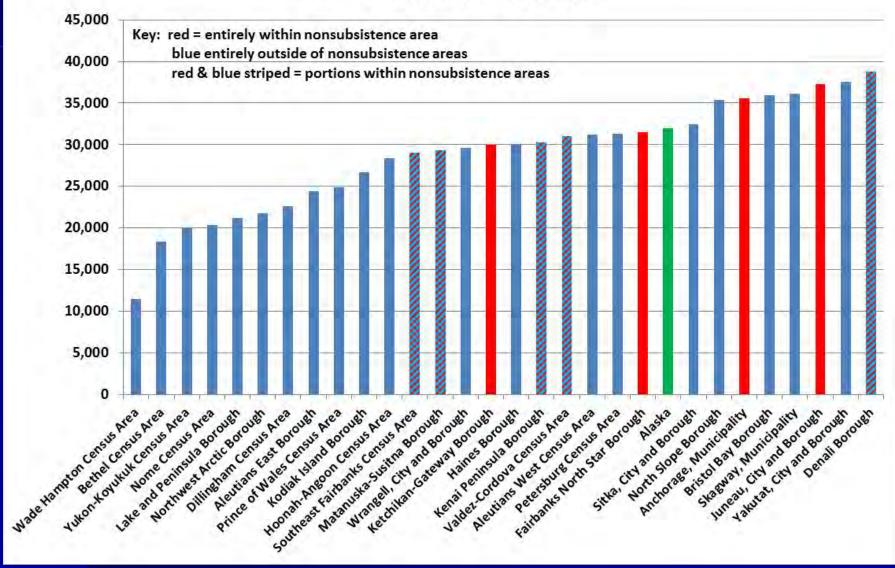


Figure 2.3-3. Percentage of population living below poverty threshold, 1989 and annual average 2007-2011

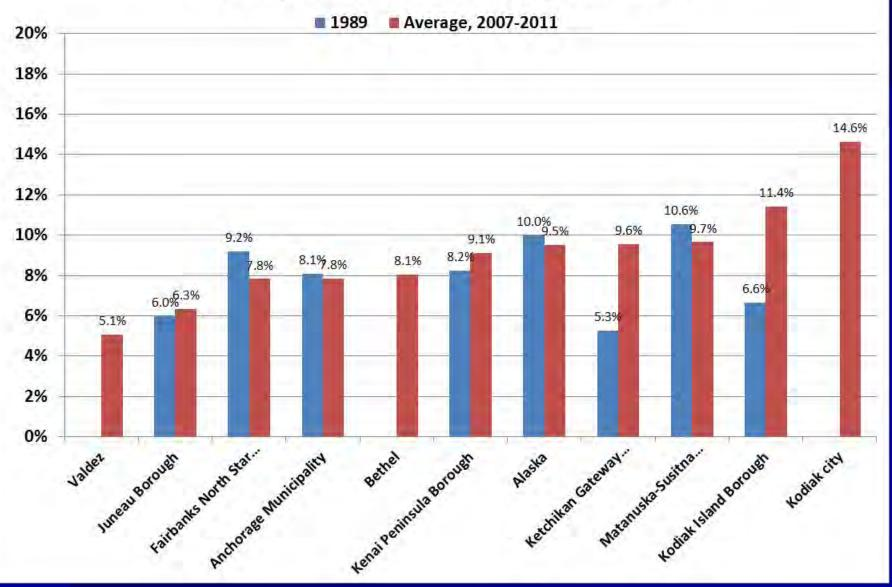


Figure 2.5-1. Geographic cost differentials in 2008

Total Food Fuel

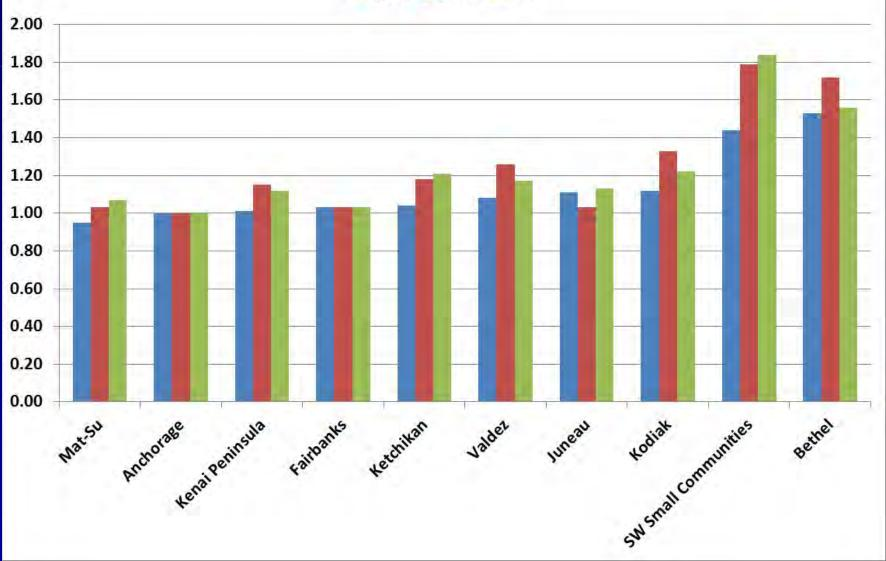


Figure 2.5-2. Cost of food index for non-subsistence areas and proposed non-subsistence area places, referenced from

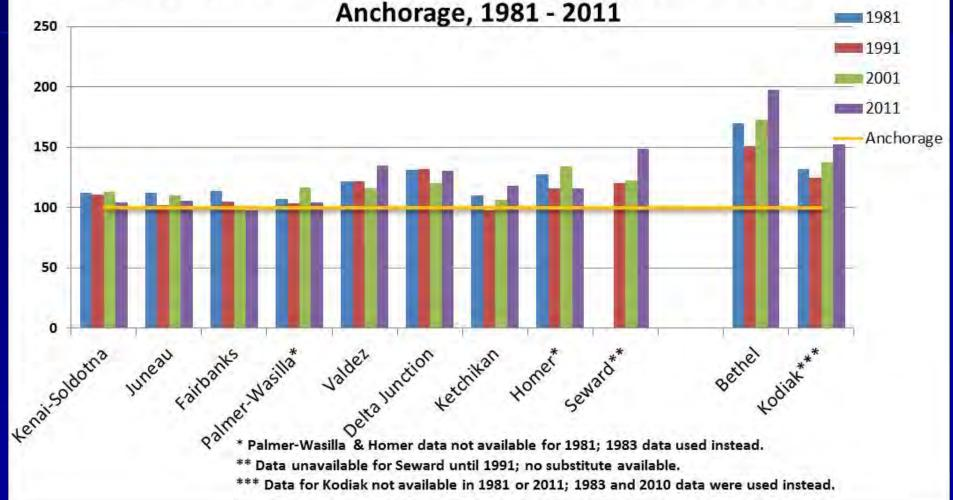


Figure 2.6-1. Wild food harvests in Alaska by area - 2011: Ib usable weight per person per year

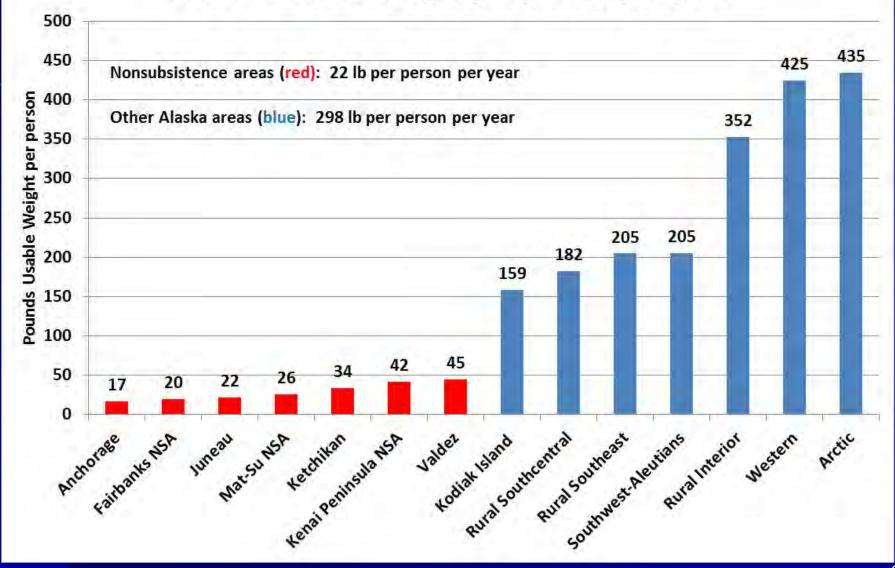
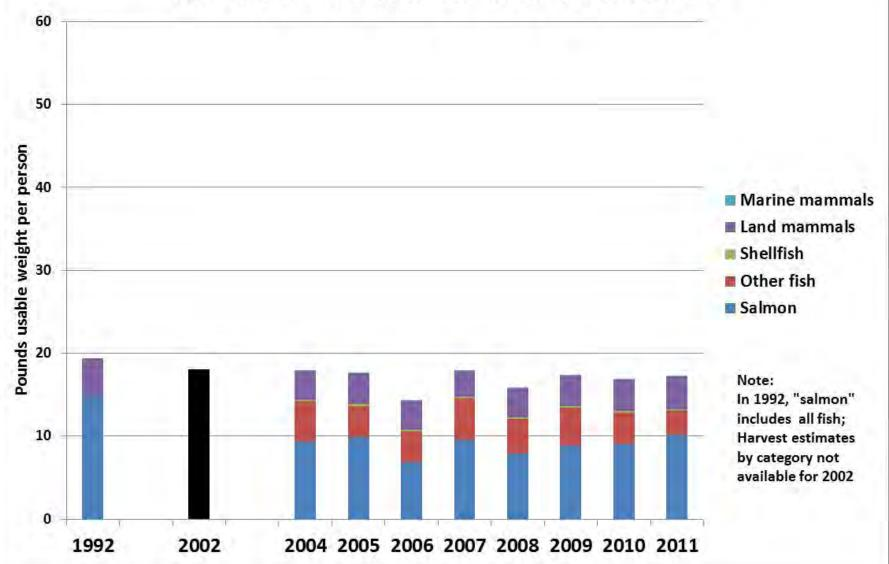
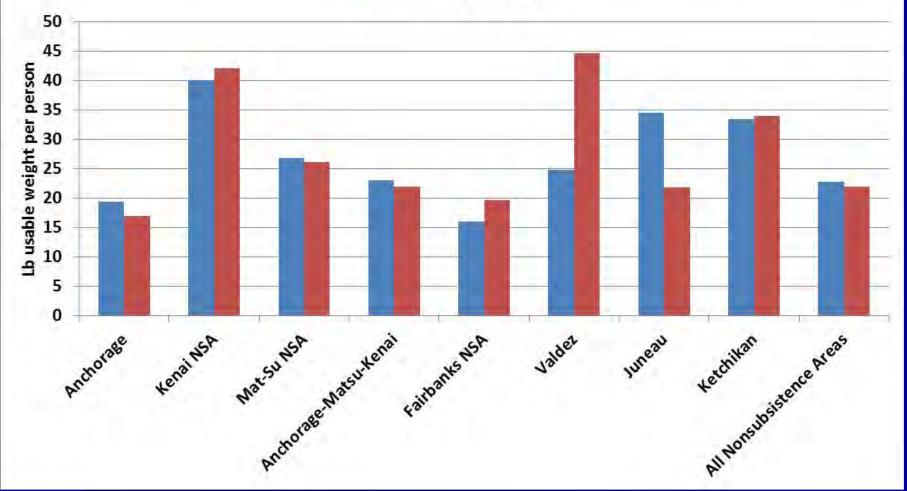


Figure 3.1-11. Anchorage Municipality: estimated harvests of fish and wildlife for home use



Estimated harvests of fish and wildlife resources, pounds usable weight per person, Alaska nonsubsistence areas, 1992 and 2007-2011

1992 2007-2011



33

Figure 2.6-2. Percentage of average American consumption of meat, fish, and poultry produced by fish and wildlife harvests

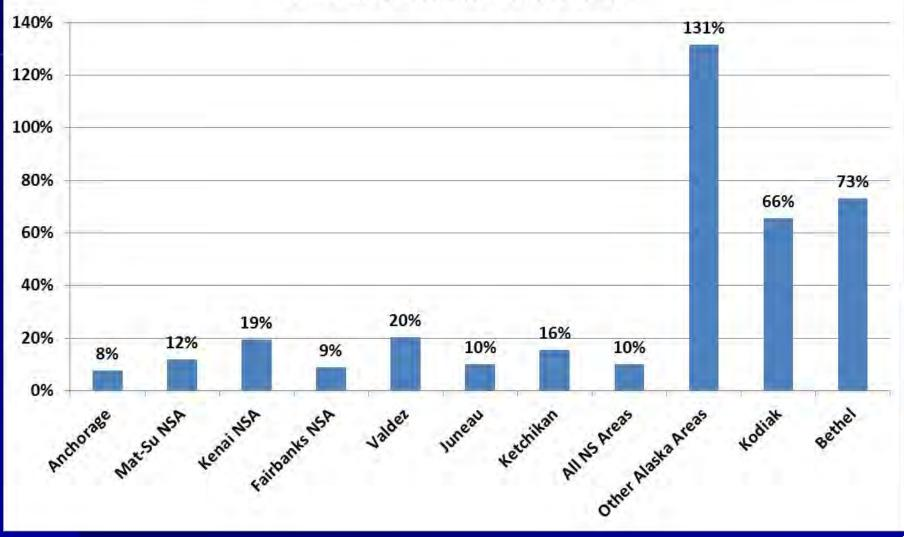


Figure 2.6-3. Percentage of protein requirements produced by fish and wildlife harvests

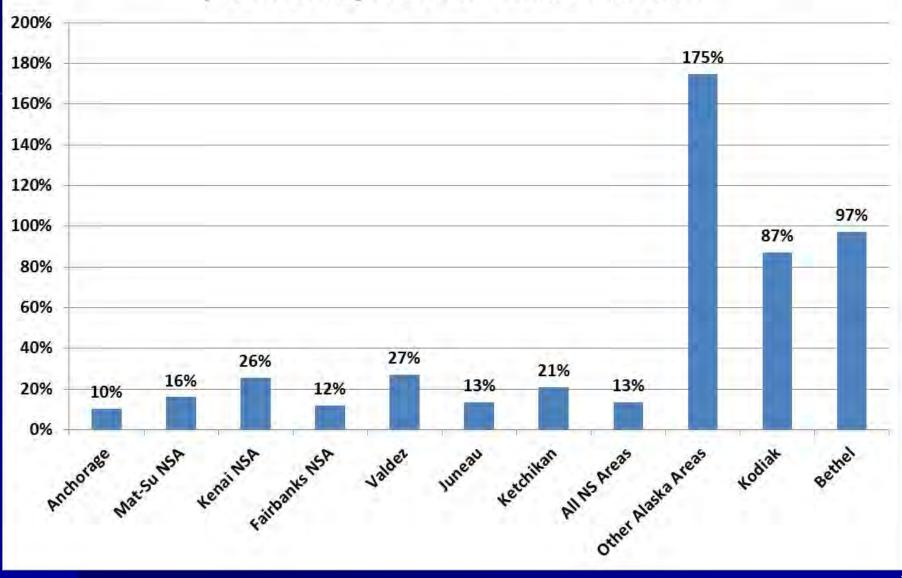


Figure 2.6-7. Salmon harvest for home use by type of fishery, residents of nonsubsistence areas, 5-year average 2007-2011, pounds usable weight

Sport fisheries

Personal use fisheries

Subsistence fisheries

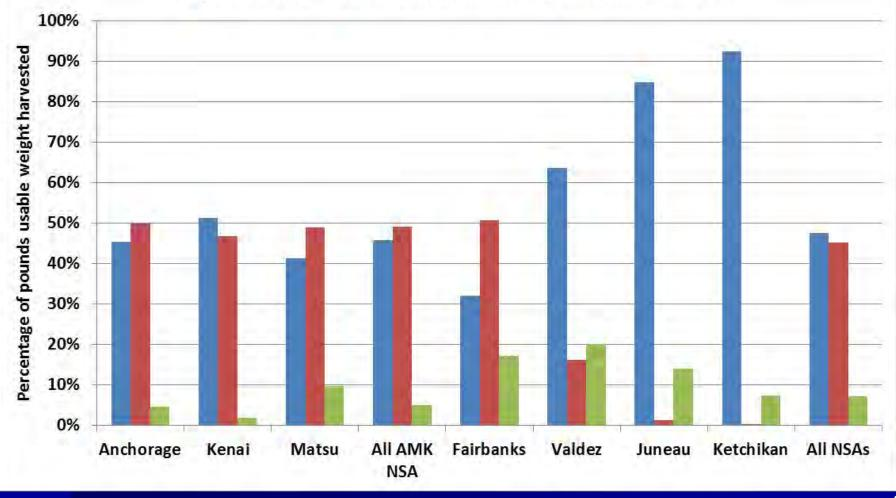
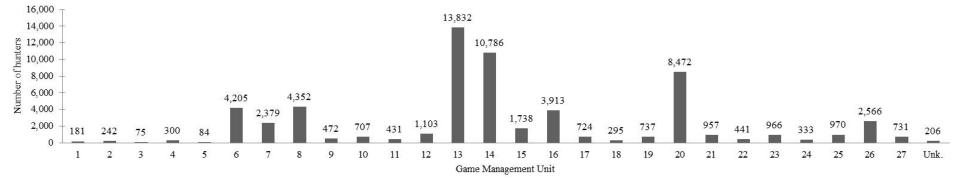


Figure 3.1-16. Total hunters by GMU, Anchorage Municipality residents, 2007–2011

Hunting locations of Anchorage Municipality residents, number of hunters, 2007 - 2011



Summary

 Proposal 38: eliminate all current nonsubsistence areas.

- Proposal 39: reduce size of Fairbanks
 Nonsubsistence Area.
- Proposal 40: create Kodiak Nonsubsistence Area.
- Proposal 41: create Bethel Nonsubsistence Area.
 Department Recommendations: Neutral.