KENAI AND KASILOF RIVERS

PERSONAL USE PHOTO ALBUM

©2009 United Cook Inlet Drift Association

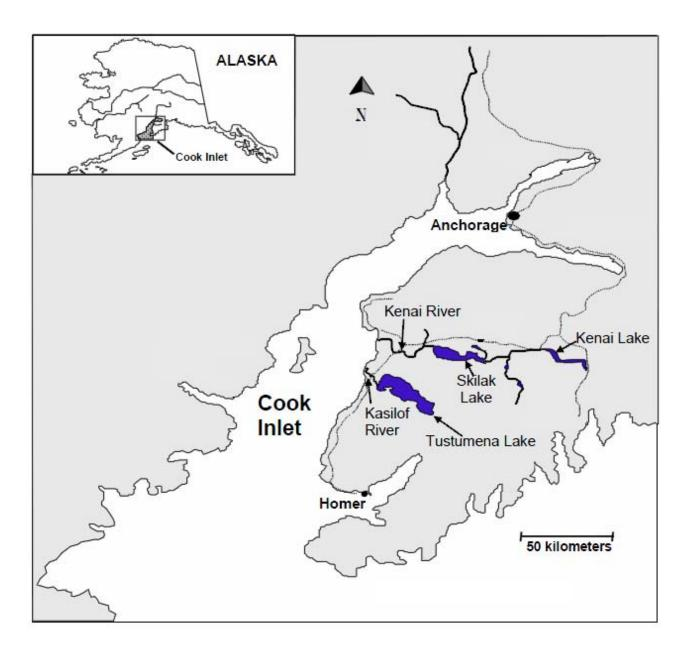


Figure 1. Map of the Kenai and Kailof Rivers, Cook Inlet, Alaska.



Photo #1 – Kenai River © 2009 Robert Correia



Photo #2 – Mouth of Kenai River

© 2009 Daniel, Christopher, Dave & Joanne Wichers, Ed Pederson

___Habitat X Public Safety ___Public Health ___Wanton Waste X Infrastructure X Ethics/Legal ___Community Impacts Comments: No formal law enforcement, blocking view of navigation markers.



Photo #3 – Tents on Beach – Kenai River

© 2009 Daniel, Christopher, Dave & Joanne Wichers, Ed Pederson



Photo #4 - Fish Cleaning on Beach - Kenai River

© 2009 Lisa J. Seifert

____Habitat ____Public Safety 🗶 Public Health ____Wanton Waste ____Infrastructure 🗶 Ethics/Legal ____Community impacts Comments:



Photo #5 – Fish Cleaning on Beach – Kenai River

© 2009 Lisa J. Seifert

____Habitat ____Public Safety **X** Public Health ____Wanton Waste **X** Infrastructure ____Ethics/Legal ____Community Impacts



Photo #6 - Fish Heads on Beach - Kenai River

© 2009 Lisa J. Seifert

___Habitat ____Public Safety **X** Public Health ____Wanton Waste **X** Infrastructure ____Ethics/Legal **X** Community Impacts

Comments: Fish heads/guts are a source of pollution, disease and bacteria.



Photo #7 – Fish Cleaning Among Heads/Guts – Kenai River

© 2009 Lisa J. Seifert

____Habitat **X** Public Safety **X** Public Health ____Wanton Waste **X** Infrastructure **X** Ethics/Legal ____Community Impacts Comments: Cleaning fish in polluted water.



Photo #8 - Gulls & Fish Heads - Kenai River

© 2009 Lisa J. Seifert

__Habitat ____Public Safety 🗶 Public Health ____Wanton Waste 🗶 Infrastructure ____Ethics/Legal 🗶 Community Impacts Source of health issues.



Photo #9 - Gulls, Fish Guts & Vehicles - Kenai River

© 2009 Lisa J. Seifert

____Habitat ____Public Safety **X** Public Health ____Wanton Waste **X** Infrastructure **X** Ethics/Legal **X** Community Impacts Comments:




Photo #10 - Fish Cleaning - Kenai River

© 2009 Richard Hrebin

____Habitat ____Public Safety ____Public Health X Wanton Waste ____Infrastructure ____Ethics/Legal ____Community Impacts

Comments: Uncovered, open air fish cleaning.



Photo #11 – Dip Nets – near Kenai River

© 2009 Richard Hrebin

____Habitat ____Public Safety ____Public Health ____Wanton Waste ____Infrastructure ____Ethics/Legal 🗶 Community Impacts



Photo #12 – Fish Head – Kenai River © 2009 Richard Hrebin

____Habitat ____Public Safety **X** Public Health ____Wanton Waste **X** Infrastructure ____Ethics/Legal ____Community Impacts



Photo #13 – Fish Head Guts – Kenai River © 2009 Richard Hrebin

____Habitat ____Public Safety **X** Public Health ____Wanton Waste **X** Infrastructure ____Ethics/Legal ____Community Impacts



Photo #14 – Fish Cleaning on Beach – Kenai River

© 2009 Richard Hrebin

____Habitat 🗶 Public Safety 🗶 Public Health ____Wanton Waste 🗶 Infrastructure ____Ethics/Legal 🗶 Community Impacts Comments:



Photo #15 - Habitat Damage to Wetlands - Kenai River

© 2009 Richard Hrebin

X Habitat ____Public Safety ____Public Health ____Wanton Waste X Infrastructure X Ethics/Legal X Community Impacts Comments: Impacts on sensitive wetlands.



Photo #16 – Children – Kenai River © 2009 Richard Hrebin

____Habitat ____Public Safety ____Public Health ____Wanton Waste ____Infrastructure **X** Ethics/Legal **X** Community Impacts

Comments: What are we teaching these children about responsible fisheries management?



Photo #17 – Boaters on Kenai River

© 2009 Bobbie Heingartner

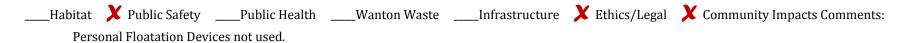




Photo #18 - Dipnetters in the Kenai River

© 2009 Daniel, Christopher, Dave & Joanne Wichers, Ed Pederson

____Habitat ____Public Safety ____Public Health ____Wanton Waste $m{\chi}$ Infrastructure ____Ethics/Legal $m{\chi}$ Community Impacts Comments:



Photo #19 – Dipnetters at the Kenai River

© 2009 Daniel, Christopher, Dave & Joanne Wichers, Ed Pederson





Photo #20 – Ironing Board Fish Cleaning – Kenai River

© 2009 Daniel, Christopher, Dave & Joanne Wichers, Ed Pederson

____Habitat ____Public Safety **X** Public Health ____Wanton Waste **X** Infrastructure ____Ethics/Legal ____Community Impacts Comments:



Photo #21 – Dog at Beach – Kenai River

© 2009 Daniel, Christopher, Dave & Joanne Wichers, Ed Pederson

____Habitat ____Public Safety **X** Public Health **X** Wanton Waste **X** Infrastructure ____Ethics/Legal **X** Community Impacts

Comments: Dogs freely roam the fish cleaning areas.



Photo #22 – Fish Cleaning – Kenai River

© 2009 Daniel, Christopher, Dave & Joanne Wichers, Ed Pederson



Photo #23 – Bank erosion on Kenai River

© 2009 Daniel, Christopher, Dave & Joanne Wichers, Ed Pederson

X Habitat X Public Safety ____Public Health ____Wanton Waste ____Infrastructure X Ethics/Legal ____Community Impacts

Comments: Bank erosion due to boat wakes, very little law enforcement, no personal floatation devices.



Photo #24 – Boats on Kenai River

© 2009 Daniel, Christopher, Dave & Joanne Wichers, Ed Pederson



Photo #25 – Fish Cleaning in Kenai River

© 2009 Daniel, Christopher, Dave & Joanne Wichers, Ed Pederson

____Habitat X Public Safety X Public Health X Wanton Waste ____Infrastructure ____Ethics/Legal ____Community Impacts

Comments: Kenai River is "Category 5" water.



Photo #26 – Bank Erosion on Kenai River

© 2009 Daniel, Christopher, Dave & Joanne Wichers, Ed Pederson

X Habitat X Public Safety ___Public Health ___Wanton Waste ___Infrastructure ___Ethics/Legal ___Community Impacts Comments:

No personal floatation device.



Photo #27 – Bank Erosion on Kenai River

© 2009 Daniel, Christopher, Dave & Joanne Wichers, Ed Pederson

🗶 Habitat 🗶 Public Safety ____Public Health ____Wanton Waste ____Infrastructure ____Ethics/Legal ____Community Impacts Comments: No personal floatation device.



Photo #28 – Fish Discarded – Kenai River © 2009 Wichers

**Mabitat ___Public Safety **X Public Health **X Wanton Waste ___Infrastructure **X Ethics/Legal **X Community Impacts

**Comments: Beach turned into rotting pile of salmon discards.



Photo #29 – Food Vending – Kenai River © 2009 Wichers

____Habitat ____Public Safety X Public Health ____Wanton Waste ____Infrastructure ____Ethics/Legal ____Community Impacts Comments: Food vending at Kenai River.



Photo #30 – Abandoned Salmon – Kenai River

____Habitat ____Public Safety ____Public Health **X** Wanton Waste ____Infrastructure **X** Ethics/Legal ____Community Impacts



Photo #31 – Discarded salmon – Kenai River

— Habitat — Public Safety X Public Health X Wanton Waste — Infrastructure X Ethics/Legal X Community Impacts

Comments: Salmon left to rot.



Photo #32 – Abandoned Salmon – Kenai River © 2009 Wichers

____Habitat ____Public Safety ____Public Health **X** Wanton Waste ____Infrastructure **X** Ethics/Legal ____Community Impacts Comments: Salmon left to rot.





Photo #34 - Patrol – Kenai River © 2009 Wichers

____Habitat ____Public Safety ____Public Health ____Wanton Waste ____Infrastructure 🗶 Ethics/Legal ____Community Impacts Comments:



Photo #35 – Salmon Heads at Camp Site – Kenai River

____Habitat ____Public Safety **X** Public Health ____Wanton Waste ____Infrastructure **X** Ethics/Legal ____Community Impacts Comments:



Photo #36 - Fish Waste Container - Kenai River

____Habitat ____Public Safety **X** Public Health ____Wanton Waste **X** Infrastructure **X** Ethics/Legal ____Community Impacts



Photo #37 – Dipnetting Near Kenai Sewage Treatment Plant © 2009 Wichers

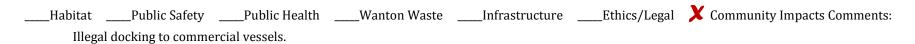
____Habitat ____Public Safety X Public Health ____Wanton Waste ____Infrastructure ____Ethics/Legal ____Community Impacts Comments:

No water quality testing.



Photo #38 – Illegal Use of Commercial Vessels – Kenai River

© 2009 Kirsch







Photo #39 – Fish in Boat – Kenai River © 2009 Kirsch



_____Habitat _____Public Safety _____Public Health _____Wanton Waste _____Infrastructure <code>_____K Ethics/Legal ____Community Impacts</code>

Comments: Tails not clipped as required by regulations.



Photo #41 – Fish in Vessels – Kenai River

— Habitat — Public Safety — Public Health — Wanton Waste — Infrastructure X Ethics/Legal — Community Impacts

Comments: Tails not clipped as required by regulations.



Photo #42 - Fish Cleaning From Dock - Kenai River

© 2009 Kirsch

____Habitat ____Public Safety **X** Public Health ____Wanton Waste **X** Infrastructure **X** Ethics/Legal ____Community Impacts

Comments: Fish heads/guts thrown off of dock. DEC requires processors to grind heads/guts to ¼" maximum size.




Photo #43 – Fish Cleaning From Dock – Kenai River

© 2009 Kirsch

____Habitat ____Public Safety **X** Public Health ____Wanton Waste **X** Infrastructure ____Ethics/Legal ____Community Impacts

Comments: Fish heads/guts thrown off of dock. DEC requires processors to grind heads/guts to ¼" maximum size.



____Habitat ____Public Safety ____Public Health ____Wanton Waste X Infrastructure ____Ethics/Legal ____Community Impacts

Comments: No porta-potties available.



Photo #45 - Traffic and Parking - Kasilof River

© 2009 Curry

____Habitat X Public Safety ____Public Health ____Wanton Waste ____Infrastructure ____Ethics/Legal X Community Impacts



Photo #46 – Illegal Camping / Roads - Kasilof River

© 2009 Wichers

Habitat ___Public Safety ___Public Health ___Wanton Waste ___Infrastructure ___Ethics/Legal ___Community Impacts Comments:



Photo #47 – Illegal Parking on Grasslands - Kasilof River

© 2009 Curry

X Habitat ____Public Safety ____Public Health ____Wanton Waste X Infrastructure ____Ethics/Legal X Community Impacts



Photo #48 – Unattended Garbage - Kasilof River © 2009 Curry

___Habitat ____Public Safety **X** Public Health ____Wanton Waste **X** Infrastructure ____Ethics/Legal **X** Community Impacts Comments: No garbage facilities, garbage piles up on beach areas.



Photo #49 – Habitat Destruction – Kasilof Wetlands

X Habitat ____Public Safety ____Public Health ____Wanton Waste ____Infrastructure X Ethics/Legal ____Community Impacts



Photo #50 - Signage - Kasilof River © 2009 Wichers

X Habitat X Public Safety ____Public Health ____Wanton Waste ____Infrastructure X Ethics/Legal ____Community Impacts



Photo #51 – Signage - Kasilof River © 2009 Wichers

X Habitat ___Public Safety ___Public Health ___Wanton Waste ___Infrastructure X Ethics/Legal ___Community Impacts

Comments: Illegal road / habitat destruction past signage.



Photo #52 – Illegal Parking on Historical Site - Kasilof River

© 2009 Curry

X Habitat ____Public Safety ____Public Health ____Wanton Waste ____Infrastructure X Ethics/Legal ____Community Impacts



Photo #53 – Wooded Area Restroom - Kasilof River

— Habitat — Public Safety X Public Health — Wanton Waste X Infrastructure X Ethics/Legal — Community Impacts

Comments:






Photo #55 – Outdoor Restroom - Kasilof River

Mabitat ___Public Safety **X** Public Health **X** Wanton Waste **X** Infrastructure **X** Ethics/Legal **X** Community Impacts

**Comments:* Toilet paper in wooded area.



Photo #56 – Fish and Garbage in Woods - Kasilof River

____Habitat ____Public Safety **X** Public Health **X** Wanton Waste **X** Infrastructure **X** Ethics/Legal **X** Community Impacts Comments:



Photo #57 – Tent on Grasslands - Kasilof River

X Habitat ____Public Safety ____Public Health ____Wanton Waste ____Infrastructure ____Ethics/Legal X Community Impacts Comments:



Photo #58 – Illegal Camping on Sensitive Grasslands - Kasilof River

X Habitat ____Public Safety ____Public Health ____Wanton Waste ____Infrastructure X Ethics/Legal X Community Impacts

Comments:



Photo #59 - Tents, Vehicles on Sensitive Grasslands - Kasilof River

X Habitat ____Public Safety ____Public Health ____Wanton Waste X Infrastructure X Ethics/Legal X Community Impacts Comments:



Photo #60 – Tenting, Dirt Biking on Sensitive Grasslands - Kasilof River

X Habitat ___Public Safety ___Public Health ____Wanton Waste ____Infrastructure X Ethics/Legal X Community Impacts Comments:



Photo #61 – Illegal Camping - Kasilof River

X Habitat ___Public Safety ___Public Health ___Wanton Waste ___Infrastructure X Ethics/Legal ___Community Impacts

Comments:



Photo #62 – Illegal Camping - Kasilof River

X Habitat ____Public Safety ____Public Health ____Wanton Waste ____Infrastructure X Ethics/Legal ____Community Impacts



Photo #63 – Illegal Camping - Kasilof River

X Habitat ____Public Safety ____Public Health ____Wanton Waste ____Infrastructure X Ethics/Legal ____Community Impacts



Photo #64 - Misplaced Sign - Kasilof River

X Habitat ___Public Safety ___Public Health ___Wanton Waste X Infrastructure X Ethics/Legal ___Community Impacts
Comments: Sign in wrong location, does not match regulations, moved by ADF&G staff?



Photo #65 - Grassland Damage - Kasilof River

X Habitat ____Public Safety ____Public Health ____Wanton Waste ____Infrastructure X Ethics/Legal ____Community Impacts



Photo #66 – Illegal Camping - Kasilof River

X Habitat ___Public Safety ___Public Health ___Wanton Waste ___Infrastructure X Ethics/Legal X Community Impacts



Photo #67 – Halibut Discards - Kasilof River 2009 Wichers

©

species discarded.

___Habitat ___Public Safety **X** Public Health ___Wanton Waste ___Infrastructure **X** Ethics/Legal **X** Community Impacts Comments: Other



Photo #68 – Illegal Camping On Grasslands - Kasilof River

X Habitat ___Public Safety ___Public Health ___Wanton Waste ___Infrastructure X Ethics/Legal ___Community Impacts Comments:



Photo #69 – Homemade Porta-Pottie – Kasilof River

X Habitat ____Public Safety X Public Health ____Wanton Waste X Infrastructure ____Ethics/Legal ____Community Impacts



Photo #70 – Habitat / Illegal Camping – Kasilof River

X Habitat ____Public Safety ____Public Health ____Wanton Waste ____Infrastructure X Ethics/Legal ____Community Impacts



Photo #71 – Illegal Camping – Kasilof River © 2009 Wichers




Photo #72 – Illegal Roads – Kasilof River © 2009 Wichers



Photo #73 – Habitat Destruction – Kasilof River © 2009 Wichers



Photo #74 - ATV Habitat Destruction - Kasilof Grasslands

© 2009 Wichers

X Habitat ____Public Safety ____Public Health ____Wanton Waste ____Infrastructure X Ethics/Legal ____Community Impacts



Photo #75 – Illegal Roads – Kasilof Wetlands © 2009 Wichers



Photo #76 – Habitat Destruction – Kasilof Wetlands © 2009 Wichers



Photo #77 – Illegal Camping - Kasilof River © 2009 Wichers



Photo #78 – Illegal Camping - Kasilof River © 2009 Wichers

Comments: Trailer in this location 3 months.



Photo #79 – Truck in Kasilof River

© 2009 Peninsula Clarion – "Kasilof consumes car"

X Habitat X Public Safety ___Public Health ___Wanton Waste ___Infrastructure ___Ethics/Legal ___Community Impacts

Comments:



Comments: No personal floatation devices.



Photo #81 – Dipnetting - Kasilof River

© 2009 Kirsch

____Habitat X Public Safety ____Public Health ____Wanton Waste ____Infrastructure X Ethics/Legal ____Community Impacts

Comments: No personal floatation devices.



Photo #82 – Out-of-State Truck at Kasilof River

© 2009 Curry

____Habitat ____Public Safety ____Public Health ____Wanton Waste ____Infrastructure 🗶 Ethics/Legal ____Community Impacts

INDEX	Photo #44 – People on Beach – Kasilof River
Photo #1 – Kenai River	Photo #45 – Traffic and Parking – Kasilof River
Photo #1 – Kenai Kiver Photo #2 – Mouth of Kenai River	Photo #46 - Illegal Camping / Roads - Kasilof River
Photo #3 – Tents on Beach – Kenai River	Photo #47 – Illegal Parking on Grasslands - Kasilof River
Photo #4 – Fish Cleaning on Beach – Kenai River	Photo #48 – Unattended Garbage - Kasilof River
Photo #5 – Fish Cleaning on Beach – Kenai River	Photo #49 – Habitat Destruction – Kasilof Wetlands
Photo #6 – Fish Heads on Beach – Kenai River	
Photo #7 - Fish Cleaning Among Heads/Guts - Kenai River	Photo #50 - Signage - Kasilof River
Photo #8 - Gulls & Fish Heads - Kenai River	Photo #51 - Signage - Kasilof River
Photo #9 – Gulls, Fish Guts & Vehicles – Kenai River	Photo #52 – Illegal Parking on Historical Site - Kasilof River
Photo #10 – Fish Cleaning – Kenai River	Photo #53 – Wooded Area Restroom - Kasilof River
Photo #11 – Dip Nets – near Kenai River	Photo #54 -Historical Cabin and Human Waste - Kasilof River
Photo #12 – Fish Head – Kenai River	Photo #55 – Outdoor Restroom - Kasilof River
Photo #13 – Fish Head Guts – Kenai River	Photo #56 – Fish and Garbage in Woods - Kasilof River
Photo #14 – Fish Cleaning on Beach – Kenai River	Photo #57 – Tent on Grasslands - Kasilof River
Photo #15 – Habitat Damage to Wetlands – Kenai River Photo #16 – Children – Kenai River	Photo #58 – Illegal Camping on Sensitive Grasslands - Kasilof River
Photo #17 – Children – Kenai River	Photo #59 – Tents, Vehicles on Sensitive Grasslands - Kasilof River
Photo #17 – Boaters on Renai River Photo #18 – Dipnetters in the Kenai River	Photo #60 – Tenting, Dirt Biking on Sensitive Grasslands - Kasilof River
Photo #19 – Dipnetters at the Kenai River	Photo #61 – Illegal Camping - Kasilof River
Photo #20 – Ironing Board Fish Cleaning – Kenai River	Photo #62 – Illegal Camping - Kasilof River
Photo #21 – Dog at Beach – Kenai River	Photo #63 – Illegal Camping - Kasilof River
Photo #22 – Fish Cleaning – Kenai River	Photo #64 – Misplaced Sign - Kasilof River
Photo #23 – Bank erosion on Kenai River	Photo #65 – Grassland Damage - Kasilof River
Photo #24 – Boats on Kenai River	_
Photo #25 – Fish Cleaning in Kenai River	Photo #66 – Illegal Camping - Kasilof River
Photo #26 – Bank Erosion on Kenai River	Photo #67 - Halibut Discards - Kasilof River
Photo #27 – Bank Erosion on Kenai River	Photo #68 – Illegal Camping On Grasslands - Kasilof River
Photo #28 – Fish Discarded – Kenai River Photo #29 – Food Vending – Kenai River	Photo #69 – Homemade Porta-Pottie – Kasilof River
Photo #30 – Abandoned Salmon – Kenai River	Photo #70 – Habitat / Illegal Camping – Kasilof River
Photo #31 – Discarded salmon – Kenai River	Photo #71 – Illegal Camping – Kasilof River
Photo #32 – Abandoned Salmon – Kenai River	Photo #72 – Illegal Roads – Kasilof River
Photo #33 - Abandoned Fish - Kenai River	Photo #73 – Habitat Destruction – Kasilof River
Photo #34 - Patrol – Kenai River	Photo #74 - ATV Habitat Destruction - Kasilof Grasslands
Photo #35 - Salmon Heads at Camp Site - Kenai River	Photo #75 – Illegal Roads – Kasilof Wetlands
Photo #36 – Fish Waste Container – Kenai River	Photo #76 - Habitat Destruction - Kasilof Wetlands
Photo #37 – Dipnetting Near Kenai Sewage Treatment Plant	Photo #77 – Illegal Camping - Kasilof River
Photo #38 – Illegal Use of Commercial Vessels – Kenai River	Photo #78 – Illegal Camping - Kasilof River
Photo #39 – Fish in Boat – Kenai River	Photo #79 – Truck in Kasilof River
Photo #40 – Fish in Garbage Can – Kenai River	Photo #80 - Dipnetting - Kasilof River
Photo #41 – Fish in Vessels – Kenai River Photo #42 – Fish Cleaning From Dock – Kenai River	Photo #81 – Dipnetting - Kasilof River
Photo #42 – Fish Cleaning From Dock – Kenai River Photo #43 – Fish Cleaning From Dock – Kenai River	
1 HOLD # TO - FISH Gleaning FIOHI DUCK - Kellal Kivel	Photo #82 – Out-of-State Truck at Kasilof River