SITKA MANAGEMENT AREA - SPECIAL REGULATIONS

FRESH WATER SPECIAL REGULATIONS - SITKA AREA

BARANOF LAKE:

- Only unbaited, artificial lures or flies may be used year-round. The use of bait is prohibited.
- Cutthroat and rainbow trout limits (in combination):
- •2 per day, 2 in possession, 14 inch minimum and 22 inch maximum size limit.

BEAVER LAKE:

 \cdot The use of bait is allowed year-round.

BUCK LAKE:

- Only unbaited, artificial lures or flies may be used year-round. The use of bait is prohibited.
- Cutthroat and rainbow trout limits (in combination): 2 per day, 2 in possession, 9 inch minimum and 22 inch maximum size limit.

DEEP LAKE:

· The use of bait is allowed year-round.

GREEN LAKE:

· The use of bait is allowed year-round.

HEART LAKE:

 \cdot The use of bait is allowed year-round.

INDIAN RIVER:

- Upstream of the Sawmill Creek Bridge:
- Closed to chum, coho, and sockeye salmon fishing. All chum, coho, and sockeye salmon caught must be released immediately.

• Pink salmon limits:

- •16 inches or longer: 6 per day, 12 in possession.
- King salmon limits: See Sitka Sound Special Use Area tributaries on page 25.

Indian River continued..

- Downstream of the Sawmill Creek Bridge:
- Closed to chum, coho, pink, and sockeye salmon fishing. All chum, coho, pink, and sockeye salmon caught must be released immediately.
- King salmon limits: See Sitka Sound Special Use Area tributaries on page 25.

LAKE 436:

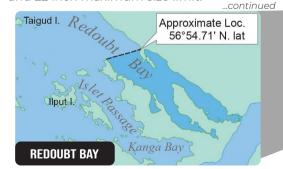
- Only unbaited, artificial lures or flies may be used year-round. The use of bait is prohibited.
 Cutthroat and rainbow trout limits (in combination):
 - 2 per day, 2 in possession, 9 inch minimum and 22 inch maximum size limit.

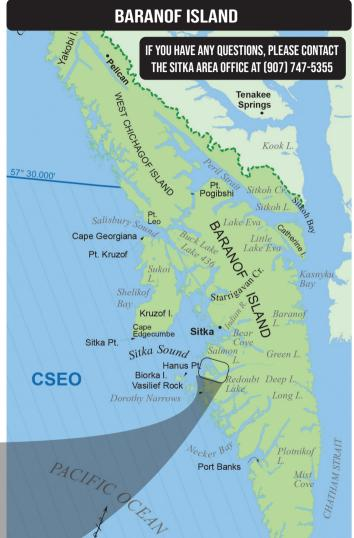
LAKE EVA:

- Only unbaited, artificial lures or flies may be used year-round. The use of bait is prohibited.
 Cutthroat and rainbow trout limits (in combination):
 - 2 per day, 2 in possession, 14 inch minimum and 22 inch maximum size limit.

LITTLE LAKE EVA:

- Only unbaited, artificial lures or flies may be used year-round. The use of bait is prohibited.
 Cutthroat and rainbow trout limits (in combination):
 - 2 per day, 2 in possession, 14 inch minimum and 22 inch maximum size limit.





SITKA MANAGEMENT AREA - SPECIAL REGULATIONS

Alexander

Port

FRESH WATER SPECIAL REGULATIONS - SITKA AREA (CONTINUED)

LONG LAKE:

 \cdot The use of bait is allowed year-round.

<u>PORT BANKS CREEK</u> - outlet stream of Plotnikof Lake (fall steelhead drainage):

- Only unbaited, artificial lures or flies may be used year-round. The use of bait is prohibited.
- Steelhead: Catch-and-release fishing only, all steelhead caught must be released immediately.

REDOUBT LAKE DRAINAGE:

- Sockeye salmon limits:
 - ·16 inches or longer: 4 per day, 4 in possession.
- Redoubt Bay: See Sitka Area Salt Water Special Regulations.

SALMON LAKE:

- Only unbaited, artificial lures or flies may be used year-round. The use of bait is prohibited.
- Cutthroat and rainbow trout limits (in combination): 2 per day, 2 in possession, 14 inch minimum and 22 inch maximum size limit.

SITKA SOUND SPECIAL USE AREA - tributaries in the fresh water drainages that drain into the Sitka Sound Special Use Area (see map on page 25):

- King salmon limits:
 - \cdot 10 per day, 10 in possession, no size limit.
- \cdot Nonresident annual limit does not apply.

SITKOH LAKE:

- Only unbaited, artificial lures or flies may be used year-round. The use of bait is prohibited.
- Cutthroat and rainbow trout limits (in combination): 2 per day, 2 in possession, 14 inch minimum and 22 inch maximum size limit.

STARRIGAVAN CREEK:

• Closed to chum, coho, and sockeye salmon fishing. All chum, coho, and sockeye salmon caught must be released immediately.

- Pink salmon limits:
- ·16 inches or longer: 6 per day, 12 in possession.
- King salmon limits:

 \cdot See Sitka Sound Special Use Area tributaries.

SUKOI LAKE:

- Only unbaited, artificial lures or flies may be used year-round. The use of bait is prohibited.
- Cutthroat and rainbow trout limits (in combination): 2 per day, 2 in possession, 9 inch minimum and 22 inch maximum size limit.

THIMBLEBERRY LAKE:

• The use of bait is allowed year-round.

<u>WRINKLENECK CREEK</u> - main inlet to Swan Lake: • Closed to sport fishing.



A great day of fishing!

SALT WATER SPECIAL REGULATIONS - SITKA AREA

Sitka Pelagic Rockfish Special Area - all the waters of Central Southeast Outside Section (CSEO map on page 23):

• Nonresidents pelagic rockfish: 3 per day, 6 in possession, no size limit.

<u>BEAR COVE</u> (in Silver Bay) - in all waters east of a line between the ADF&G markers in Bear Cove:

• **Closed to snagging.** Any fish hooked elsewhere than in its mouth must be released immediately.

CAPE EDGECUMBE (The Pinnacles) - in the waters off Cape Edgecumbe enclosed by a box defined as 56°55.5'N. lat. and 56°57N. lat. and 135°54'W. long. and 135°57'W. long. (see the map on page 25):

- Closed to halibut and bottomfish fishing, including lingcod and all rockfish. All halibut and bottomfish caught must be released immediately.
- Vessels with halibut on board may not be anchored.

KASNYKU BAY - in all waters west of a line between the ADF&G markers:

Closed to sport fishing for salmon.

MIST COVE - in all waters west of a line between the ADF&G markers:

Closed to sport fishing for salmon.

<u>REDOUBT BAY</u> - South of the latitude of 56°54.71'N. (see the map on page 23):

- Closed to snagging June 1-August 31 by nonresidents; any fish hooked elsewhere than in its mouth must be released immediately.
- Closed to snagging June 1-July 15, by resident anglers; any fish hooked elsewhere than in its mouth must be released immediately.
- Sockeye salmon limits: 4 per day, 4 in possession.

SALT WATER SPECIAL REGULATIONS - SITKA AREA (CONTINUED)

SITKA SOUND SPECIAL USE AREA - In the area of Sitka Sound enclosed on the north by lines from Kruzof Island at 57°20.50'N. lat., 135°45.17' W. long. to Chichagof Island at 57°22.05'N. lat., 135°43'W. long., and from Chichagof Island at 57°22.28' N. lat., 135°41.30'W. long. to Baranof Island at 57°22.28' N. lat., 135°40.95'W. long., and on the south and west by a line running from the southernmost tip of Sitka Point at 56°59.38'N. lat., 135°49.57'W. long. to Hanus Point at 56°51.92'N. lat., 135°30.50'W. long. to the green day marker in Dorothy Narrows to Baranof Island at 56°49.28'N. lat., 135°22.60'W. long; the following regulations apply (see the map):

• See Sitka Sound Special Use Area tributaries in fresh water exceptions on page 23-24.

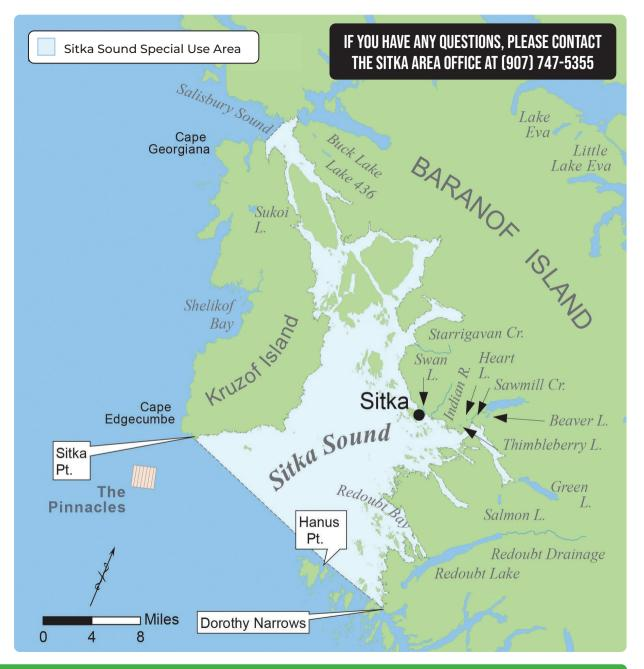
SHELLFISH:

- Closed to sport fishing for shrimp. The personal use shrimp fishery is open. See page 35 for more information.
- Closed to the retention of razor clams. All razor clams caught must be released immediately.

HALIBUT:

 Closed to the retention of halibut by chartered anglers from June 1-August 31.





SITKA MANAGEMENT AREA - SPECIAL REGULATIONS