ALASKA DEPARTMENT OF FISH AND GAME DIVISION OF COMMERCIAL FISHERIES

NEWS RELEASE



Sam Cotten, Commissioner Scott Kelley , Director



Contact: Glenn Hollowell, Finfish Area Management Biologist Ethan Ford, Fisheries Biologist Phone: (907) 235-8191 Lower Cook Inlet Area Office 3298 Douglas Place Homer, AK 99603 Date Issued: Monday, August 1, 2016, 2:00 PM

Lower Cook Inlet Salmon Fishery News Release #16

KACHEMAK BAY PERSONAL USE COHO SALMON FISHERY

The Kachemak Bay set gillnet personal use salmon gillnet fishery opens in the Southern District at **06:00 AM on Thursday, August 18** and continues until 6:00 PM on Wednesday, September 14, or until the guideline harvest range (GHR) of 1,000 to 2,000 coho salmon has been harvested (5AAC 77.549). Fishing periods within this season are outlined below (Section 2, B). Participants in this fishery must be Alaska residents, have a current Alaska sportfishing license, and must have a permit for this specific fishery. These permits are issued from the Homer ADF&G office and are available during normal business hours. Participants in this fishery are requested to report daily catches to the Homer ADF&G office at 235-8191, or 235-1738 during evenings and weekends. Permit holders are also requested to remain on site while set gillnet gear is in operation. Unattended gear may be confiscated if the permit holder cannot be located.

The duration of this fishery is dependent on fish abundance, as well as the number of permits issued and the number of permits actively fished. For example, last year in 2015, with 136 permits issued, only 96 hours of fishing time were required to attain a catch that fell within the GHR, while in the 2005 fishery 213 hours (over four 48-hour periods) were needed with 108 permits issued. Only early run coho salmon are expected to return to the Nick Dudiak Fishing Lagoon in 2016, (Figure 1). The early run peaks during the first week of August and ends approximately August 15, closely corresponding with the regulatory opening date of the personal use fishery. No late-run coho salmon are expected to return to the Nick Dudiak Fishing Lagoon in 2016 and therefore are not anticipated to significantly contribute to this personal use fishery harvest.

Regulation Summary

Below is a summary of regulations governing the Southern District Personal Use Coho Salmon Set Gillnet Fishery, excerpted from the 2015-2016 Statewide Subsistence and Personal Use Fisheries Regulations booklet. <u>*THIS*</u> <u>SUMMARY IS INTENDED AS AN INFORMATIONAL GUIDE ONLY.</u> Regulation booklets, or further clarifications of applicable regulations, can be obtained from the Homer ADF&G office.

1. ALASKA RESIDENT SPORT FISHING LICENSE REQUIRED (except by Alaskan residents exempt from licensing under AS 16.05.400).

2. SEASONS and FISHING PERIODS:

A.) The opening date and time for the Southern District personal use fishery is August 18 at 6:00 AM. The fishery will remain open on two regular 48-hour fishing periods per week (see "B" below) until the harvest is projected to fall between 1,000 and 2,000 coho salmon, at which time an Emergency Order closure will be announced. The season could be closed prior to attainment of the guideline if the department determines that continuation of the fishery could negatively impact wild stocks of coho salmon.

B.) Weekly fishing periods will be 6:00 a.m. Monday until 6:00 a.m. Wednesday and 6:00 a.m. Thursday until 6:00 a.m. Saturday, unless otherwise specified by Emergency Order. All nets must be **totally removed** from the water during closed periods (i.e. *BY* 6:00 a.m.).

3. PERMIT REQUIREMENTS:

A.) Salmon may be taken for personal use only under the authority of a permit issued through the ADF&G Homer office.

B.) Salmon may be taken for personal use purposes only by Alaskan residents. Non-residents <u>MAY NOT</u> assist in the operation of the vessel or gear and may not handle personal use caught fish at the fishing site.
C.) Only one personal use permit may be issued to each household per year (i.e. a household MAY NOT hold a permit for personal use fishing in both Upper and Lower Cook Inlet in the same calendar year).

D.) Permits and that permit holder's sport fishing license must be retained in the possession of the permit holder, and be readily available for inspection while taking fish. A person who transports fish taken for personal use shall have a personal use fishing permit in possession.

E.) A personal use fishing permit holder shall record daily salmon catches by species on the bottom of the fishing permit in the appropriate spaces. *The department also requests that permit holders voluntarily call in their daily catches to the Homer office at 235-8191 (or 235-1738 on evenings and weekends) during the open season to help gauge participation and run strength and to facilitate a final catch within the guideline harvest range.*

F.) Permits must be returned immediately after the fishery closes **EVEN IF NO FISH WERE CAUGHT OR IF THE PERMIT HOLDER DID NOT FISH**. A permit holder who fails to return a permit at the end of the season will be <u>INELIGIBLE</u> to receive a permit during the following year. The voluntary inseason call-in reporting does **NOT** exempt a permit holder from this requirement.

4. LAWFUL GEAR AND GEAR SPECIFICATIONS:

A.) No single personal use set gillnet may exceed 35 fathoms (210 feet) in length. Nets may not exceed 45 meshes in depth and may not exceed 6 inches (*stretched measure*) mesh size. Gillnet web must meet one of the following requirements:

(1) the web must contain at least 30 filaments and all filaments must be of equal diameter;

(2) the web must contain at least six filaments, each of which must be at least 0.20 millimeter (0.008 inches) in diameter.

B.) Each personal use permit holder will plainly and legibly inscribe his/her first initial, last name, and home address on a keg or buoy attached to the gillnet being used.

C.) A permit holder may **NOT** fish more than one net, regardless of net length, at the same time.

D.) No part of a set gillnet may be operated within 600 feet of another set gillnet.

E.) No part of a set gillnet may be set or operated more than **500 feet from the mean high water mark**; no set gillnet may be set seaward of another set gillnet.

<u>NOTE:</u> There are no inherent rights establishing a set gillnet fishing site. The placement of signs, running lines, stakes, buoys or dry nets on the beach in anticipation of incoming tides does not constitute any prior right to a net location. <u>Fishermen are cautioned that the Alaska Wildlife Troopers and/or Fish & Game personnel enforcing regulations in the fishery will make no on-grounds attempt to determine "first in time" status of violators and that ALL permit holders found in violation will receive a citation which could ultimately result in court appearance.</u>

5. LIMITS:

A.) The total annual possession limit is 25 salmon for the head of household and 10 salmon for each dependent of the permit holder.

B.) All salmon taken under the authority of a personal use permit must have both lobes of caudal (tail) fin removed from the salmon before the fish is concealed from plain view or transported from the fishing site (Figure 3).

6. RESTRICTIONS/UNLAWFUL ACTS:

A.) It is unlawful to buy, sell, trade, or barter Personal Use harvested fish, their parts, or eggs.

B.) The taking of Dolly Varden trout, rainbow trout and steelhead trout is prohibited.

C.) It is unlawful to waste salmon (fail to utilize the majority of the carcass, excluding viscera and sex parts) intended for consumption by humans.

7. CLOSED WATERS: There are numerous areas in Kachemak Bay that are closed to commercial and personal use fishing by regulation (5 AAC 21.350 and 5 AAC 77.549). These are summarized below.

Description of the Personal Use Fishing Area

The area of the Southern District open to personal use fishing is comprised of waters described as "nonsubsistence" (5 AAC 99.015. JOINT BOARD NONSUBSISTENCE AREAS), which include those waters east of a line from the easternmost point of Jakalof Bay north to the western most point of Hesketh Island (Figure 2) and north of the latitude of the western most point of Hesketh Island, except for the closed waters described above. Participants are

advised that commercial set gillnetting is also permitted on the same weekly periods as the personal use fishery in parts of the Halibut Cove and Tutka Bay areas.

5 AAC 21.350. Closed waters. (a) Salmon may not be taken in any of the waters listed in this section. (d) Southern District

(1) northeast of a line from a point at 59° 44.43' N. lat., 151° 02.80' W. long., to a point on the shore one-half statute mile southwest of the terminus of Swift Creek at 59° 47.15' N. lat., 151° 05.45' W. long.;

(2) waters of China Poot Bay south and east of a line beneath the Homer Electric Association power line from a point on the north shore of the north arm of China Poot Bay at 59° 33.92′ N. lat, 151° 15.42′ W. long., to a point on the peninsula between the north and south arm of China Poot Bay at 59° 33.47′ N. lat., 151° 15.71′ W. long., to a point on the south shore of the south arm of China Poot Bay at 59° 33.21′ N. lat.; 151° 16.46′ W. long.; (3) waters of Sadie Cove south of 59° 30.00′ N. lat.;

(h) in any bay, estuary, slough or lagoon less than 300 feet in width at mean low tide.

(i) in all other streams or rivers within 500 yards of the terminus or as specified in 5 AAC 39.290.

5 AAC 77.549.PERSONAL USE COHO SALMON FISHERY MANAGEMENT PLAN.

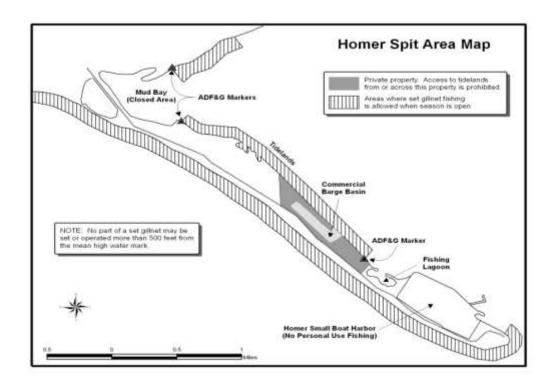
(b) Salmon may NOT be taken in the following waters:

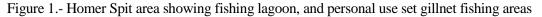
(1) between the terminus of Troublesome Creek and the terminus of the Anchor River;

(2) from the north entrance of the Homer Boat Harbor, northwest along [the east side of] the Homer Spit to a department marker located approximately 200 yards northwest of the entrance to the enhancement lagoon on the Homer Spit;

(3) those waters described in 5 AAC 21.350(d)(1), (d)(3)-(d)(8), (h), and (i). [see above];

(4) west of a line from an ADF&G marker at "Green Timbers" (59° 37.67' N. latitude, 151° 28.38' W. longitude) on the Homer Spit to an ADF&G marker approximately 300 yards east of the Homer airport access road (59° 38.35' N. latitude, 151° 28.71' W. longitude).





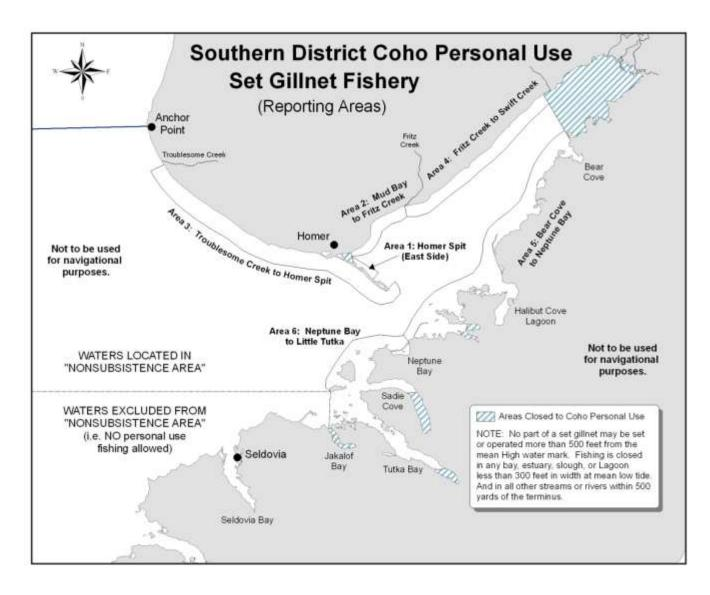


Figure 2.- Southern District personal use salmon fishing area.

Tips of tails must be removed and salmon harvest must be recorded in ink prior to concealing the fish from plain view, or transporting fish from the shoreline adjacent to waters open to fishing, or from the waters open to fishing when fishing from a boat.

PERSONAL USE -CAUGHT FISH MUST HAVE BOTH LOBES OF CAUDAL (TAIL) FIN REMOVED

Figure 3.- Personal use salmon marking (5AAC 77.010(f)).

CALL IN DAILY CATCHES @ 235-8191, Evening/Weekends 235-1738

The Alaska Department of Fish and Game (ADF&G) administers all programs and activities free from discrimination based on race, color, national origin, age, sex, religion, marital status, pregnancy, parenthood, or disability. The department administers all programs and activities in compliance with Title VI of the Civil Rights Act of 1964, Section 504 of the Rehabilitation Act of 1973, Title II of the Americans with Disabilities Act of 1990, the Age Discrimination Act of 1975, and Title IX of the Education Amendments of 1972.

If you believe you have been discriminated against in any program, activity, or facility please write: ADF&G ADA Coordinator, P.O. Box 115526, Juneau, AK99811-5526 U.S. Fish and Wildlife Service, 4401 N. Fairfax Drive, MS 2042, Arlington, VA22203 Office of Equal Opportunity, U.S. Department of the Interior, 1849 C Street NW MS 5230, Washington DC 20240.

The department's ADA Coordinator can be reached via phone at the following numbers: (VOICE) 907-465-6077, (Statewide Telecommunication Device for the Deaf) 1-800-478-3648, (Juneau TDD) 907-465-3646, or (FAX) 907-465-6078

For information on alternative formats and questions on this publication, please contact the following: ADF&G, Division of Commercial Fisheries, P.O. Box 115526, JuneauAK99811 (907)465-4210.