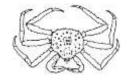
ALASKA DEPARTMENT OF FISH AND GAME DIVISION OF COMMERCIAL FISHERIES

NEWS RELEASE



Cora Campbell, Commissioner Jeff Regnart, Director



 Contact:
 Petersburg Area Office

 Joe Stratman
 P.O. Box 667

 Adam Messmer
 Petersburg, Alaska 99833

 Phone: (907) 772-5238
 (907) 465-4853
 Date: January 31, 2014

 Fax: (907) 772-9336
 (907) 465-4944
 Time: 4:30 p.m.

2013/2014 SOUTHEAST GOLDEN KING CRAB FISHERY ANNOUNCEMENT

Petersburg . . . The 2013/2014 commercial golden king crab fishery in Southeast Alaska will open concurrently with the commercial Tanner crab fishery at 12:00 noon on **Monday, February 10, 2014**.

Guideline Harvest Levels

The Registration A guideline harvest level (GHL) for this season is 495,000 pounds. Management area specific GHLs set within the guideline harvest ranges (GHRs) are as follows:

Management Area	GHR	2013/2014 GHL		
Northern	0 - 175,000	105,000		
Icy Strait	0 - 75,000	20,000		
North Stephens Passage	0 - 25,000	10,000		
East Central	0 - 300,000	200,000		
Mid-Chatham Strait	0 - 150,000	110,000		
Lower Chatham Strait	0 - 50,000	28,000		
Southern	0 - 25,000	22,000		
Registration Area A total	0 - 800,000	495,000		

Maps showing the management area boundaries for golden king crab are included for reference purposes only in this news release. Please refer to 5 AAC 34.107 for descriptions of the golden king crab fishing areas in Registration Area A in the "2012-2014 Commercial King and Tanner Crab Fishing Regulations" booklet found in area offices. Regulations can also be viewed online at:

http://www.adfg.alaska.gov/index.cfm?adfg=fishregulations.commercial

Registration

As announced in a previous news release, the registration deadline for the 2013/2014 commercial golden king crab fishery is January 13, 2014. All commercial fishermen registering for the 2013/2014 commercial golden king crab fishery after January 13, 2014 are required to pay a \$45 late fee [A.S. 16.05.065]. Simultaneous, though separate, registrations are allowed for golden king and Tanner crab (see Simultaneous Registration Regulations section in this news release). Processors are reminded that registration for tenders is required.

Commercial fishermen may register and obtain logbook packets, buoy tags, and other fishery information at Juneau, Sitka, Ketchikan, Petersburg, Wrangell, and Haines area offices. The king crab vessel registration year described in regulation [5 AAC 34.020(b)] runs from June 28 – June 27. Permit holders are advised that those wishing to fish in open golden king crab management areas after June 27, 2014 will need to re-register with the department.

Buoy tag placement is addressed in 5 AAC 34.051(b). Buoy tags are mandatory for all commercial golden king crab gear and are available in any area office in Southeast Alaska for \$1.25 each. Replacement tags are available at all area offices upon receipt of a completed tag replacement affidavit. All missing tag numbers must be provided on the affidavit form before replacements can be issued. The completed affidavit form must be signed by the permit holder and a crewmember. All purchased buoy tags are non-refundable.

Simultaneous Registration Regulations

While the Tanner crab fishery is open, a golden king crab fisherman who is also registered for the Tanner fishery may use a maximum of 80 pots [5 AAC 34.125(b)(3)]. Twenty-four hours after the Tanner season closes regionwide in Registration Area A [5 AAC 35.020(k)], or after a fisherman, or his agent, has unregistered from the Tanner crab fishery, fishermen already registered for golden king crab may purchase an additional 20 tags in order to fish the maximum of 100 pots for golden king crab.

Regulations regarding permit holders with simultaneous registration in golden king crab and Tanner crab fisheries [5 AAC 34.109; 5 AAC 35.106] state that before fishing for golden king crab in a portion of Registration Area A that is closed to Tanner crab fishing, a vessel must have all Tanner crab removed from the vessel, must unregister to fish for Tanner crab by signature of the vessel owner, agent, or permit holder and a department representative, and that once a permit has been unregistered for Tanner crab, Tanner crab may not be retained or sold. **Until a permit holder simultaneously registered for the golden king crab and Tanner crab fisheries unloads all Tanner crab and unregisters to fish for Tanner crab, he or she may not have gear in fishing condition in a portion of Registration Area A that is closed to Tanner crab fishing.** Likewise, if a vessel registered only for golden king crab wants to fish for Tanner crab during the non-core period they must remove all gear from the closed Tanner crab area before registering for Tanner crab.

At the January 2009 Alaska Board of Fisheries meeting on Southeast Shellfish, the board adopted a proposal to allow retention of golden king crab caught in pots configured for the Tanner crab fishery if simultaneously registered for both fisheries and if both fisheries are open. Golden king crab taken in Tanner crab pots as described in 5 AAC 35.125(f) may be retained if the CFEC permit holder fishing for Tanner crab is also registered to fish for golden king crab and if both crab fisheries are open at the same time [5 AAC 34.125(a)].

Also, permit holders with simultaneous registration in golden king crab and Tanner fisheries are required to comply with inseason reporting requirements in place for the golden king crab fishery, **even if the permit holder begins by targeting Tanner crab**.

Logbooks and Reporting Requirements

Logbooks and inseason reporting are mandatory in the golden king crab fishery [5 AAC 34.130 & 5 AAC 34.143]. Logbook packets include instructions for filling out the logbooks, logbook sheets, envelopes for their delivery, maps showing ADF&G statistical areas, and all news releases available at the time the packet is obtained. Logbooks should be sealed in one of the envelopes provided in the registration packets and attached to the fish ticket submitted to the processor upon delivery. The number of crabs, pounds, and number of pot lifts by statistical area must be recorded on fish tickets and logbooks. **Each king crab fisherman shall indicate on the fish ticket at the time of landing any king crab harvested which are not purchased by the processor, or which have been discarded at sea [5 AAC 34.075(a)]. Each Golden King Crab commercial**

buyer of king crab shall indicate on the fish ticket any king crab which was not purchased from a load [5 AAC 34.075(b)]. If golden king and Tanner crab are landed on the same trip, separate logbooks must be completed for each species.

For all golden king crab management areas, inseason reporting will be required daily. The first mandatory call-in for the 2013/2014 season is Tuesday, February 11, 2014. Reporting requirements may be relaxed, by emergency order, inseason. A dedicated phone line, (907) 465-2000, has been established for the reporting of crab logbook data. Multiple calls can be handled simultaneously and message storage is nearly unlimited. Fishermen are also requested to phone in when they change management areas or when discontinuing fishing for the season. For permit holders who wish to text or e-mail their logbook data, please contact Joe Stratman in Petersburg at 772-5238 (office) or 518-0755 (cell), or Adam Messmer in Douglas at 465-4853 (office) 723-3342 (cell) to make arrangements.

Retention of Parasitized Golden King Crab

Golden king crabs that are infected with the barnacle parasite, *Briarosaccus callosus*, may be retained regardless of size or sex [5 AAC 34.112]. Either a scar or the externa of the parasite located under the abdominal flap indicates the presence of this parasite. The scar is a dark brown or black spot about ½ inch in diameter on the soft tissue of the abdominal flap. The externa varies in size, is shaped like a hot dog, and is usually attached to the soft tissue of the abdominal flap. It is possible to have more than one scar or externa on the same crab. The parasite's externa must be removed before the crab is placed into the vessel holding tank.

Closed Areas

The seven golden king crab management areas do not encompass all waters of Registration Area A. Please refer to 5 AAC 34.107 for descriptions of the golden king crab management areas in Registration Area A and 5 AAC 34.150(2)(b) for descriptions of closed waters within Registration Area A. Although waters of District 14 in Glacier Bay north of the latitude of Point Gustavus are listed in 5 AAC 34.107(b) as part of the Icy Strait golden king crab area, federal regulation prohibits commercial fishing for king crabs in this area.

Retention of Blue King Crab

Permit holders with current registration in the golden king crab and Tanner crab fisheries are permitted to retain blue king crab in the 2013/2014 golden king crab and Tanner crab fisheries [5 AAC 34.110 (e)] from areas described as blue king crab fishing areas [5 AAC 34.108]. However, the waters of District 11 in Holkham Bay [5 AAC 34.108 (a)] east of a line from Point Coke to Point Astley are currently closed to personal use fishing for blue king crab, so this area will be closed to commercial blue king crab fishing by emergency order. Also, the waters of District 14 in Glacier Bay north of the latitude of Point Gustavus are described as a blue king crab fishing area [5 AAC 34.108(c)], but commercial king crab fishing in waters of Glacier Bay is currently prohibited by federal regulation. For specific information on commercial fishing in waters of Glacier Bay National Park contact the National Park Service at (907) 697-2230.

Lost Pots

Reporting of lost pots or pots left in a closed area in fishing condition should be directed to the Alaska Wildlife Troopers (AWT) offices in Juneau (465-4000) or Ketchikan (225-5118).

Other Requirements and Information

Fishermen are also reminded that weather delay criteria for Tanner and king crab fisheries have been recently adopted in regulation. Any delay to the start of the 2013/2014 Tanner and golden king crab

fisheries due to weather will be announced 24 hours before the start of the fisheries [5 AAC 35.110(b) and 34.110(f)].

A person or vessel that operates pots or ring nets for commercial, subsistence, personal use, or sport purposes during the 30 days immediately before the scheduled opening date of the commercial fishery may not participate in that king crab fishery [5 AAC 34.128(a)]. This prohibition does not apply to the operation of commercial shrimp or Dungeness crab pots [5 AAC 34.128 (b)]. Fishermen are reminded to review gear storage requirements and other pertinent regulations in the Southeast Alaska king and Tanner crab regulations handout.

Fishermen are reminded to account for any groundfish taken for bait prior to or during the golden king crab fishery. Groundfish harvested for bait should be marked as disposition code 92, landed catch, on the crab fish ticket for the trip on which the bait was taken. Sablefish, halibut, lingcod, shortspine thornyhead, shortraker, rougheye, and yelloweye rockfish may not be retained for bait.

Each management area will be managed inseason and closed by emergency order once the individual management area GHLs are reached. If GHLs are not reached in all management areas by September 30, 2014, the department will, at that time, consider allowing additional fishing time based on remaining GHL, relative abundance indices, and department data analysis requirements. In addition, the department intends to evaluate relative abundance indices inseason, and in areas where recent fishery performance has trended downward, may consider closing a management area prior to reaching the GHL if relative abundance indices are poor.

The Emergency Orders corresponding with this announcement are EO 1C0114 and EO 1C0214.

News releases web site: http://www.adfg.alaska.gov/index.cfm?adfg=cfnews.main.

Office	Ketchikan	Petersburg	Wrangell	Sitka	Juneau	Haines	Hoonah	Yakutat
ADF&G	225-5195	772-3801	874-3822	747-6688	465-4250	766-2830		784-3255
AWT	225-5111	772-3983	874-3215	747-3254	465-4000		945-3620	

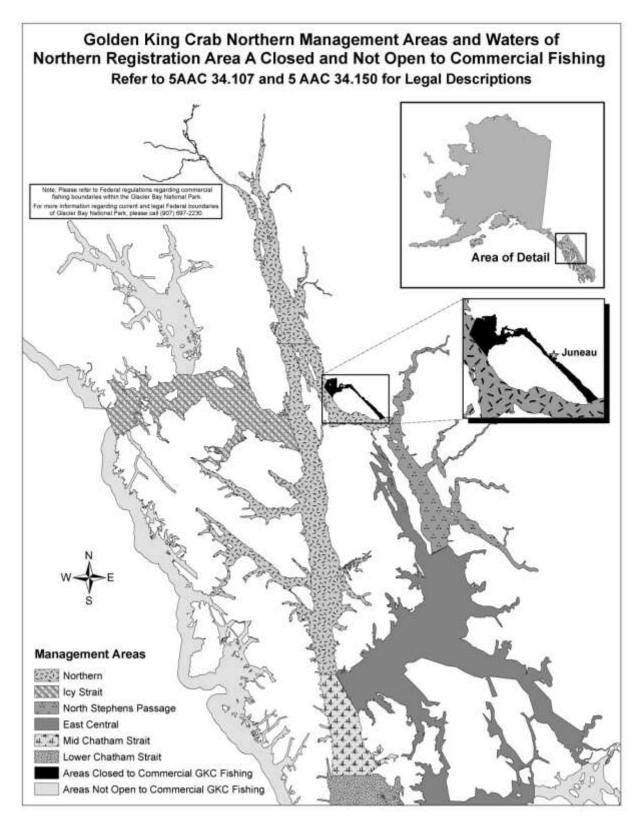


Figure 1: Chart of golden king crab management areas in northern Southeast Alaska. Management area boundaries shown are for general information purposes only and are not intended as legal descriptions.

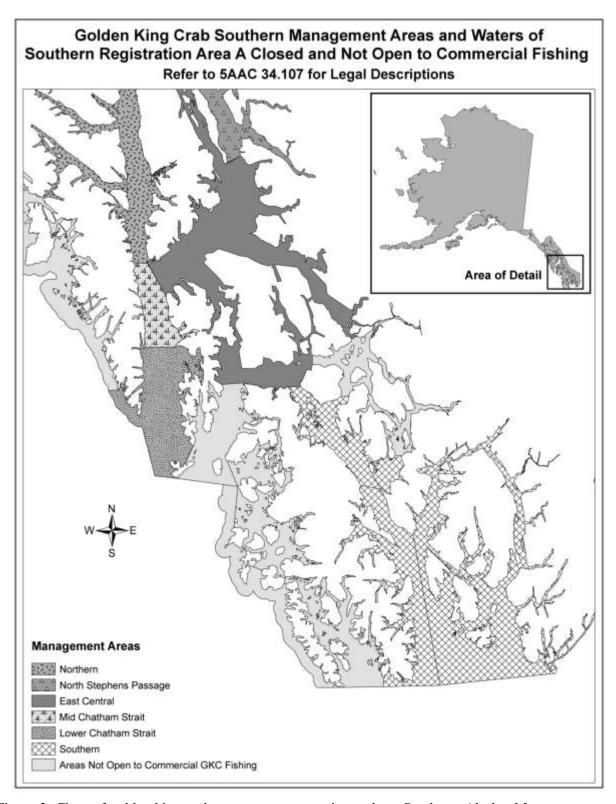


Figure 2: Chart of golden king crab management areas in southern Southeast Alaska. Management area boundaries shown are for general information purposes only and are not intended as legal descriptions. For specific area boundaries, please refer to written legal descriptions in 5 AAC 34.107. See <u>Closed Areas</u> section in this news release for more information on Glacier Bay.