# SOUTHEAST ALASKA

Sport Fishing Regulations Summary 2018

Effective until the 2019 Summary is issued







WWW.ADFG.ALASKA.GOV

**LICENSING** & REGIONAL REGULATIONS **YAKUTAT** 

HAINES & **SKAGWAY** 

**JUNEAU & GLACIER BAY**  **SITKA** 

**PETERSBURG** & WRANGELL

PRINCE OF WALES ISLAND **KETCHIKAN** 

#### Contents

Booklet Instructions and Regional Map	
LICENSES, GENERAL REGULATIONS & LIMITS:	:
Licensing:	
License Requirements and Fees 5–6	
King Salmon Stamp Requirements and Fees 6	
Harvest Records6	
General Regulations:	
Prohibited Acts	
Liability for Violations7	
Methods and Means7–8	
Use of Sport-Caught Fish as Bait 8	
Possession of Sport-Caught Fish 8	
Sport Fishing From Commercially Licensed	
Vessels8	
Seasons, Bag Limits & Size Limits:	
Fresh water9	
Salt water	
SPECIAL REGULATIONS BY AREA: Southeast Alaska Waters Index	
<b>Yakutat</b>	
Haines/Skagway17–18	
Juneau/Glacier Bay	
Sitka	
Petersburg/Wrangell	
Prince of Wales Island	
<b>Ketchikan</b>	
OTHER INFORMATION:	
Shellfish Regulations	
Species Information and Identification 38–41	
Definitions	
Trout Management	
Trophy Fish Program	
Transfer of Possession Form	

#### Alaska Department of Fish and Game



#### **DIVISION OF SPORT FISH**

1255 W. 8th Street P.O. Box 115526 Juneau, Alaska 99811-5526 (907) 465-4180

Bill Walker, *Governor* Sam Cotten, *Commissioner* Tom Brookover, *Director* 

The Department of Fish and Game (ADF&G) is responsible for managing fish and game under statutory authority from the Alaska Legislature. By law, the mission of the Department of Fish and Game is to protect, maintain, and improve the fish, game, and aquatic plant resources of the state, and manage their use and development in the best interest of the economy and the well-being of the people of the state, consistent with the sustained yield principle.

The Division of Sport Fish is one of five divisions in the department. By law, the mission of the Division of Sport Fish is to protect and improve the state's recreational fisheries resources. Division of Sport Fish operations are largely funded by anglers and recreational boaters through contributions to Federal Aid in Sport Fish Restoration and Fish and Game funds. At least 15 percent of the state's federal aid apportionment must be used for improvement of recreational boating facilities and access.

### ADF&G may change fishing regulations at any time by emergency order.

Statewide, over 50 emergency orders may be issued to open or close seasons or areas, modify bag limits and methods and means in any given year. Most, but not all, affect salmon fishing, as opposed to fishing for resident species. Emergency orders may also be posted at key access points. All emergency orders are widely announced via news media, and are accessible on recorded ADF&G hotlines, at ADF&G offices (see a list on the back cover), and online at www.adfg.alaska.gov/SF/EONR.

### **Sport Fish Regulations**

#### Alaska Board of Fisheries

The Alaska Board of Fisheries (Board) adopts Alaska's fishing regulations under statutory authority from the Alaska Legislature. The Board sets fishing seasons, bag limits, and methods and means. It also sets policy and provides direction of the management of the state's fishery resources through regulatory management plans. The Board consists of seven members that are appointed by the governor, confirmed by the Legislature, and serve 3-year terms.

The board process is one of the more open systems for incorporating public input into state fisheries policy. The Board meets four to six times per year to consider proposed changes to fishing regulations in specific areas of the state. Any individual or organization may submit a proposal to change a fishing regulation. The Board uses biological and socioeconomic information provided by the Alaska Department of Fish and Game, public comment, and guidance from the Alaska Department of Public Safety and Alaska Department of Law when creating regulations.

The Board meets on a 3-year cycle. It most recently addressed Southeast Alaska fishing regulations in January, 2018. The 2019/2020 board meeting cycle will include Cook Inlet area all finfish.

#### **Alaska Board of Fisheries Current Members**

John Jensen (Chair)	Petersburg
Fritz Johnson	Dillingham
Reed Morisky	Fairbanks
Orville Huntington	Huslia
Alan Cain	Anchorage
Israel Payton	
Robert Ruffner	Soldotna

For more information on the board process, contact the Alaska Department of Fish and Game, Boards Support Section at: (907) 465-4110.

### **How to Use This Book**

**Licensing Requirements** - Read licensing and harvest recording requirements on pages 5 and 6.

**Regional Regulations** - These outline allowable sport fishing gear, possession requirements for sport caught fish, and other general regulations, as well as prohibited acts.

**General Regulations** - Read the general regulations for seasons, bag, possession, and size limits, and methods and means for the area in which you intend to fish.

**Special Regulations** - Check the Southeast Alaska Waters index on pages 13-14. If a special regulation exists for the species when and where you plan to fish, follow the special regulation; special regulations supersede the general regulations listed for that area. If the waters you plan to fish DO NOT APPEAR in the index or within the special regulations, follow the general regulations for seasons, bag, possession, and size limits, and methods and means for that area.

This summary of Alaska sport and personal use fishing and shellfish regulations is published by the Division of Sport Fish as a service to anglers. It is not intended to be a complete digest of all fishing regulations.

For a complete list of all sport fishing regulations, see the Alaska Administrative Code, Title 5 at:

http://www.legis.state.ak.us/basis/folioproxy.asp?url=http://wwwjnu01.legis.state.ak.us/cgi-bin/folioisa.dll/aac

Some regulations in this booklet may be changed by the Alaska Board of Fisheries during its regular meetings, by emergency regulation, or by emergency order at any time.

#### **Cover Photo**

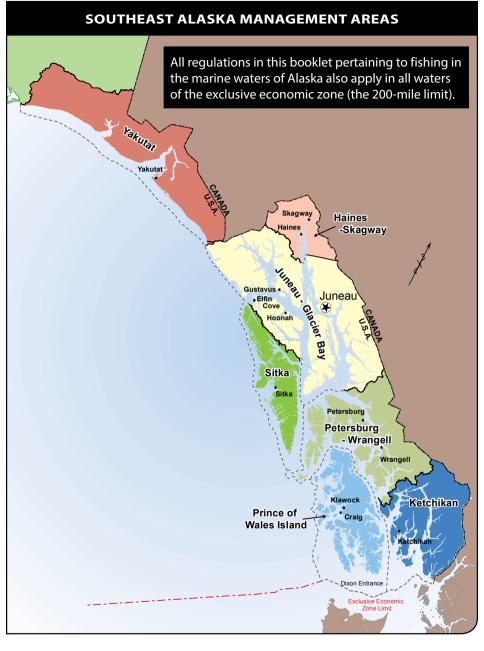


Think you took the next cover photo? Send it our way. Visit: www.wefishak.alaska.gov

• Main Image: Alain Soltys-Gray fishing the roadside waters of Juneau.

### **Emergency Orders:** *Inseason changes to regulation*

Regulations in this booklet may be changed by emergency order at any time. If an inseason change has been made by emergency order, follow the inseason regulation regulation regulations listed in this booklet. Any such changes can be found by contacting ADF&G Sport Fish Offices or online at the ADF&G website. You can sign up to receive emergency orders and news releases via email at <a href="https://www.wefishak.alaska.gov">www.wefishak.alaska.gov</a>.



### SUMMARY OF NEW REGULATIONS FOR 2018

### Southeast Alaska

**Anglers Please Note:** New or revised regulations and information for 2018 are printed in **GREEN TEXT** with a corresponding symbol.



As of January 1, 2020 all anglers sport fishing from a vessel in salt waters of Southeast Alaska will be required to have in possession, and utilize, a deepwater release mechanism to return and release nonpelagic rockfish to the depth it was hooked, or to at least 100 feet in depth, whichever is shallower. All vessels will be required to have at least one functional deepwater release mechanism on board and readily available for use when sport fishing activities are taking place.

Nonresident – Sablefish (Black Cod) 4 per day, 4 in possession, no size limit, annual limit of 8 fish.



### **New Special Regulations**

#### Yakutat Management Area

• Yakutat management area is closed to personal use and sport fishing for Dungeness crab.

#### Juneau Management Area

• Sheep Creek above Thane Road Bridge is now open to sport fishing under Juneau Area Road System freshwater regulations.

#### Sitka Management Area

- Sitka Sound Special Use Area tributaries (map on page 25) in the freshwater drainages that drain into the Sitka Sound Special Use Area: king salmon limits: no size limit, 10 daily, 10 in possession; king salmon nonresident annual limit does not apply.
- In the waters of District 13 (for Alaska residents): there is a bag and possession limit of 10 gallons of whole or deheaded spot shrimp.
- Central Southeast Outside (Sitka) Area Pelagic Rockfish: Nonresident 3 per day, 6 in possession, no size limit.

## An Alaska sport fishing license is required for all resident anglers 18 and older and nonresident anglers 16 and older to fish in all fresh and salt waters of Alaska.

- In accordance with the regulations outlined in this summary booklet, a sport fishing license allows you to take, or attempt to take, finfish or shellfish in the fresh or salt waters of Alaska. Additionally, you may need a King Salmon Stamp or a Harvest Record Card (see page 6).
- Your sport fishing license, PID or DAV must be in your possession while you are sport fishing.
- All persons engaged in sport fishing or in possession of sport caught finfish or shellfish must show their sport fishing license, required harvest record and/or stamp, and their harvest to any representative of ADF&G or any peace officer of the state, upon request.
- No person may alter, loan, or transfer to any other person any sport fishing license; and no person may use any license issued to another person.
- If your sport fishing, hunting, or trapping license is revoked in any state, you may not obtain an Alaska sport fishing license.

#### A Resident of Alaska is a Person Who...

For the preceding 12 consecutive months, has maintained a home in Alaska with the intent to stay, and who is not claiming residency (or receiving benefits under a claim of residency) in another state, territory or country. Benefits include but are not limited to, applying for a resident fishing or hunting license in another state, obtaining a driver's license in another state, or receiving benefits or paying taxes as a resident of another state.

#### **Active Duty Military Personnel and Their Dependents...**

- Stationed in Alaska for the preceding 12 months may purchase a resident sport fishing license regardless of benefits received in another state. Resident sport fishing regulations apply.
- Permanently stationed in Alaska for less than 12 months may purchase a nonresident military license and nonresident military annual king salmon stamp at reduced rates and are considered nonresidents. Nonresident sport fishing regulations apply.

If you have questions about your residency, call your local Alaska Wildlife Troopers (telephone numbers listed on page 43).

#### **License Fees** | Alaska Residents

Annual sport fishing license\$29  Alaska residents 18 or older. Valid for the calendar year.
ADF&G Permanent (Senior) ID Card (PID) Free to qualifying residents Alaska residents 60 or older may apply for a PID for hunting, fishing, and trapping. For residents only - if you become a nonresident, your PID is no longer valid, requiring you to purchase a nonresident sport fishing license.
ADF&G Disabled Veteran Card (DAV)Free to qualifying residents Alaska residents who are disabled veterans (with disability of 50% or greater that was incurred during military service), may apply for a DAV for hunting and fishing. If you become a nonresident, your DAV is no longer valid, requiring you to purchase a nonresident sport fishing license.
Sport fishing license for the blind\$0.50  Affidavit required—available from a license vendor or ADF&G.
Income restricted

To be eligible for a low income license, an Alaskan resident must have an annual family or household income equal to or less than the most recent poverty guidelines for the state set by the U.S. Department of Health and Human Services for the year preceding application. A.S. 16.05.340 (a)(6) Visit: <a href="http://www.adfg.alaska.gov/index.cfm?adfg=license.lowincome">http://www.adfg.alaska.gov/index.cfm?adfg=license.lowincome</a>

### License Fees | Nonresidents

1-day sport fishing license	\$25
3-day sport fishing license	
7-day sport fishing license	\$70
14-day sport fishing license	\$105
Annual sport fishing license	\$145

Residents of Yukon Territory may purchase nonresident licenses at Alaska resident license fees.

### Nonresident Military License and Fee

Nonresident annual military sport fishing license ......\$29

Only for active duty members of military service permanently stationed in Alaska for less than 12 months or for dependent(s) of such.

#### HARVEST RECORD

Harvest records are required by **ALL** anglers when harvesting any species with an annual limit. Species with an annual limit are listed in the General Regulations section.

- Areas to record harvested species with an annual limit are printed on each sport fishing license.
- A harvest record card is required for resident anglers under 18, nonresident anglers under 16, and PID or DAV licensed anglers.
- Immediately upon landing and retaining a fish that has an annual limit, all anglers must enter the species, date, and location, <u>IN INK</u>, on the harvest record form on the back of their sport fishing license or their harvest record card.
- A person obtaining a duplicate or additional license or harvest record card must transfer their harvest records of species with annual limits previously landed during the current year to their new license or harvest record card.



#### LICENSES/STAMPS/HARVEST CARDS

**Sport fishing licenses and King Salmon Stamps** may be purchased online at: www.adfg.alaska.gov/store or from a license vendor (most sporting goods stores).

Harvest Record Cards are available online at:

http://www.adfg.alaska.gov/static/license/sportlicense/pdf/sf harvest record card.pdf , from ADF&G offices, and from fishing license vendors.

**PID/DAV licenses** – Apply online at: http://www.adfg.alaska.gov/index.cfm?adfg=license.proxy

#### KING SALMON STAMP

Anglers sport fishing for king salmon (except king salmon stocked in landlocked lakes) must purchase a current year's king salmon stamp. Stamps purchased online can be printed immediately. If you purchase a physical stamp, it must be signed across the face of the stamp, in ink, and stuck to the back of your sport fishing license.



This is an example of a king salmon stamp purchased online.

### **King Salmon Stamp Fees**

	Resident king salmon stamp\$10
	Nonresident 1-day stamp\$15
	Nonresident 3-day stamp\$30
	Nonresident 7-day stamp\$45
	Nonresident 14-day stamp\$75
	Nonresident annual stamp\$100
	Nonresident military annual stamp\$30
	Duplicate stamp\$5
-	

#### The following persons do not need a king salmon stamp:

- Resident anglers under 18 and nonresident anglers under 16.
- Residents who possess an ADF&G PID or a DAV card.
- · Residents with the \$5 income restricted license.
- Residents with the 50¢ license for the blind.







#### **DATA COLLECTION REQUIREMENTS**

 Upon request by a department representative or state peace officer, anglers must forfeit the heads of any salmon or trout with external or an adipose finclip along with date and location of catch.

#### LIABILITY FOR VIOLATIONS

 Unless otherwise provided by regulation or statute, a person who violates a provision of these regulations is strictly liable for the offense, regardless of that person's intent.

#### PROHIBITED ACTS

### CLOSED WATERS/ WATERS CLOSED TO SPORT FISHING:

 Unless otherwise posted by department markers, it is unlawful to cast, drift, or place by any means a hook, bait, artificial lure, or artificial fly into waters closed to sport fishing.

### BAIT PROHIBITED IN FRESH WATER FROM NOVEMBER 16 THROUGH SEPTEMBER 14:

- Only unbaited, artificial lures or flies may be used.
- The use of bait is only allowed from September 15 through November 15, unless otherwise noted in the <u>Special Regulations</u> listed on pages 15–32.

#### **FELT-SOLED BOOTS PROHIBITED:**

 The use of footgear with absorbent felt or other fibrous material on the soles is prohibited while sport fishing in fresh water.

#### **GAFFS PROHIBITED:**

 A gaff may not be used to puncture any fish intended or required to be released.

#### **MOLESTING OF FISH:**

 Molesting or impeding spawning or the natural movement of fish contrary to lawful methods and means of sport fishing is prohibited.

### POSSESSION OR MARKING OF LIVE FISH OR LIVE FISH EGGS:

- It is unlawful to possess, transport, or release live fish or live fish eggs, or in any way mark any live fish prior to release.
  - except in accordance with the terms of a permit that may be issued by the Commissioner under 5 AAC 41 or AS 16.05.930(a),
  - or in accordance with sport fishing provisions listed on page 8 under "Use of sport-caught fish as bait."

#### **SALE OF SPORT-CAUGHT FISH PROHIBITED:**

 No person may buy, sell, or barter sport-caught fish or their parts.

#### **SNAGGING IN FRESH WATER PROHIBITED:**

- It is unlawful to intentionally snag or attempt to snag any fish in fresh water.
- "Snag" means to hook a fish elsewhere than in its mouth. A fish unintentionally hooked elsewhere than its mouth must be released immediately.

#### **WASTE OF FISH:**

 The intentional waste or destruction of any species of sport-caught fish is prohibited.

#### **USE OF EXPLOSIVES OR TOXICANTS:**

• The use of any toxicant or explosive is prohibited in the taking of any fish in the waters of Alaska. Except that a shaft tipped with an explosive charge (commonly known as a bangstick or powerhead) or a firearm may be used on board a vessel in saltwater to dispatch a fish caught with legal gear.



#### METHODS AND MEANS

#### **SPORT FISHING GEAR:**

Unless otherwise provided in regulation, sport fishing may be conducted only by use of:

- A single line per angler attached to not more than one plug, spoon, spinner, or series of spinners, or two flies, or two hooks.
- The line must be closely attended.
- No more than six lines may be fished from any vessel.
  - The maximum number of fishing lines that may be fished from a vessel engaged in charter activities is equal to the number of paying clients on board the vessel but cannot exceed six lines.

#### FRESHWATER SPORT FISHING:

Fish may **not** be taken in fresh water by means of:

- Fixed or weighted hooks and lures (except those of standard manufacture).
- Multiple hooks with gap between point and shank larger than one-half inch.
- Spear, unless permitted by area regulations; or arrow, unless permitted by area regulations.
- The use of bait is only allowed from September 15 through November 15. This regulation applies to all fresh waters, unless otherwise noted in the specific exceptions listed on pages 15-32.
- Fresh waters closed to salmon fishing but open to trout, grayling, char, or kokanee fishing are also open to the taking of salmon less than 16-inches in length.
- Sport fishing through the ice is permitted with the use of two closely attended lines, provided only one hook or artificial lure is used on each line.

#### FISH LADDERS:

• Fishing is allowed within 300-feet of fish ladders unless otherwise posted by department markers. No person may fish from, on, or in a fish ladder.

#### **METHODS AND MEANS (CONTINUED)**

#### **POWER-ASSISTED FISHING REEL:**

A power-assisted fishing reel may only be used to sport fish if:

- The reel is mounted on a fishing rod by means of a reel seat and;
- The reel assembly, motor, gearbox, fishing line, reel-mounted battery, or other reel-mounted attachments weigh no more than 15 pounds in total when detached from the fishing rod.

#### **SPORT FISHING GEAR FOR HERRING AND SMELT:**

 In salt water, herring and smelt may be taken with the use of 15 or less unbaited single or multiple hooks attached to a single line.


#### **USE OF UNDERWATER SPEAR (SALTWATER):**

 In salt water, spears and spearguns may be used to take fish, subject to applicable seasons and limits, by persons who are completely submerged, provided that the spear or speargun is not tipped with an explosive charge.

#### **USE OF ATTRACTOR (BEAD):**

An attractor, including a bead, when used with an artificial fly, artificial lure, or bare hook, must be:

- Either fixed within two inches of the bare hook, fly, or lure,
- Or be free sliding on the line or leader.
- A bead fished on the line above a bare single hook is legal gear in waters where only flies may be used.



### SPORT FISHING FROM COMMERCIALLY LICENSED VESSELS

- A person sport fishing from a vessel licensed for commercial salmon fishing shall immediately mark harvested salmon by removing its dorsal (large back) fin. This marking requirement doesn't apply to commercial vessels that are also registered as charter vessels when paying clients are on board.
- Sport fishing from a commercially licensed vessel while commercially caught salmon are in possession is illegal in waters closed to commercial salmon fishing.
- A person may not sport fish and commercial fish for salmon from the same vessel on the same day.
- A person may not possess unpreserved sport caught salmon on any commercial salmon vessel while engaged in commercial salmon fishing.
- Additional restrictions and provisions apply to persons and vessels who participate in commercial shellfish fisheries. See commercial shellfish regulations for specific information.

#### **USE OF SPORT-CAUGHT FISH AS BAIT**

- Unless provided for in this section, fish taken under sport fishing regulations may not be used as bait, except:
  - Herring, chum salmon, pink salmon, and whitefish may be used as bait, and:
  - Species for which bag limits, seasons, or other regulatory methods and means are not provided in sport fishing regulations, as well as:
  - The head, tail, fins, closely trimmed skeleton, and viscera of legally taken sport fish, may be used as bait.
- Live herring and other species for which no seasonal or harvest limits are specified in sport fishing regulations may be used as live bait, except that live fish may **not** be used as bait for sport fishing in fresh water.
  - Live bait may be possessed, transported or released only in the salt waters of the regulatory area in which it was taken.

### POSSESSION OF SPORT-CAUGHT FISH (EXCEPT HALIBUT)

- Sport-caught fish, their parts, and articles manufactured from such fish may be possessed within the state by any person at any time, and may be transported within and exported out of the state by any person at any time, except that no person may possess any unpreserved fish, or part of one, not legally taken by the angler, unless the angler furnishes, upon request of any peace officer of the state, a statement signed by the person taking the fish stating the type of fish, number of fish, location, date taken, and license number. The statement is unnecessary if the person possessing the fish is accompanied by the person who took the fish. (See Transfer of Possession Form on page 47). No person may possess fish which were not legally taken.
- A person may possess only the limit of fish allowed for the water on which that person is fishing.
- Upon request by an employee of the department, or a peace officer of the state, a person must present for inspection any fish taken or possessed by the person in a sport fishery.
- Upon request by an employee of the department or a peace officer of the state, a person while taking fish must present, for inspection, any apparatus designed to be or capable of being used to take fish in a sport fishery.

#### POSSESSION OF SPORT-CAUGHT HALIBUT

- Pacific halibut fisheries are managed by the federal government under international treaty.
- Federal possession and landing requirements for sport-caught halibut differ from state regulations. Possession includes unpreserved AND preserved fish for halibut, but possession limits only apply in salt waters. Transfer of Possession forms, as mentioned in the previous section, are not valid for halibut.
- Consult federal regulations for: bag, size, and possession limits for guided (charter) anglers; possession and landing requirements.
- Federal halibut regulations are available from: NOAA Fisheries Alaska Region, (907) 586-7228 https://alaskafisheries.noaa.gov/fisheries/sport-halibut

#### **General Regulations** - Fresh Water

The Fresh Water Fishing Season for all species is open year-round (except for king salmon in the fresh waters between Cape Fairweather and the International Boundary at Dixon Entrance).

#### KING SALMON

- Yakutat Area (between Cape Suckling and Cape Fairweather) (see map on page 15):
  - 20 inches or longer: 1 per day, 1 in possession.
  - Less than 20 inches: 10 per day, 10 in possession.
  - Nonresident anglers—Annual limit of 3 fish, 28 inches or greater in length, and a harvest record is required for nonresident anglers (see page 6). Check with the nearest ADF&G office for inseason changes.
- Southeast Alaska (outside of the Yakutat Area):

#### **CLOSED**

#### **COHO SALMON**

- Between Cape Suckling and Cape Fairweather:
  - 16 inches or longer: 4 per day, 8 in possession.
- Between Cape Fairweather and Dixon Entrance:
  - 16 inches or longer: 6 per day, 12 in possession.

#### **CHUM, PINK, AND SOCKEYE (INCLUDING KOKANEE) SALMON**

• 16 inches or longer: 6 of each species per day, 12 of each species in possession.

### COHO, CHUM, PINK, AND SOCKEYE (INCLUDING KOKANEE) SALMON (IN COMBINATION)

• Less than 16 inches: 10 per day, 10 in possession.

#### **STEELHEAD**

• 36 inches or longer: 1 per day, 2 in possession. 2-fish annual limit, harvest record required (*see page 6*).

#### **CUTTHROAT AND RAINBOW TROUT (IN COMBINATION)**

• 11 inch minimum and 22 inch maximum: 2 per day, 2 in possession.

#### **DOLLY VARDEN**

• No size limit: 10 per day, 10 in possession.

#### **BROOK TROUT**

No size limit: 10 per day, 10 in possession.

#### **ARCTIC GRAYLING**

• No size limit: 10 per day, 10 in possession.

#### **OTHER FISH SPECIES NOT LISTED ABOVE**

No size limit, no bag or possession limit.



It is unlawful to operate a motorized or tracked vehicle, without a valid Fish Habitat permit, in or across waters where salmon, trout, Dolly Varden, Arctic char, sheefish or whitefish spawn, rear, or migrate Contact the ADF&G Division of Habitat in Douglas (907) 465-4105 or Craig (907) 826-2560 for information.

#### **General Regulations** - *Salt Water*

The Salt Water Fishing Season for all species is open year-round, except for halibut, lingcod, rockfish, Tanner crab, and resident king crab fisheries. For Shellfish Regulations see pages 33-36.

#### KING SALMON

- 28 inches or longer—Bag, possession, annual and size limits are established by emergency order, as specified in the Southeast Alaska King Salmon Management Plan.
- Less than 28 inches—Retention prohibited.
- Nonresident anglers—A harvest record is required (see page 6). Anglers should check with the nearest ADF&G office for current bag, possession, annual and size limit regulations.
- Charter operators and crew members may not retain king salmon while clients are on board the vessel.

#### COHO, CHUM, PINK, AND SOCKEYE SALMON

• 16 inches or longer: 6 of each species per day, 12 of each species in possession.

#### COHO, CHUM, PINK, AND SOCKEYE SALMON (IN COMBINATION)

• Less than 16 inches: 10 per day, 10 in possession.

#### **STEELHEAD**

• 36 inches or longer: 1 per day, 2 in possession. 2–fish annual limit, harvest record required (see page 6).

#### **CUTTHROAT AND RAINBOW TROUT (IN COMBINATION)**

• 11 inch minimum and 22 inch maximum: 2 per day, 2 in possession.

#### **DOLLY VARDEN**

• No size limit: 10 per day, 10 in possession.

#### **SABLEFISH (BLACK COD)**

• Alaska residents: No size limit: 4 per day, 4 in possession.

Nonresidents: 4 per day, 4 in possession - no size limit. 8 fish annual limit, harvest record required (see page 6).

#### **SHARKS (EXCEPT SPINY DOGFISH)**

• No size limit: 1 per day, 1 in possession. 2 shark annual limit, harvest record required (see page 6).

#### **SPINY DOGFISH**

No size limit: 5 per day, 5 in possession, harvest record <u>not</u> required.



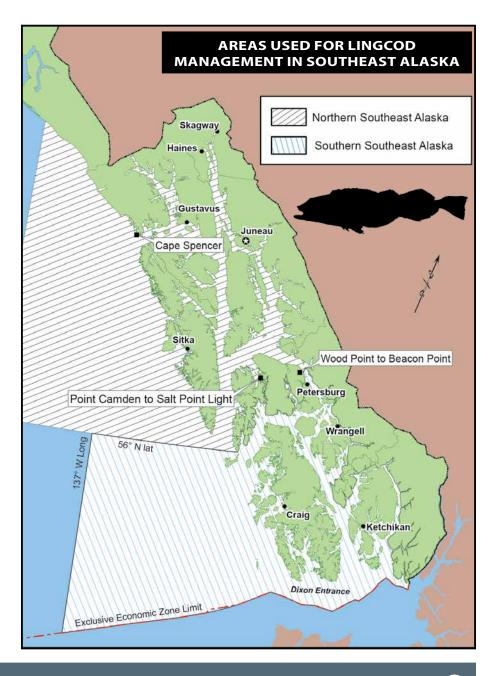
#### LINGCOD

- **Season:** May 16–November 30.
- Charter operators and crew members may not retain lingcod while clients are on board the vessel.
  - Northern Southeast Lingcod Area:
    - Alaska Residents—No size limit: 1 per day, 2 in possession.
    - *Nonresidents*—1 per day, 1 in possession, 30–35 inches or 55 inches and longer, annual limit of 2 fish, one of which is 30–35 inches in length, and one that is 55 inches or greater in length, harvest record required (*see page 6*).
  - Southern Southeast Lingcod Area
    - Alaska Residents—No size limit: 1 per day, 2 in possession.
    - *Nonresidents* 1 per day, 1 in possession, 30–45 inches or 55 inches and longer, annual limit of 2 fish, one of which is 30–45 inches in length, and one that is 55 inches or greater in length, harvest record required (*see page 6*).

#### **HALIBUT**

- Pacific halibut fisheries are managed by the federal government under international treaty.
- Federal possession and landing requirements for sport-caught halibut differ from state regulations. Possession includes unpreserved AND preserved fish for halibut.
- Proxy fishing for halibut is not allowed.
- **Season**: February 1–December 31.
- Unguided anglers—limit is 2 per day, 4 in possession, no size limit.
- Consult federal regulations for the following: bag, size, and possession limits for guided (charter) anglers; possession and landing requirements, and inseason changes to the regulations.
- Federal halibut regulations are available from:

NOAA Fisheries Alaska Region, (907) 586-7228, http://www.fakr.noaa.gov/sustainablefisheries/halibut/sport.htm



#### **PELAGIC ROCKFISH**

- Pelagic rockfish include black, blue, dark, dusky, widow, and yellowtail. These six species are uniformly gray, green, brown, or black (see page 38). All rockfish not listed as pelagic are considered non-pelagic.
- 5 per day, 10 in possession, no size limit.

#### NON-PELAGIC ROCKFISH (All Southeast Waters)

- Charter operators and crew members may not retain non-pelagic rockfish while clients are on board the vessel.
- As of January 1, 2013 anglers sport fishing from a charter vessel when releasing non-pelagic rockfish are required to have in possession, and utilize, a deepwater release mechanism to return and release these rockfish to the depth it was hooked, or to at least 100 feet in depth, whichever is shallower
- A charter vessel must have at least one functional deepwater release mechanism on board and readily available for use when sport fishing activities are taking place.
- Upon request, a deepwater release mechanism must be presented to a local representative of the department or a peace officer of the state.

#### **Southeast Waters**

- Alaska Residents: 1 per day, 1 in possession, no size limit.
- Nonresidents: 1 per day, 1 in possession, no size limit; annual limit of 1 yelloweye, which must be recorded, in ink, on the back of the angler's sport fishing license or on a harvest record card immediately at the time of harvest (see page 6).

#### **Southeast Outside Waters**

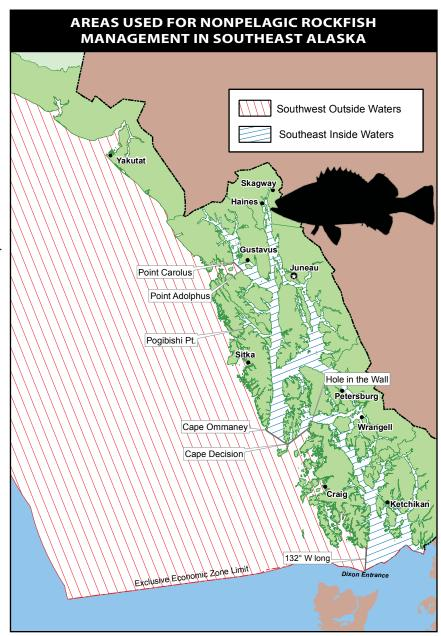
Retention of nonpelagic rockfish is prohibited in all Southeast Alaska Outside Waters from August 1 through August 31, 2018. All anglers fishing from a vessel in these waters during this time must have a functional deepwater release mechanism on board (regardless of target species) and all anglers must release nonpelagic rockfish at depth of capture or at least 100 feet using a deepwater release mechanism.

#### OTHER SPECIES AND OTHER SPECIES GROUPS NOT LISTED ABOVE

No bag or possession limit, no size limit.

#### **Deepwater Release Device Required in 2020**

Beginning January 1, 2020 all anglers sport fishing from a vessel in salt waters of Southeast Alaska will be required to have in possession, and utilize, a deepwater release mechanism to return and release nonpelagic rockfish to the depth it was hooked, or to at least 100 feet in depth, whichever is shallower. All vessels will be required to have at least one functional deepwater release mechanism on board and readily available for use when sport fishing activities are taking place.



#### **SOUTHEAST ALASKA WATERS INDEX**

YAKUTAT AREA	
Fresh Water Special Regulations	<u>Page</u>
All Yakutat Road System Streams	15
Situk-Ahrnklin Estuary	15
Antlen River drainage (Pike Lakes)	15
Lost River drainage	15
Lost River	
Ophir Creek	
Tawah Creek	
Situk River drainage	
Yakutat Bay streams, Ocean Cape to Pt. LaTo	ouche16
Salt water Special Regulations	<u>Page</u>
Ankau Lagoon	
Village Lagoon	16
Yakutat Area Lingcod	
HAINES AREA	_
For all Water Constal Described and	
Fresh Water Special Regulations	<u>Page</u>
Chilkat River drainage	17
Chilkat River drainage Mosquito Lake Chilkat Lake	17 17
Chilkat River drainage Mosquito Lake Chilkat Lake Chilkoot River drainage	17 17 17
Chilkat River drainage Mosquito Lake Chilkat Lake Chilkoot River drainage Herman Lake	17 17 18 18
Chilkat River drainage Mosquito Lake Chilkat Lake Chilkoot River drainage Herman Lake One Mile Creek	17 17 18 18
Chilkat River drainage Mosquito Lake Chilkat Lake Chilkoot River drainage Herman Lake One Mile Creek Sawmill Creek drainage	
Chilkat River drainage Mosquito Lake Chilkat Lake Chilkoot River drainage Herman Lake One Mile Creek	
Chilkat River drainage Mosquito Lake Chilkat Lake Chilkoot River drainage Herman Lake One Mile Creek Sawmill Creek drainage Walker Lake	
Chilkat River drainage Mosquito Lake Chilkat Lake Chilkoot River drainage Herman Lake One Mile Creek Sawmill Creek drainage Walker Lake	
Chilkat River drainage Mosquito Lake Chilkat Lake Chilkoot River drainage Herman Lake One Mile Creek Sawmill Creek drainage Walker Lake  SKAGWAY AREA Fresh Water Special Regulations	
Chilkat River drainage Mosquito Lake Chilkat Lake Chilkoot River drainage Herman Lake One Mile Creek Sawmill Creek drainage Walker Lake  SKAGWAY AREA Fresh Water Special Regulations Lost Lake	
Chilkat River drainage Mosquito Lake Chilkat Lake Chilkoot River drainage Herman Lake One Mile Creek Sawmill Creek drainage Walker Lake  SKAGWAY AREA Fresh Water Special Regulations Lost Lake Pullen Creek (above Second Ave.)	
Chilkat River drainage Mosquito Lake Chilkat Lake Chilkoot River drainage Herman Lake One Mile Creek Sawmill Creek drainage Walker Lake  SKAGWAY AREA Fresh Water Special Regulations Lost Lake	


JUNEAU AREA	١

Fresh Water Special Regulations	<u>Page</u>
Annex Lake	19
Antler Lake	19
Distin Lake	19
Dorothy Lake	19
Florence Lake	
Hasselborg Lake	
Jims Lake (Admiralty Island)	20
Kook Lake (Chichagof Island)	20
Lake Alexander (Admiralty Island)	20
Lake Guerin (Admiralty Island)	20
Shelter Lake	20
Turner Lake	
Young Lake	20
Juneau Area Road System drainages	21
Auke Lake drainage	21
Auke Creek mouth	21
Auke Nu drainage	
Bear Creek (Douglas Island)	21
Cowee Creek	
Duck Creek	
Fish Creek Pond	
Glacier Lake	
Herbert River	
Jordan Creek	
Kowee Creek (Douglas Island)	
McGinnis Creek	
Mendenhall Lake	
Montana Creek	
Moraine Lake	
Peterson Creek Salt Chuck (Salt Lake)	
Salmon Creek Reservoir	
Steep Creek	
Switzer Creek	
Twin Lakes	
Vanderbilt Creek	
Waydelich Creek (Wadleigh Creek)	
Windfall Lake drainage	22

#### **Juneau Saltwater Special Regulations**

All salt waters adjacent	<u>Pag</u>
to the Juneau road system	22
Auke Bay	22
Chatham Strait and Lower Lynn Canal	22
Gastineau Channel -Wayside Park Fishing Dock	22
Salt Lake	

#### **SITKA AREA**



Bear Cove (in Silver Bay)	24
Cape Edgecumbe (The Pinnacles)	
Chatham Strait	24
Redoubt Bay	24
Mist Cove	24
Kasnyku Bay	24
Sitka Sound Special Use Area	

Wrinkleneck Creek (main inlet to Swan Lake).....24

Sitka Saltwater Special Regulations

Page

#### **PETERSBURG AREA** Fresh Water Special Regulations Page Blind Slough tributaries, including Manmade Hole .....26 **WRANGELL AREA** Fresh Water Special Regulations <u>Page</u> Eagle Lake 27

Pats Lake 27 Tyee Lake 27 

#### PRINCE OF WALES ISLAND AREA

Fresh Water Special Regulations	<u>Pag</u>
108 Creek	
Control Lake drainage	28
Dog Salmon Creek	28
Eagle Creek	28
Hunter Bay Creek	28
Hatchery Creek	28
Karta River drainage	
Karta Lake	
Kegan Lake	28
Klakas Creek	
Klawock River drainage	28
Luck Lake (including Eagle Creek)	29
Marge Lake	29
Mellen Lake	
Noname Lake	
Old Franks Creek	
Red Bay Lake	
Salmon Bay Lake	

**YAKUTAT** 

POW Area Continued	<u>Pag</u>
Salmon Bay Lake drainage	29
Salmon Lake (Karta River)	
Sarkar Lake	
Sarkar River drainage	
Shinaku Lake	
Staney Creek	
Summit Lake	
Sweetwater Lake drainage	
Thorne River drainage including	
Control Lake drainage	29
POW Area Saltwater Special Regulations	
Klawock Harbor	29
Twelve-Mile Arm	

#### **KETCHIKAN AREA**

Fresh Water Special Regulations	Pa
Bakewell Lake	3
Big Goat Lake	
Bugge Lake	
Claude Lake	
Ella Lake drainage	
Ella Lake	
Fish Creek	30
Gokachin (Sealevel) Creek	30
Grace Lake	30
Half-Moon Lake	
Heckman Lake	3
Humpback Lake drainage	3
Humpback Lake	
Jordan Lake	3
Little Goat Lake	3
Mahoney Lake drainage	3
Mahoney Creek	
Mahoney Lake	
Upper Mahoney Lake	3
Manzanita Lake	
Manzoni Lake	3
McDonald Lake drainage	3
McDonald Lake	
Minne Lake	3

Ketchikan Area Continued	Pag
Naha River drainage	31
Patching Lake	
Nellie Lake	31
Nooya Lake	31
Orchard Lake	31
Orton Lake	31
Reflection Lake	31
Shelokum Lake	31
Spit Creek	31
Steelhead Creek	31
Wilson Lake	31
Ketchikan Road System	
Carlanna Creek	
Carlanna Lake	
City Park Ponds (Ketchikan Creek)	32
Harriet Hunt Lake	32
Herring Cove Creek	32
Ketchikan Creek	32
Ketchikan Lake	32
Schoenbar Creek	32
Ward Creek drainage	32
Whitman Lake	32
Notabilean Auga Calturaton Franchisma	
Ketchikan Area Saltwater Exceptions	22
Behm Canal (north)	
Behm Canal (south)	
Ketchikan Sport Terminal Harvest Area	
Naha Bay area	
Neets Bay	
Thomas Basin	32
Hyder Area Freshwater Exceptions	
Fish Creek	32

LICENSING & REGIONAL **REGULATIONS** 

HAINES & **SKAGWAY** 

**JUNEAU & GLACIER BAY**  **SITKA** 

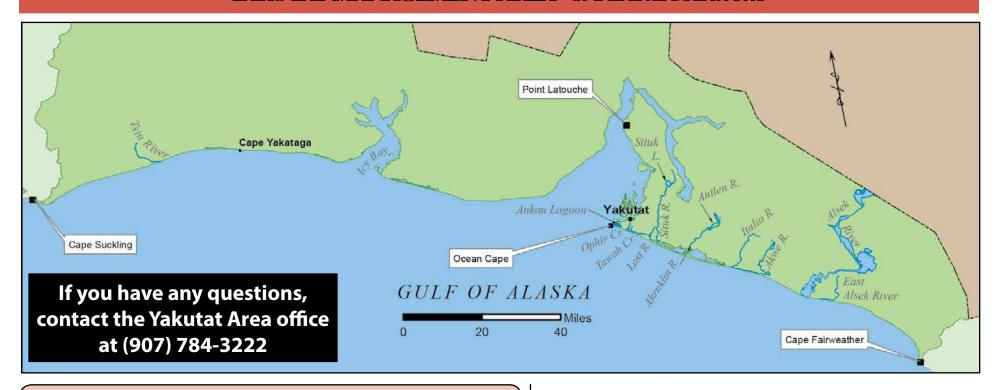
**PETERSBURG** & WRANGELL

PRINCE OF WALES ISLAND

Marx Creek 32

**KETCHIKAN** 

#### YAKUTAT MANAGEMENT AREA - SPECIAL REGULATIONS



#### **Special Regulations - Fresh Water**

The following regulations apply to all drainages crossed by the Yakutat road system and all streams draining into the Yakutat Bay between Ocean Cape and Point Latouche:

- Bait prohibited, only unbaited, artificial lures or flies may be used year-round.
- Coho salmon limits:
  - 16 inches or longer: 2 per day, 2 in possession.

#### **SITUK-AHRNKLIN ESTUARY**—all waters flowing into the Situk-Ahrnklin Estuary:

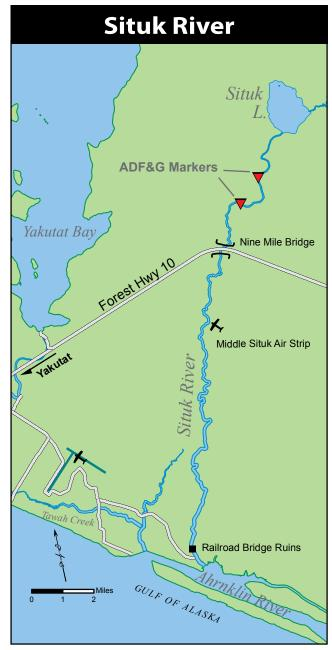
- Sockeye salmon limits:
  - 16 inches or longer: 3 per day, 6 in possession

#### **ANTLEN RIVER DRAINAGE** (including Pike Lakes)–upstream of the Forest Highway 10:

• Northern pike retention prohibited. Any northern pike caught must be released immediately.

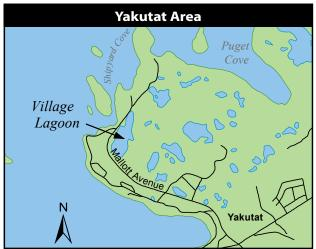
#### **LOST RIVER DRAINAGE** (unless specified below):

- Bait prohibited, only unbaited, artificial lures or flies may be used year-round.
- Coho salmon limits:
  - 16 inches or longer: 2 per day, 2 in possession.
- **Lost River**—Upstream from the Lost River bridge:
  - The fishing season is open January 1–August 14.
- **Ophir Creek**—upstream from the Yakutat Airport highway Ophir Creek bridge:
  - Closed year-round to sport fishing.
- **Tawah Creek**—within 50 yards of the R.E.L.(Cannon Beach Road) bridge:
  - The fishing season is open October 1–June 15.



#### **SITUK RIVER DRAINAGE** (unless specified below):

- Single-hooks only allowed. Up to two single-hooks may be used.
- Bait prohibited, only unbaited, artificial lures or flies may be used year-round.
- Coho salmon limits:
  - 16 inches or longer: 2 per day, 2 in possession.
- Situk River from its mouth to the railroad bridge ruins:
  - The fishing season is open October 15–June 14, except anglers 60 years of age or older may fish this section of river year-round.
- Upstream from the Middle Situk air strip:
  - The fishing season for king salmon is September 1–June 30.
- Upstream from the ADF&G Markers located 2 miles upstream from the Situk River Nine Mile Bridge to ADF&G markers 2 miles downstream from Situk Lake:
  - The fishing season is open May 16–April 14.



#### **Special Regulations -** *Salt Water*

#### YAKUTAT MANAGEMENT AREA:



All waters between the longitude of Cape Suckling (144° W Long.), and a line projected SW (225°) seaward from the westernmost tip of Cape Fairweather (58° 47.89' N. Lat. and 137° 56.68' W. Long).

• Closed to Sport Fishing for Dungeness Crab.

#### YAKUTAT AREA LINGCOD REGULATIONS:

- Season: May 16–November 30.
  - Alaska Residents:
    - 1 per day, 2 in possession, no size limit.
  - Nonresidents:
    - 1 per day, 1 in possession (refer to size limit).
    - <u>Size limit:</u> 35 inch minimum to 50 inches in length, or 55 inches or greater in length.
    - Nonresident annual limit of 2 fish, of which, only one may be 55 inches or greater.

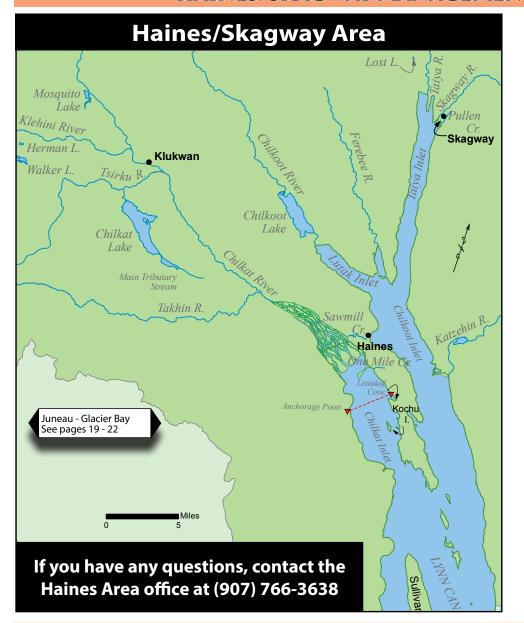
#### **ANKAU LAGOON:**

- Coho salmon limits:
  - 16 inches or longer: 2 per day, 2 in possession.
- All salt waters of Ankau Lagoon—east of a line from Smokehouse Pt. north to the mainland:
  - The fishing season is open October 1–August 14.

#### **VILLAGE LAGOON:**

- Coho salmon limits:
  - 16 inches or longer: 2 per day, 2 in possession.

#### HAINES/SKAGWAY MANAGEMENT AREA - SPECIAL REGULATIONS





#### Fresh Water Special Regulations - Haines/Skagway

#### **CHILKAT RIVER DRAINAGE** (unless specified below):

- Bait is allowed year-round.
- Coho salmon limits: 16 inches or longer: 3 per day, 6 in possession.

#### Mosquito Lake:

- Bait prohibited, only unbaited, artificial lures or flies may be used year-round.
- Cutthroat and rainbow trout limits (in combination): 2 per day, 2 in possession, 14 inch minimum and 22 inch maximum size limit.
- Mosquito Lake inlet and outlet streams down to the confluence with Chilkat River:
  - Bait allowed September 15-November 15.

#### Chilkat Lake:

- · Bait prohibited, only unbaited, artificial lures or flies may be used year-round.
- Cutthroat and rainbow trout limits (in combination): 2 per day, 2 in possession, 14 inch minimum and 22 inch maximum size limit.
- Chilkat Lake inlet and outlet streams down to the confluence with the Tsirku River:
  - Bait allowed September 15–November 15.
- Chilkat Lake's tributary stream (located at the southeast end of the lake):
  - Bait allowed September 15–November 15.
  - Fishing season is open July 1–March 31.

...continued

#### HAINES/SKAGWAY MANAGEMENT AREA - SPECIAL REGULATIONS

#### **CHILKOOT RIVER DRAINAGE:**

- Chilkoot Lake inlet streams—including upper Chilkoot River:
  - Closed to salmon fishing. All salmon caught must be released immediately.
  - The use of bait is allowed year-round.
  - Dolly Varden limits: 4 per day, 4 in possession, no size limit.
- Chilkoot Lake and Chilkoot River below lake:
  - The use of bait is allowed year-round.
  - Chum, pink, and sockeye salmon limits:
    - 16 inches or longer: 6 of each species per day, 6 of each species in possession.
  - Coho salmon limits:
    - 16 inches or longer: 2 per day, 2 in possession,
  - Dolly Varden limits: 4 per day, 4 in possession, no size limit.

#### **HERMAN LAKE:**

The use of bait is allowed year-round.

#### **ONE MILE CREEK** (Mud Bay Road):

• Fishing season is open July 1–March 31.

#### **SAWMILL CREEK** and its tributaries:

• Fishing season is open July 1–March 31.

#### **WALKER LAKE:**

The use of bait is allowed year-round.

#### **Salt Water Special Regulations**

- Haines/Skagway

**CHILKAT INLET**—in all salt waters north of a line from an ADF&G marker 1 mile south of Anchorage Point to an ADF&G marker directly north of the Letnikof Cove boat ramp:

- Closed to king salmon fishing April 15-July 15.
   Any king salmon caught from April 15-July 15 must be released immediately.
- Please check with the nearest ADF&G office for current regulations. Phone numbers listed on the back of this publication.

#### **Fresh Water Special Regulations**

- Skagway Area

#### **LOST LAKE:**

- The use of bait is allowed year-round.
- Rainbow trout limits: 2 per day 2 in possession, 9 inches or longer.

#### **PULLEN CREEK** (above Second Ave.):

• Fishing season is open December 1–September 14.

### **TAIYA INLET DRAINAGES**—all waters flowing into Taiya Inlet including lakes:

• The use of bait is allowed year-round.



#### JUNEAU/GLACIER BAY MANAGEMENT AREA - SPECIAL REGULATIONS

#### **Fresh Water Special Regulations**

- Juneau Area

#### **ANNEX LAKE** (see map on page 20):

- The use of bait is allowed year-round.
- Cutthroat and rainbow trout limits (in combination):
   2 per day, 2 in possession, 14 inch minimum and
   22 inch maximum.

#### **ANTLER LAKE** (see map on page 21):

- The use of bait is allowed year-round.
- Cutthroat and rainbow trout limits (in combination):
   2 per day, 2 in possession, 14 inch minimum and
   22 inch maximum.

#### **DISTIN LAKE** (Admiralty Island):

- Bait prohibited, only unbaited, artificial lures or flies may be used year-round.
- Cutthroat trout limits: 1 per day, 1 in possession, 25 inch minimum.

#### **DOROTHY LAKE** (see map on page 20):

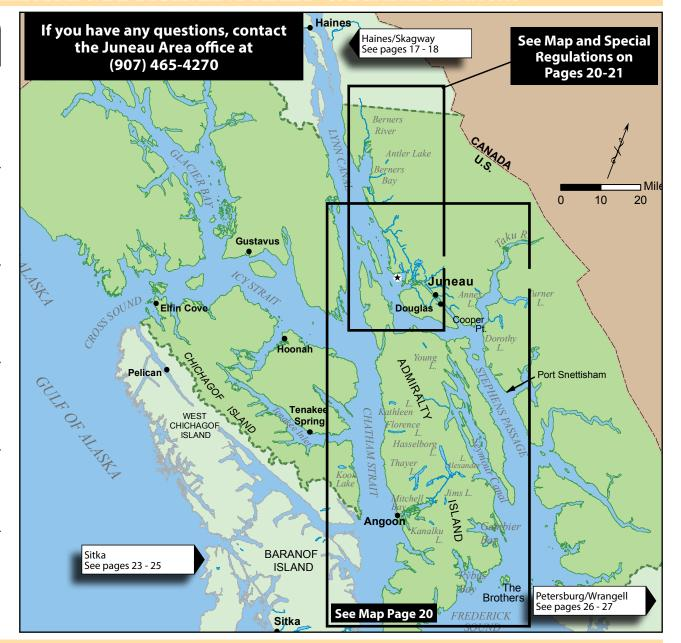
- The use of bait is allowed year-round.
- Cutthroat trout limits: 2 per day, 2 in possession, 14 inch minimum and 22 inch maximum.

#### **FLORENCE LAKE** (Admiralty Island):

- The use of bait is allowed year-round.
- Cutthroat and rainbow trout limits (in combination): 5 per day, 10 in possession, no size limit.

#### **HASSELBORG LAKE** (Admiralty Island):

- Bait prohibited, only unbaited, artificial lures or flies may be used year-round.
- Cutthroat trout limits: 1 per day, 1 in possession, 25 inch minimum.



#### JUNEAU/GLACIER BAY MANAGEMENT AREA - SPECIAL REGULATIONS

#### **Fresh Water Special Regulations** - Juneau Area (continued)

#### **JIMS LAKE** (Admiralty Island):

- Bait prohibited, only unbaited, artificial lures or flies may be used year-round.
- Cutthroat trout limits: 1 per day, 1 in possession, 25 inch minimum.

#### **KOOK LAKE** (Chichagof Island):

- · Bait prohibited, only unbaited, artificial lures or flies may be used year-round.
- Cutthroat and rainbow trout limits (in combination): 2 per day, 2 in possession, 14 inch minimum and
   22 inch maximum.

#### **LAKE ALEXANDER** (Admiralty Island):

- Bait prohibited, only unbaited, artificial lures or flies may be used year-round.
- Cutthroat and rainbow trout limits (in combination): 2 per day, 2 in possession, 14 inch minimum and 22 inch maximum.

#### **LAKE GUERIN** (Admiralty Island):

- Bait prohibited, only unbaited, artificial lures or flies may be used year-round.
- Cutthroat trout limits: 1 per day, 1 in possession, 25 inch minimum.

#### **SHELTER LAKE** (see map on page 21):

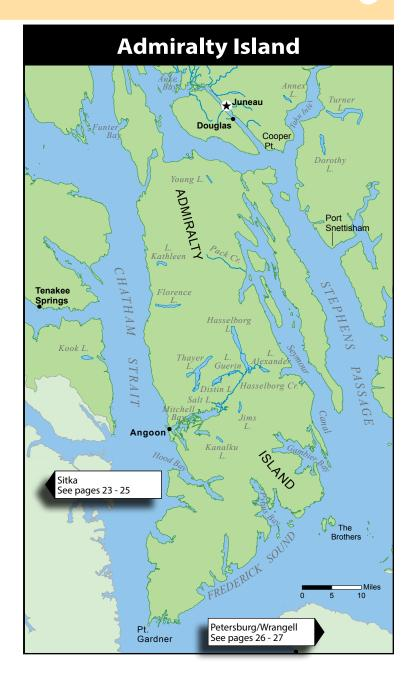
- Bait prohibited, only unbaited, artificial lures or flies may be used year-round.
- Cutthroat and rainbow trout limits (in combination): 2 per day, 2 in possession, 9 inch minimum.

#### **TURNER LAKE** (see map at right):

- Bait prohibited, only unbaited, artificial lures or flies may be used year-round.
- Cutthroat trout retention prohibited. All cutthroat trout caught must be released immediately.

#### **YOUNG LAKE** (Admiralty Island):

- Bait prohibited, only unbaited, artificial lures or flies may be used year-round.
- Cutthroat and rainbow trout limits (in combination): 2 per day, 2 in possession, 14 inch minimum and 22 inch maximum.



Juneau Area - Road System

#### **ALL JUNEAU AREA ROAD SYSTEM DRAINAGES:**

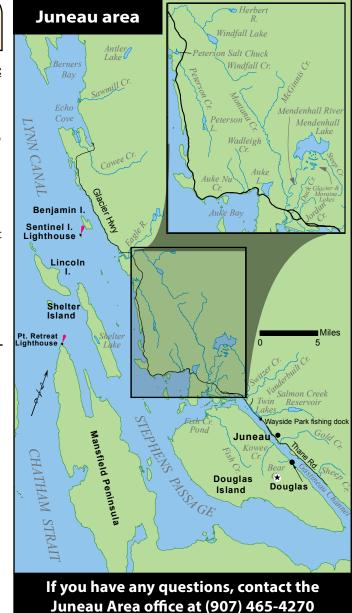
- Unless otherwise specified in this section, the following regulations apply to all drainages crossed by the Juneau road system.
  - King salmon limits: 4 per day 4 in possession, no size limit. Annual limit does not apply.
  - Coho salmon limits:
    - 16 inches or longer: 2 per day, 2 in possession.
  - Sockeye salmon limits:
    - 16 inches or longer: 1 per day, 1 in possession.
  - Cutthroat and rainbow trout limits (in combination): 2 per day, 2 in possession, 14 inch minimum and 22 inch maximum.
  - Dolly Varden limits: 2 per day, 2 in possession, no size limit.
  - Steelhead: Catch and release fishing only; all steelhead caught must be released immediately.

#### **AUKE LAKE DRAINAGE:**

- Auke Lake drainage downstream of Glacier Highway to ADF&G stream mouth markers:
  - Closed to sport fishing.

Note: ADF&G stream mouth markers are located 300 feet downstream of the Auke Creek weir.

- Auke Lake drainage upstream of Glacier Hwy. (including Auke Lake and its inlet streams and Auke Creek):
  - Closed to sockeye salmon and Dolly Varden fishing. All sockeye salmon and Dolly Varden caught must be released immediately.
  - Bait prohibited, only unbaited, artificial lures or flies may be used year-round.
  - See drainages crossed by the Juneau road system above for salmon and trout limits.



**AUKE CREEK MOUTH**—All waters within a 200-yard radius that extends seaward of the ADF&G stream mouth markers:

- Snagging or attempting to snag is prohibited.
   Any fish hooked elsewhere than its mouth must be released immediately.
- Closed to sockeye salmon fishing. All sockeye salmon caught must be released immediately.
- Auke Bay: See saltwater exceptions on page 22.

#### **AUKE NU DRAINAGE:**

 Closed to salmon fishing. All salmon caught must be released immediately.

#### **BEAR CREEK** (Douglas Island):

Closed to sport fishing.

#### **COWEE CREEK:**

- Bait prohibited, only unbaited, artificial lures or flies may be used year-round, except:
  - Anglers under 16 years of age may use bait from September 15 through November 15.

#### **DUCK CREEK:**

Closed to sport fishing.

#### **FISH CREEK POND ONLY:**

- June 1–August 31:
  - Use of bait, weighted hooks and lures, multiple (treble) hooks with a gap between point and shank larger than ½ inch are allowed.
  - King salmon limits:
    - 4 per day, 4 in possession, no size limit. Nonresident annual limit does not apply.
    - King salmon hooked elsewhere than in the mouth (snagged) may be retained.

#### **GLACIER LAKE:**

 Bait prohibited, only unbaited, artificial lures or flies may be used year-round.

#### JUNEAU/GLACIER BAY MANAGEMENT AREA - SPECIAL REGULATIONS

#### **Fresh Water Special Regulations -**

Juneau Area - Road System (continued)

**HERBERT RIVER:** See Windfall Lake drainage.

#### JORDAN CREEK:

Closed to sport fishing.

#### **KOWEE CREEK** (Douglas Island):

 Closed to salmon fishing. All salmon caught must be released immediately.

#### **MCGINNIS CREEK:**

 Bait prohibited, only unbaited, artificial lures or flies may be used year-round.

#### **MENDENHALL LAKE:**

- Closed to Dolly Varden fishing. All Dolly Varden caught must be released immediately.
- Bait prohibited, only unbaited, artificial lures or flies may be used year-round.

#### **MONTANA CREEK:**

 Bait prohibited, only unbaited, artificial lures or flies may be used year-round.

#### **MORAINE LAKE:**

 Bait prohibited, only unbaited, artificial lures or flies may be used year-round.

#### **PETERSON CREEK SALT CHUCK (Salt Lake):**

• Bait prohibited, only unbaited, artificial lures or flies may be used year-round.

#### **SALMON CREEK RESERVOIR:**

• The use of bait is allowed year-round.

#### **STEEP CREEK:**

Closed to sport fishing.

#### **SWITZER CREEK:**

Closed to sport fishing.

#### **TWIN LAKES:**

- The use of bait is allowed year-round.
- Chum, coho, king, pink, and sockeye salmon limits (in combination): 16 inches or less: 10 per day, 10 in possession.
- Cutthroat and rainbow trout limits (in combination):
   5 per day, 5 in possession, no size limit.

#### **VANDERBILT CREEK:**

Closed to sport fishing.

#### **WAYDELICH CREEK** (Wadleigh Creek):

• Closed to salmon fishing. All salmon caught must be released immediately.

#### **WINDFALL LAKE DRAINAGE:**

- **Herbert River**—in the section of Herbert River within 100 yards of its confluence with Windfall Creek:
  - Windfall Creek regulations listed below apply.
- Windfall Creek—from the outlet of Windfall Lake to the confluence of Herbert River:
  - Closed to sport fishing, June 1–July 31, except;
  - Sport fishing is allowed during the month of June on Wednesdays and Saturdays.
  - During these days, the **Sockeye salmon limit** is 1 per day, 1 in possession, 16 inches or longer.
- Windfall Lake and all inlet streams:
  - Bait prohibited, only unbaited, artificial lures and flies may be used year-round.
  - Sockeye salmon retention prohibited. All sockeye salmon caught must be released immediately.

#### **Salt Water Special Regulations -**

Juneau Area - Road System

#### **ALL SALT WATERS ADJACENT TO THE JUNEAU**

**ROAD SYSTEM**—all salt waters adjacent to the Juneau City and Borough road system to a line ¼ mile offshore:

- Cutthroat and rainbow trout limits (in combination):
   2 per day, 2 in possession, 14 inch minimum and 22 inch maximum size limit.
- Dolly Varden limits: 2 per day, 2 in possession, no size limit.

**AUKE BAY**—in all waters of Auke Bay east of a line from Waydelich (Wadleigh) Creek to an ADF&G marker located ¼ mile south of the mouth of Auke Creek:

- Closed to sockeye salmon fishing. All sockeye salmon caught must be released immediately.
- Closed to Dolly Varden fishing April 1–May 31.
   All Dolly Varden caught from April 1-May 31 must be released immediately.

**GASTINEAU CHANNEL**—Wayside Park fishing dock in the waters of Gastineau Channel within 150 feet of the City and Borough of Juneau's Gastineau Channel Wayside Park fishing dock located near the Macaulay Salmon Hatchery:

 Snagging or attempting to snag is prohibited; a fish hooked anywhere other than in the mouth must be released immediately.

**SALT LAKE** (See map on page 20)—at the head of Mitchell Bay on Admiralty Island:

- Coho salmon limits:
  - 16 inches or longer: 6 per day, 6 in possession.

Sitka Area

#### **BARANOF LAKE:**

- Bait prohibited, only unbaited, artificial lures or flies may be used year-round.
- Cutthroat and rainbow trout limits (in combination):
   2 per day, 2 in possession, 14 inch minimum
   and 22 inch maximum.

#### **BEAVER LAKE:**

• The use of bait is allowed year-round.

#### **BUCK LAKE:**

- Bait prohibited, only unbaited, artificial lures or flies may be used year-round.
- Cutthroat and rainbow trout limits (in combination):
   2 per day, 2 in possession, 9 inch minimum and
   22 inch maximum.

#### **DEEP LAKE:**

• The use of bait is allowed year-round.

#### **GREEN LAKE:**

The use of bait is allowed year-round.

#### **HEART LAKE:**

• The use of bait is allowed year-round.

#### **INDIAN RIVER:**

- Upstream of the Sawmill Creek Bridge:
  - Closed to chum, coho, and sockeye salmon fishing. All chum, coho, and sockeye salmon caught must be released immediately.
  - Pink salmon limits:
    - 16 inches or longer: 6 per day, 12 in possession.
- King salmon limits: See Sitka Sound
   Special Use Area-tributaries on page 25.

#### **INDIAN RIVER:**

- Downstream of the Sawmill Creek Bridge:
  - Closed to chum, coho, pink, and sockeye salmon fishing. All chum, coho, pink, and sockeye salmon caught must be released immediately.
  - King salmon limits: See Sitka Sound Special Use Area-tributaries on page 25.

#### **LAKE 436:**

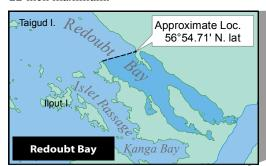
- Bait prohibited, only unbaited, artificial lures or flies may be used year-round.
- Cutthroat and rainbow trout limits (in combination):
   2 per day, 2 in possession, 9 inch minimum and
   22 inch maximum.

#### **LAKE EVA:**

- Bait prohibited, only unbaited, artificial lures or flies may be used year-round.
- Cutthroat and rainbow trout limits (in combination):
   2 per day, 2 in possession, 14 inch minimum and
   22 inch maximum.

#### **LITTLE LAKE EVA:**

- Bait prohibited, only unbaited, artificial lures or flies may be used year-round.
- Cutthroat and rainbow trout limits (in combination):
   2 per day, 2 in possession, 14 inch minimum and
   22 inch maximum.



### **Baranof Island** If you have any questions, contact the Sitka Area office at (907) 747-5355 Springs Cape Georgiana Pt. Kruzof Kruzof Sitka Pt Sitka Sound Biorka I. **CSEO** Port Banks Alexander

Sitka Area (continued)

#### **LONG LAKE:**

The use of bait is allowed year-round.

**PORT BANKS CREEK**—outlet stream of Plotnikof Lake (fall steelhead drainage):

- Bait prohibited, only unbaited, artificial lures or flies may be used year-round.
- Steelhead: Catch and release fishing only, all steelhead caught must be released immediately.

#### **REDOUBT LAKE DRAINAGE:**

- Sockeye salmon limits:
  - 16 inches or longer: 4 per day, 4 in possession.
- Redoubt Bay (See Sitka Area Saltwater Special Regulations).

#### **SALMON LAKE:**

- Bait prohibited, only unbaited, artificial lures or flies may be used year-round.
- Cutthroat and rainbow trout limits (in combination):
   2 per day, 2 in possession, 14 inch minimum and 22 inch maximum.

**SITKA SOUND SPECIAL USE AREA**—tributaries (map on page 25) in the freshwater drainages that drain into the Sitka Sound Special Use Area:

- King salmon limits:
  - 10 per day, 10 in possession, no size limit.
  - Nonresident annual limit does not apply.

#### **SITKOH LAKE:**

- Bait prohibited, only unbaited, artificial lures or flies may be used year-round.
- Cutthroat and rainbow trout limits (in combination): 2 per day, 2 in possession, 14 inch minimum and 22 inch maximum.

#### **STARRIGAVAN CREEK:**

- Closed to chum, coho, and sockeye salmon fishing. All chum, coho, and sockeye salmon caught must be released immediately.
- Pink salmon limits:
  - 16 inches or longer: 6 per day, 12 in possession.
- King salmon limits:
  - See Sitka Sound Special Use Area-tributaries.

#### **SUKOI LAKE:**

- Bait prohibited, only unbaited, artificial lures or flies may be used year-round.
- Cutthroat and rainbow trout limits (in combination):
   2 per day, 2 in possession, 9 inch minimum and 22 inch maximum size limit.

#### **THIMBLEBERRY LAKE:**

The use of bait is allowed year-round.

#### **WRINKLENECK CREEK**—main inlet to Swan Lake:

Closed to sport fishing.

### **Salt Water Special Regulations** - Sitka Area

Sitka Pelagic Rockfish Special Area – all the waters of Central Southeast Outside Section (CSEO map on page 23):

Nonresidents Pelagic Rockfish: 3 per day, 6 in possession - no size limit.

**BEAR COVE** (in Silver Bay)—in all waters east of a line between the ADF&G markers in Bear Cove:

• **Closed to snagging.** Any fish hooked elsewhere than in its mouth must be released immediately.

**CAPE EDGECUMBE** (The Pinnacles)—in the waters off Cape Edgecumbe enclosed by a box defined as 56°55.5′N. lat. and 56°57 N.lat. and 135°57′W. long. (see map on page 25):

- Closed to halibut and bottomfish fishing, including lingcod and all rockfish. All halibut and bottomfish caught must be released immediately.
- Vessels with halibut on board may not be anchored.

**MIST COVE**—in all waters west of a line between the ADF&G markers:

Closed to sport fishing.

**KASNYKU BAY**—in all waters west of a line between the ADF&G markers:

Closed to sport fishing.

**REDOUBT BAY**—South of the latitude of 56° 54.71′N. (see map on page 25):

- Closed to snagging, June 1–August 30; by nonresident anglers; any fish hooked elsewhere than in its mouth must be released immediately.
- Closed to snagging, June 1–July 15, by resident sport anglers; any fish hooked elsewhere than in its mouth must be released immediately.
- Sockeye salmon limits: 4 per day, 4 in possession.

### **Salt Water Special Regulations** - *Sitka Area (continued)*

SITKA SOUND SPECIAL USE AREA – In the area of Sitka Sound enclosed on the north by lines from Kruzof Island at 57° 20.50' N. lat., 135° 45.17' W. long. to Chichagof Island at 57° 22.05' N. lat., 135° 43' W. long., and from Chichagof Island at 57° 22.58' N. lat., 135° 41.30' W. long. to Baranof Island at 57° 22.28' N. lat., 135° 40.95' W. long., and on the south and west by a line running from the southernmost tip of Sitka Point at 56° 59.38' N. lat., 135° 49.57' W. long. to Hanus Point at 56° 51.92' N. lat., 135° 30.50' W. long. to the green day marker in Dorothy Narrows to Baranof Island at 56° 49.28' N. lat., 135° 22.60' W. long; the

• See Sitka Sound Special Use Area-tributaries in freshwater exceptions on page 24.

following regulations apply(see map):

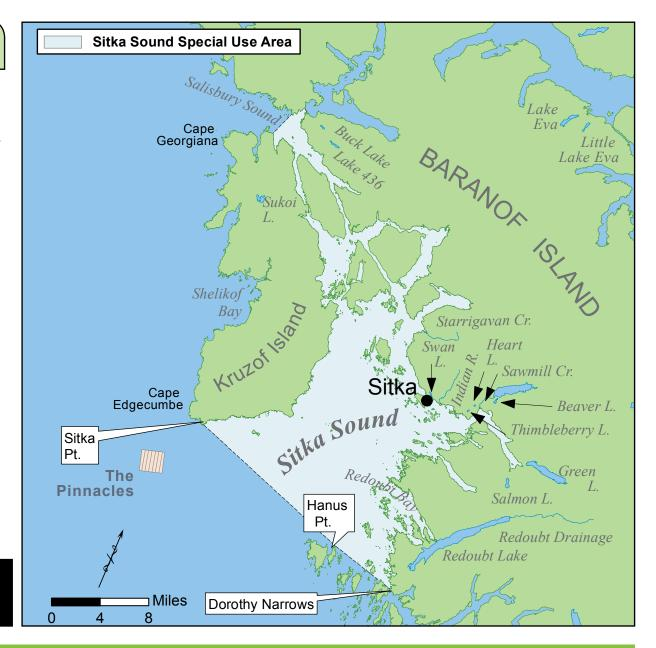
#### **SHELLFISH:**

- **Closed to sport fishing for shrimp.** The personal use shrimp fishery is open. See page 35 for more information.
- Closed to the retention of razor clams. All razor clams caught must be released immediately.

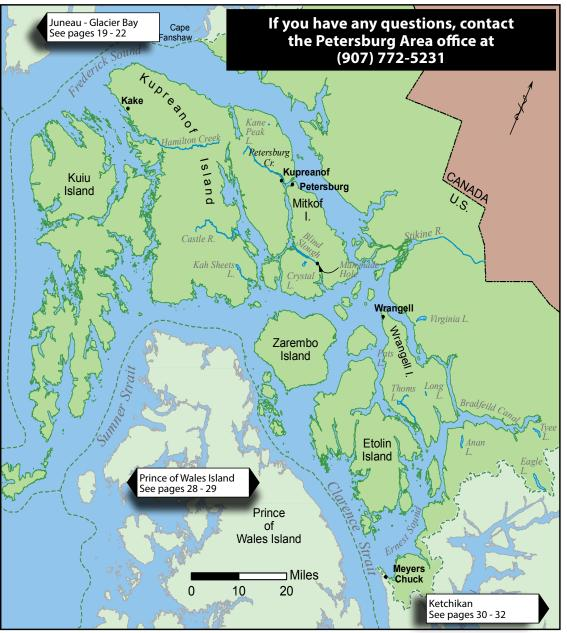
#### **HALIBUT:**

• Closed to the retention of halibut by chartered anglers, June 1-August 31.

If you have any questions, contact the Sitka Area office at (907)-747-5355



#### PETERSBURG/WRANGELL MANAGEMENT AREA - SPECIAL REGULATIONS



#### Fresh Water Special Regulations - Petersburg Area

**BLIND SLOUGH**—upstream of a line between Blind Point and Anchor Point (see map next page):

- Closed to snagging, any fish hooked elsewhere than its mouth must be released immediately.
- Only unbaited, artificial lures or flies may be used from November 16–May 31.
- King salmon limits:
  - 28 inches or greater in length: 2 per day, 2 in possession.
  - Less that 28 inches in length: 2 per day, 2 in possession.
  - A king salmon 28 inches or greater in length harvested by a nonresident counts towards their annual limit and must be recorded on their harvest record.
  - These regulations remain in place except when modified by emergency order.

**BLIND SLOUGH TRIBUTARIES** including Manmade Hole (see map next page):

• Closed to salmon fishing. All salmon caught must be released immediately.

#### **CASTLE RIVER:**

- Bait prohibited, only unbaited, artificial lures or flies may be used year-round.
- Steelhead: Catch and release fishing only, all steelhead caught must be released immediately.

#### **CRYSTAL LAKE:**

The use of bait is allowed year-round.

#### **HAMILTON CREEK:**

- Bait prohibited, only unbaited, artificial lures or flies may be used year-round.
- Steelhead: Catch and release fishing only, all steelhead caught must be released immediately.

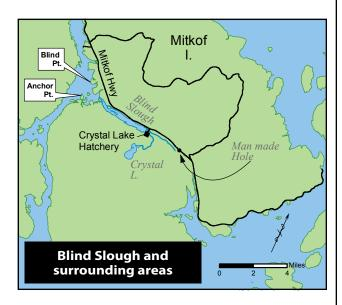
Petersburg Area (continued)


#### **KAH SHEETS LAKE:**

- Bait prohibited, only unbaited, artificial lures or flies may be used year-round.
- Cutthroat and rainbow trout limits (in combination):
   2 per day, 2 in possession, 14 inch minimum and 22 inch maximum size limit.

#### **KANE PEAK LAKE:**

• The use of bait is allowed year-round.





### Fresh Water Special Regulations -

Wrangell Area

#### **ANAN LAKE:**

- Bait prohibited, only unbaited, artificial lures or flies may be used year-round.
- Cutthroat and rainbow trout limits (in combination):
   2 per day, 2 in possession, 14 inch minimum and 22 inch maximum size limit.

#### **EAGLE LAKE:**

- Bait prohibited, only unbaited, artificial lures or flies may be used year-round.
- Cutthroat trout limits: 1 per day, 1 in possession, 25 inch minimum size limit.

#### **LONG LAKE:**

- Bait prohibited, only unbaited, artificial lures or flies may be used year-round.
- Cutthroat and rainbow trout limits (in combination):
   2 per day, 2 in possession, 9 inch minimum and 22 inch maximum size limit.

#### **PATS LAKE:**

- During the 3rd and 4th Saturday and Sunday of June, the following regulations apply:
  - Bait may be used only by anglers under the age of 16.
  - Cutthroat trout limits for anglers under the age of 16 only: 2 per day, 2 in possession, no size limit.

#### **THOMS LAKE:**

- Bait prohibited, only unbaited, artificial lures or flies may be used year-round.
- Cutthroat and rainbow trout limits (in combination):
   2 per day, 2 in possession, 14 inch minimum and 22 inch maximum size limit.

#### **TYEE LAKE:**

• The use of bait is allowed year-round.

#### **VIRGINIA LAKE:**

- Bait prohibited, only unbaited, artificial lures or flies may be used year-round.
- Cutthroat and rainbow trout limits (in combination): 2 per day, 2 in possession, 14 inch minimum and 22 inch maximum size limit.





contact the Craig Area office at

(907) 826-2498

#### **Fresh Water Special Regulations -**

Prince of Wales Island Area

#### **108 CREEK:**

- Bait prohibited, only unbaited, artificial lures or flies may be used year-round.
- Steelhead: Catch and release fishing only, all steelhead caught must be released immediately.

#### **CONTROL LAKE DRAINAGE:**

- Bait prohibited, only unbaited, artificial lures or flies may be used year-round.
- Cutthroat and rainbow trout limits (in combination): 2 per day, 2 in possession, 14 inch minimum and 22 inch maximum size limit.
- Steelhead: Catch and release fishing only, all steelhead caught must be released immediately.

#### **DOG SALMON CREEK:**

- Bait prohibited, only unbaited, artificial lures or flies may be used year-round.
- Steelhead: Catch and release fishing only, all steelhead caught must be released immediately.

#### **EAGLE CREEK:**

- Bait prohibited, only unbaited, artificial lures or flies may be used year-round.
- Steelhead: Catch and release fishing only, all steelhead caught must be released immediately.

#### **HATCHERY CREEK:**

- Closed to Sport fishing, from June 1- July 31, 100 feet upstream of the upper falls to 100 feet downstream of the lower falls.
- Only unbaited, artificial lures or flies may be used year-round.
- Sockeye salmon limit:
  - 16 inches or longer: 3 per day, 6 in possession.
- Cutthroat and rainbow trout limits (in combination): 2 per day, 2 in possession, 14 inch minimum and 22 inch maximum size limit.

#### **HUNTER BAY CREEK:**

- Bait prohibited, only unbaited, artificial lures or flies may be used year-round.
- Steelhead: Catch and release fishing only, all steelhead caught must be released immediately.

### **KARTA RIVER DRAINAGE**—including Karta Lake and Salmon Lake:

- Bait prohibited year-round.
- Only one unbaited, single-hook, artificial lure or fly may be used year-round.
- Cutthroat and rainbow trout limits (in combination):
  - 2 per day, 2 in possession, 14 inch minimum and 22 inch maximum size limit.
- Steelhead: Catch and release fishing only, all steelhead caught must be released immediately.

#### **KEGAN LAKE:**

- Bait prohibited, only unbaited, artificial lures or flies may be used year-round.
- Cutthroat and rainbow trout limits (in combination): 2 per day, 2 in possession, 14 inch minimum and 22 inch maximum size limit.

#### **KLAKAS CREEK:**

- Bait prohibited, only unbaited, artificial lures or flies may be used year-round.
- Steelhead: Catch and release fishing only, all steelhead caught must be released immediately.

#### **KLAWOCK RIVER DRAINAGE:**

- Cutthroat and rainbow trout limits (in combination):
   2 per day, 2 in possession, 14 inch minimum and 22 inch maximum size limit.
- Klawock River drainage upstream of the Klawock River Bridge:
  - Closed to sockeye salmon fishing. All sockeye caught must be released immediately.
- Klawock River upstream from department markers:
  - Bait prohibited, only unbaited, artificial lures or flies may be used year-round.
- Klawock River downstream of department markers (below Klawock weir):
  - Bait is allowed from September 15 through October 15.

...continued

Prince of Wales Island Area (cont.)

#### **LUCK LAKE**—including Eagle Creek:

- Bait prohibited, only unbaited, artificial lures or flies may be used year-round.
- Steelhead: Catch and release fishing only, all steelhead caught must be released immediately.

**MARGE LAKE:** The use of bait is allowed year-round.

**MELLEN LAKE:** The use of bait is allowed year-round.

#### **NONAME LAKE:**

- Bait prohibited, only unbaited, artificial lures or flies may be used year-round.
- Cutthroat and rainbow trout limits (in combination): 2 per day, 2 in possession, 9 inch minimum size limit.

#### **OLD FRANKS CREEK:**

- Bait prohibited, only unbaited, artificial lures or flies may be used year-round.
- Steelhead: Catch and release fishing only, all steelhead caught must be released immediately.

#### **RED BAY LAKE:**

- Bait prohibited, only unbaited, artificial lures or flies may be used year-round.
- Cutthroat and rainbow trout limits (in combination):
   2 per day, 2 in possession, 14 inch minimum and 22 inch maximum size limit.

#### **SALMON BAY LAKE DRAINAGE:**

- Bait prohibited, only unbaited, artificial lures or flies may be used year-round.
- Steelhead: Catch and release fishing only, all steelhead caught must be released immediately.
- Salmon Bay Lake:
  - Cutthroat and rainbow trout limits (in combination): 2 per day, 2 in possession, 14 inch minimum and 22 inch maximum size limit.

**SALMON LAKE:** See Karta River drainage.

#### **SARKAR RIVER DRAINAGE:**

- Bait prohibited, only unbaited, artificial lures or flies may be used year-round.
- Steelhead: Catch and release fishing only, all steelhead caught must be released immediately.

#### Sarkar Lake:

• Cutthroat and rainbow trout limits (in combination): 2 per day, 2 in possession, 14 inch minimum and 22 inch maximum size limit.

**SHINAKU LAKE:** The use of bait is allowed year-round.

#### **STANEY CREEK:**

- Bait prohibited, only unbaited, artificial lures or flies may be used year-round.
- Steelhead: Catch and release fishing only, all steelhead caught must be released immediately.

**SUMMIT LAKE:** The use of bait is allowed year-round.

### **SWEETWATER LAKE DRAINAGE**—including Log Jam Drainage:

- Only unbaited, artificial lures or flies may be used year-round.
- Sockeye salmon limit:
  - 16 inches or longer: 3 per day, 6 in possession.
- Cutthroat and rainbow trout limits (in combination): 2 per day, 2 in possession, 14 inch minimum and 22 inch maximum size limit.

### **THORNE RIVER DRAINAGE**—including Control Lake drainage:

- Bait prohibited, only unbaited, artificial lures or flies may be used year-round.
- Cutthroat and rainbow trout limits (in combination):
   2 per day, 2 in possession, 14 inch minimum and 22 inch maximum size limit.
- Steelhead: Catch and release fishing only, all steelhead caught must be released immediately.

#### **Salt Water Special Regulations -**

Prince of Wales Island Area

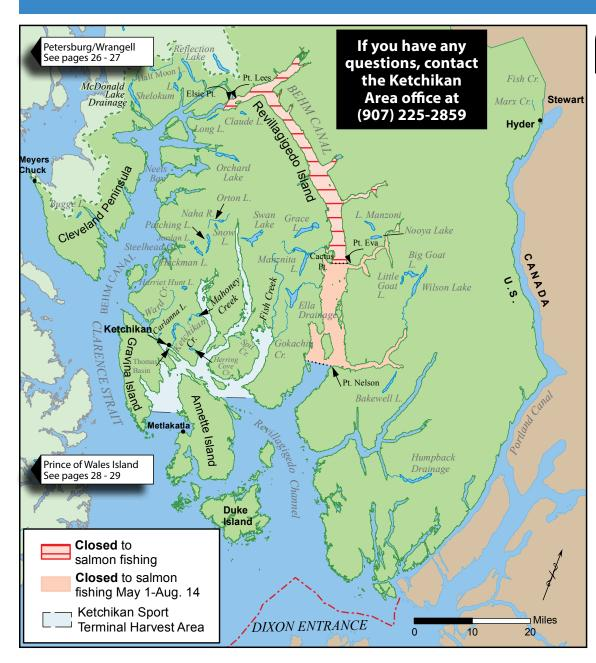
**KLAWOCK HARBOR**—in all waters of Klawock Harbor south of the line from the Klawock blinker light to the Klawock cannery dock:

- Closed to sockeye salmon fishing. Any sockeye salmon caught must be immediately released.
- Closed to snagging, any fish hooked elsewhere than in its mouth must be released immediately

**TWELVE-MILE ARM**—in the waters of Twelve-mile Arm West of a line from Prince of Wales Island at 55° 29.07'N. lat., 132° 37.60'W.long., to the northeastern most tip of Loy Island at 55° 29.07'N.lat., 132° 36.70'W. long., to the eastern most tip of Cat Island at 55 27.80'N. lat., 132° 39.08'W.long., to Prince of Wales Island at 55° 27.80'N. lat., 132° 40.93'W.long., including water nearest Hollis Anchorage:

• Closed to sport fishing for shrimp. All shrimp caught must be released immediately.





Ketchikan Area

#### **BAKEWELL LAKE:**

- Bait prohibited, only unbaited, artificial lures or flies may be used year-round.
- Cutthroat and rainbow trout limits (in combination): 2 per day, 2 in possession, 14 inch minimum and 22 inch maximum size limit.

**BIG GOAT LAKE:** The use of bait is allowed year-round.

**BUGGE LAKE:** The use of bait is allowed year-round.

**CLAUDE LAKE:** The use of bait is allowed year-round.

#### **ELLA CREEK DRAINAGE**—including Ella Lake:

- Bait prohibited, only unbaited, artificial lures or flies may be used year-round.
- Steelhead: Catch and release fishing only, all steelhead caught must be released immediately.
- Ella Lake:
  - Cutthroat trout limits: 1 per day, 1 in possession, 25 inch minimum size limit.

#### **FISH CREEK:**

- Bait prohibited, only unbaited, artificial lures or flies may be used year-round.
- Steelhead: Catch and release fishing only, all steelhead caught must be released immediately.

#### **GOKACHIN (SEALEVEL) CREEK:**

- Bait prohibited, only unbaited, artificial lures or flies may be used year-round.
- Steelhead: Catch and release fishing only, all steelhead caught must be released immediately.

#### **GRACE LAKE:**

• The use of bait is allowed year-round.

#### **HALF-MOON LAKE:**

The use of bait is allowed year-round.

Ketchikan Area (continued)

### **HUMPBACK CREEK DRAINAGE**—including Humpback Lake:

• Doit prohibited only

- Bait prohibited, only unbaited, artificial lures or flies may be used year-round.
- Steelhead: Catch and release fishing only, all steelhead caught must be released immediately.
- Humpback Lake:
  - Cutthroat trout limits: 1 per day, 1 in possession, 25 inch minimum

**JORDAN LAKE:** See Naha River drainage.

**HECKMAN LAKE:** See Naha River drainage.

#### **LITTLE GOAT LAKE:**

The use of bait is allowed year-round.

#### **MAHONEY LAKE DRAINAGE** (Revillagigedo Island):

- Mahoney Creek:
  - Closed to salmon fishing. All salmon caught must be released immediately.
- Upper Mahoney Lake:
  - The use of bait is allowed year-round.
- Mahoney Lake:
  - The use of bait is allowed year-round.

#### **MANZANITA LAKE:**

- Bait prohibited, only unbaited, artificial lures or flies may be used year-round.
- Cutthroat trout limits: 1 per day, 1 in possession, 25 inch minimum.

#### **MANZONI LAKE:**

The use of bait is allowed year-round.

#### **MCDONALD LAKE DRAINAGE:**

- Bait prohibited, only unbaited, artificial lures or flies may be used year-round.
- Steelhead: Catch and release fishing only, all steelhead caught must be released immediately.
- McDonald Lake:
  - Cutthroat and rainbow trout limits (in combination): 2 per day, 2 in possession, 14 inch minimum and 22 maximum.

#### **MINNE LAKE:**

• The use of bait is allowed year-round.

### **NAHA RIVER DRAINAGE**—including Heckman, Jordan, and Patching lakes:

- Bait prohibited, only unbaited, artificial lures or flies may be used year-round.
- Steelhead: Catch and release fishing only, all steelhead caught must be released immediately.
- Heckman Lake:
  - Cutthroat and rainbow trout limits (in combination):
     2 per day, 2 in possession, 14 inch minimum and
     22 maximum.
- Jordan Lake:
  - Cutthroat and rainbow trout limits (in combination): 2 per day, 2 in possession, 14 inch minimum and 22 maximum.
- Patching Lake:
  - Cutthroat trout limits: 1 per day, 1 in possession, 25 inch minimum.

#### **NELLIE LAKE:**

• The use of bait is allowed year-round.

#### **NOOYA LAKE:**

The use of bait is allowed year-round.

#### **ORCHARD LAKE:**

- Bait prohibited, only unbaited, artificial lures or flies may be used year-round.
- Cutthroat trout limits: 1 per day, 1 in possession, 25 inch minimum.

#### **ORTON LAKE:**

• The use of bait is allowed year-round.

**PATCHING LAKE:** See Naha River drainage.

#### **REFLECTION LAKE:**

- Bait prohibited, only unbaited, artificial lures or flies may be used year-round.
- Cutthroat trout limits: 1 per day, 1 in possession, 25 inch minimum.
- Coho, chum, pink, and sockeye salmon limits (in combination):
  - 16 inches or longer: 2 daily, 2 in possession.

#### **SHELOKUM LAKE:**

• The use of bait is allowed year-round.

#### **SNOW LAKE:**

The use of bait is allowed year-round.

#### **SPIT CREEK:**

- Bait prohibited, only unbaited, artificial lures or flies may be used year-round.
- Steelhead: Catch and release fishing only, all steelhead caught must be released immediately.

#### **STEELHEAD CREEK:**

- Bait prohibited, only unbaited, artificial lures or flies may be used year-round.
- Steelhead: Catch and release fishing only, all steelhead caught must be released immediately.

#### **SWAN LAKE:**

The use of bait is allowed year-round.

#### **WILSON LAKE:**

- Bait prohibited, only unbaited, artificial lures or flies may be used year-round.
- Cutthroat trout limits: 1 per day, 1 in possession, 25 inch minimum.

Ketchikan Area Road System

**KETCHIKAN ROAD SYSTEM**—all drainages crossed by the Ketchikan City and Borough road system:

- Chum, coho, pink, and sockeye salmon limits (in combination):
  - 16 inches or longer: 2 per day, 2 in possession.
  - Less than 16 inches: 10 daily, 10 in possession.

#### **CARLANNA LAKE DRAINAGE:**

- Carlanna Creek:
  - Closed to sport fishing.
- **Carlanna Lake**—including inlet streams:
  - The use of bait is allowed year-round.
  - Cutthroat and rainbow trout limits (in combination): 5 per day, 5 in possession, no size limit.

#### **CITY PARK PONDS** (near Ketchikan Creek):

- The fishing season is open the first Saturday in June through August 31.
- The use of bait is allowed year-round.
- Rainbow trout, coho salmon, and king salmon limits (in combination): 5 per day, 5 in possession, no size limit.

#### **HARRIET HUNT LAKE:**

- The use of bait is allowed year-round.
- Cutthroat and rainbow trout limits (in combination):
   5 per day, 5 in possession, no size limit.

#### **HERRING COVE CREEK:**

- Upstream from the highway:
  - · Closed to fishing.
- From the highway downstream to ADF&G markers:
  - The fishing season is open August 10-December 31.
  - Coho, chum, pink, and sockeye salmon limits (in combination):
    - 16 inches or longer: 2 per day, 2 in possession.

#### **KETCHIKAN CREEK**—including Schoenbar Creek:

- The fishing season is open September 15–May 31.
- Bait prohibited, only unbaited, **single hook** artificial lures or flies may be used year-round.
- Steelhead limits: 1 per day, 2 in possession, 36-inch minimum size, 2 fish annual limit, harvest record required (see page 6).
- Coho, chum, pink, and sockeye salmon limits (in combination):
  - 16 inches or longer: 2 per day, 2 in possession.
- Note: See **Thomas Basin** in Saltwater exceptions if fishing at the mouth of Ketchikan Creek.

#### **Ketchikan Lake:**

• The use of bait is allowed year-round.

Schoenbar Creek: See Ketchikan Creek.

#### **WARD CREEK DRAINAGE:**

- Bait prohibited, only unbaited, single hook artificial lures or flies may be used year-round.
- Steelhead: Catch and release fishing only, all steelhead caught must be released immediately.
- Coho, chum, pink, and sockeye salmon limits (in combination):
  - 16 inches or longer: 2 per day, 2 in possession.

#### WHITMAN LAKE:

• The use of bait is allowed year-round.

#### **Salt Water Special Regulations -**

Ketchikan Area

#### **BEHM CANAL:**

- Northern Behm Canal and contiguous bays enclosed by a northern line from Point Lees to Elsie Point, which continues through the ADF&G markers at the longitude of the outlet of Long Lake and by a southern line from Point Eva to Cactus Point, (see map on page 30):
  - Closed to salmon fishing. All salmon caught must be released immediately.

- enclosed by a northern line from Point Eva to Cactus Point and by southern line at the latitude of Point Nelson (see map on page 30):
  - The fishing season for all species of salmon is open August 15-April 30.

#### **KETCHIKAN SPORT TERMINAL HARVEST AREA**—

waters of Nichols Pass north of the latitude of Driest Point, Revillagigedo Channel north of the latitude of Harbor Point, Tongass Narrows south of the latitude of the Lewis Reef Light (see map on page 30):

- From June 1–July 31 the following king salmon limits apply:
  - King salmon bag and possession limit is 6 fish, no size limit.
  - Nonresident annual king salmon limit does not apply.

**NAHA BAY AREA**—all waters east of a line from Indian Point to the northeastern most tip of Betton Island to Survey Point:

Closed to nonresident sport fishing for shrimp.
 All shrimp caught by nonresidents must be released immediately.

**NEETS BAY**—east of a line between ADF&G regulatory markers located approximately one mile from the head of the Bay:

• The fishing season for all species of salmon is open November 16-June 14.

**THOMAS BASIN**—seaward from the Thomas Basin Bridge to the breakwater:

- Closed to snagging, any fish hooked elsewhere than in its mouth must be released immediately.
- A maximum of two single-hooks may be used year-round.
- The use of bait is allowed year-round.

### Fresh Water Special Regulations -

Hyder Area

#### **FISH CREEK AND MARX CREEK:**

A maximum of two single-hooks may be used year-round.



# SHELLFISH REGULATIONS Sport and Personal Use • Southeast Alaska



License Requirements: A valid Alaska sport fishing license is required to take shellfish under personal use and sport regulations. Alaska residents 60 years or older with an ADF&G permanent ID card, residents under 18 and nonresidents under 16 years of age are exempt from these license requirements. Alaska residents harvest shellfish under personal use or subsistence regulations and nonresidents harvest shellfish under sport regulations. Please note that this summary does not include subsistence regulations.

**Seasons:** Fishing for shellfish is open the entire year except:

- Tanner crab: Closed June 16 through June 30, except in the Yakutat area (Cape Suckling to Cape Fairweather) where there is no closed season for Alaska residents.
- **King crab:** Open to residents only. Check for Emergency Order and/or permits with the nearest ADF&G office.

**Combining Limits:** Harvest, bag, possession, and pot limits for shellfish may not be added to those allowed for other fisheries (i.e. anglers may not combine gear or harvests from multiple fisheries to exceed applicable limits).

**Possession Limit:** For all shellfish species in Southeast Alaska, the possession limit equals one daily bag limit.

**Legal Crab:** Only male crab may be retained. Male crab less than the minimum size limit and all female crab may not be possessed and must be returned unharmed to the water immediately (see page 36).

**Live Holding Facilities:** Live holding facilities used to pool multiple bag limits of crab by one or more persons are not allowed.

**Disfiguring of Crab:** Until a crab has been processed or prepared for human consumption, no one may mutilate or otherwise disfigure it in any manner that prevents determination of whether it meets the minimum size limit.

**Sale of Shellfish:** It is unlawful to buy, sell, trade, or barter shellfish, their parts, or eggs caught under personal use or sport fishing regulations.

**Disturbing Other Angler's Pots:** Anglers may not disturb, tamper with, or pull another angler's pots without prior permission of the pots' owner.

Furnishing Shellfish to Clients or Guests: An owner, operator, or employee of a lodge, charter vessel, or other enterprise that furnishes food, lodging, or guide services may not furnish a client or guest of that enterprise shellfish, unless: (1) the shellfish has been taken with gear deployed and retrieved by the client or guest; (2) the gear has been marked with the client or guest's name and address, as specified on page 34; and (3) the shellfish is to be consumed by the client or guest or is consumed in the presence of the client or guest.

Operators and Crew of a Charter Vessel: A captain and crew of a charter vessel may not deploy, set, or retrieve their own gear in a shellfish fishery when that vessel is being chartered.

Fishing from a Commercial Vessel: A commercially licensed and registered vessel may not be used to take that species for which they are registered either 14 days before or 14 days after an open commercial season in the same area the vessel is registered. Additionally, a person or vessel that operates pots or ring nets for sport or personal use during the 30 days (14 days for the Yakutat area) immediately before the scheduled opening date of a commercial king or Tanner crab fishery, may not participate in these crab fisheries.

- A commercially licensed and registered shrimp fishing vessel may not be used to take personal use **shrimp** in **Districts 6-8 and 10** from February 15 through April 30.
- Additional restrictions or provisions (including provisions to deregister a vessel) may apply. See commercial shellfish regulations for specific information.

#### ALLOWABLE GEAR:

**Shrimp:** Shrimp may be taken by pots, ring nets and trawls (trawls may be operated only by Alaska residents and require a permit).

Crab: Crab may be taken by pots, ring nets, diving gear, hand, dip nets, and hooked or hookless hand lines.

**Clams:** Clams may be taken by rakes, shovels, hand, or manually operated clam guns – geoducks may also be taken by residents using a hydraulic clam digger.

**Abalone:** Abalone may be taken by abalone irons, diving gear (except SCUBA and hookah gear, which are prohibited), or by hand.

Scallops: Scallops may be taken by diving gear, dip nets, or by hand. Residents may use abalone irons.

**Other shellfish:** Other shellfish may be taken by hook and line in addition to all other gear listed above. Alaska residents may use trawls, hand jigging and handoperated dredges.

### SHELLFISH REGULATIONS - Pot Requirements

**ESCAPE RINGS:** Each pot used to take Dungeness, Tanner, or king crab must have a minimum of two escape rings on opposite sides of the pot. Escape rings in Dungeness pots must be on the upper half of the vertical plane of the pot.

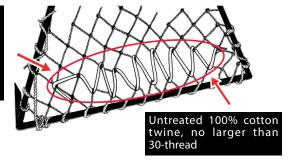
- **Dungeness** escape rings: 4% inches inside diameter
- **Tanner** escape rings: 4¾ inches inside diameter
- **King** escape rings: 6¼ inches inside diameter

**ESCAPE MECHANISM:** A biodegradable escape mechanism is required for crab and shrimp pots. Required escape mechanisms vary by pot construction and are divided into two categories: **non-rigid mesh pots** and **rigid mesh pots**.

**Non-rigid mesh pots:** Pot sidewalls, which may include the tunnel sidewalls, must contain an opening that is laced, sewn, or secured together by a single length of untreated, 100% cotton twine, no larger than 30-thread count. The cotton twine may be knotted at each end only. The opening must be within six inches of the bottom of the pot and must be parallel with it. The cotton twine may not be tied or looped around the web bars. The opening must be equal to or exceeding the following lengths listed by species.

- **Dungeness:** opening is a minimum of 18 inches long. Or, as a substitute, the pot lid tie-down straps may be secured to the pot at one end by a single loop of untreated, 100% cotton twine, no larger than 60-thread. The pot lid must be secured so that when the twine degrades, the lid will no longer be securely closed.
- **King and Tanner:** opening is a minimum of 18 inches long.
- **Shrimp:** opening is a minimum of 6 inches long.

Opening at least 18 inches long (6 inches for shrimp pots)—no more than 6 inches from bottom of pot and parallel to it



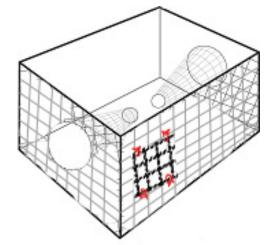
**BUOY MARKINGS:** Shellfish pot and ring buoys must be marked with:

- Angler's first initial and last name;
- · Home address; and
- The Division of Motor Vehicles registration number (AK number) of the vessel used to operate the pot or the vessel name.

**SHRIMP POT SIZE REQUIREMENTS:** Any pot used to take shrimp may not have more than 4 tunnel eye openings, may not have a bottom perimeter greater than 153 inches, and may not exceed a volume of 25 cubic feet. No tunnel eye opening may exceed 15 inches in perimeter.

Rigid mesh pots: Must have at least one rectangular opening in a sidewall of the pot which may include a side of the tunnel. The lower long edge of the opening must be parallel to and within six inches of the bottom of the pot. The opening may be covered with a single panel secured to the pot with no more than four single loops of untreated, 100% cotton twine, no larger than 30-thread; each single loop of cotton twine may not be laced along the opening. The panel must be attached to the pot in a manner that when the cotton twine degrades, the panel will drop away from the pot exposing the opening completely. The panel must be equal to or exceeding the dimensions listed below.

- **Dungeness:** 10 inches x 6 inches or, as a substitute, the pot lid tie-down straps may be secured to the pot at one end by a single loop of untreated, 100% cotton twine, no larger than 60-thread. The pot lid must be secured so that when the twine degrades, the lid will no longer be securely closed.
- King and Tanner: 12 inches x 8 inches.
- **Shrimp:** 4 inches x 4 inches.



### SHELLFISH REGULATIONS - Resident and Nonresident

### **ALASKA RESIDENTS**

#### **Personal Use Shellfish Regulations**

**King crab:** Check for Emergency Order and/or permits with nearest ADF&G office.

**Tanner crab:** 30 males, 5½ inches minimum size.

**Dungeness crab:** 20 males,  $6\frac{1}{2}$  inches minimum size, except in the waters of Thorne Bay west of the longitude of the southernmost tip of Thorne Head, the daily bag and possession limit is 5 male Dungeness crab,  $6\frac{1}{2}$  inches minimum size.

Dungeness Crab: Closed year-round in Yakutat Area (Cape Suckling to Cape Fairweather).

**Razor clams:** No bag, possession, or size restrictions, except Sitka Sound where razor clams may not be retained and the waters of western Kruzof Island beaches between Cape Edgecumbe and Cape Georgina, where the bag and possession limit is 50 clams.

**Scallops:** 5 rock scallops (*Hinnites sp.*) and 10 weathervane scallops (*Pecten sp.*), except in the Yakutat Area (between the longitude of Cape Suckling and Cape Fairweather) where the limit is 50 weathervane scallops. There are no limits for all other scallops.

**Shrimp:** No bag, possession, or size restrictions **EXCEPT** in the District 13 Sitka Area where the bag and possession limit of spot shrimp is 10 gallons (whole or deheaded).

**Geoducks:** 6 geoducks.

**Abalone:** 5 abalone, 3½ inches minimum size.

Other shellfish species not listed above: No bag, possession, or size restrictions.

### NUMBER OF POTS & RINGS ALLOWED FOR RESIDENTS Dungeness, King, & Tanner Crab:

- While taking Dungeness crab, 5 pots and 10 ring nets per person may be used, with a maximum of 10 pots and 20 ring nets per vessel.
- While taking Tanner and King crab, no more than 4 pots **OR** 10 ring nets per vessel may be used (except 20 ring nets per vessel may be used in the Yakutat area).
- In the Juneau area, shellfish gear limits are established by emergency order. Please check with your local ADF&G office for this information.
- In total, no more than 5 pots per person and 10 pots per vessel may be used for taking shellfish regardless of pot type.

#### **Shrimp:**

• In addition to crab pots, 10 shrimp pots per person with a maximum of 20 pots per vessel may be used. Shrimp pots may be longlined.

### **NON-RESIDENTS**

#### **Sport Shellfish Regulations**

**King crab:** Closed to nonresidents.

**Tanner and Dungeness crab** (in combination): 3 males, 5½ inches minimum size for Tanner, 6½ inches minimum size for Dungeness.

Dungeness Crab: Closed year-round in Yakutat Area (Cape Suckling to Cape Fairweather).

**Shrimp:** 3 pounds or quarts (whole or deheaded) - no size restrictions.

#### **Areas Closed to the taking of shrimp:**

**Ketchikan:** East of a line from Indian Point to the northeastern most tip of Betton Island to Survey Point.

**Prince of Wales:** Twelve Mile Arm (see page 29).

Sitka Sound Special Use Area (see page 25).

Razor clams: 10 razor clams, except Sitka Sound where razor clams may not be retained.

**Scallops:** 5 rock scallops (*Hinnites sp.*) and 10 weathervane scallops (*Pecten sp.*). There are no limits for all other scallops.

**Abalone:** Closed to nonresidents.

**Geoducks:** closed.

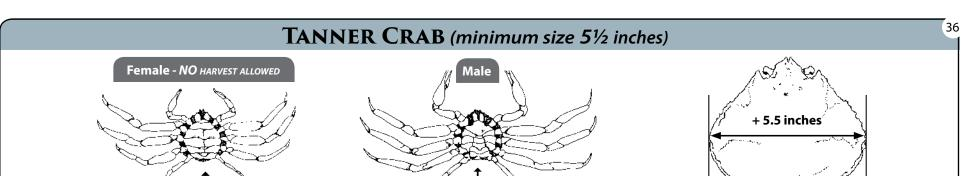
Other shellfish species not listed above: No bag, possession, or size restrictions.

### NUMBER OF POTS & RINGS ALLOWED FOR NONRESIDENTS Dungeness & Tanner Crab:

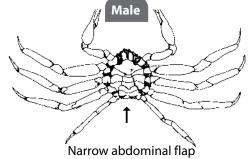
- While taking Dungeness crab, 4 crab pots **OR** 10 ring nets per person may be used with a maximum of 10 crab pots **OR** 20 ring nets per vessel.
- While taking Tanner crab, no more than 4 crab pots **OR** 10 ring nets per vessel may be used.
- In total, no more than 4 pots per person and 10 pots per vessel may be used for taking shellfish regardless of pot type.

#### Shrimp:

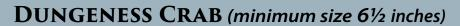
• In addition to crab pots, 5 shrimp pots per person with a maximum of 10 pots per vessel may be used. Shrimp pots may **not** be longlined.

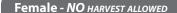


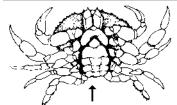
Wide abdominal flap covers most of underside (females usually smaller than 5½ inches)



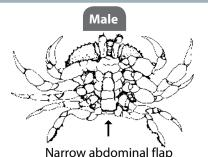
Width measurement of Tanner crab is the straightline distance across the carapace, **including** spines.







Wide abdominal flap covers most of underside

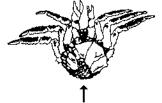


Width measurement of Dungeness crab is the straight-line distance across the carapace, **NOT** including spines.

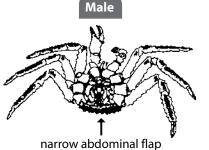
+ 6.5 inches

#### KING CRAB (minimum size 7 inches)

Female - NO HARVEST ALLOWED



Wide abdominal flap covers most of underside

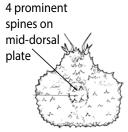


6 prominent spines on mid-dorsal plate`

**RED KING CRAB** 


5 to 9 spines on mid-dorsal plate

**BROWN KING CRAB** 



**BLUE KING CRAB** 

SHELLFISH REGULATIONS - Crab ID and Measurement



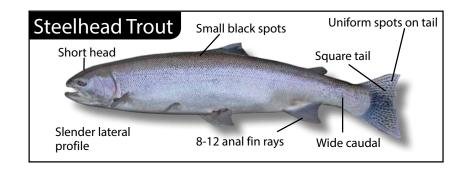
# REPORT NON-NATIVE ATLANTIC SALMON TO THE NEAREST FISH AND GAME OFFICE

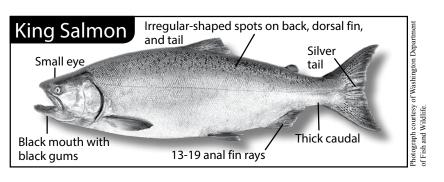
Over the past few years, ADF&G has verified harvests of Atlantic salmon in Southeast Alaska salt waters. Atlantic salmon are not native to the Pacific Ocean; they are raised in areas along the West Coast outside of Alaska, and their presence in Southeast Alaska waters is biologically undesirable. Anglers have reported catching Atlantic salmon in several of Southeast Alaska's freshwater systems. Alaska sport fishing regulations do not limit harvest of Atlantic salmon, but if you catch one, you can help us determine their status by bringing the entire fish to the nearest ADF&G office for biological sampling.

#### **Atlantic Salmon**

#### Identification Characteristics:

- Body tapered at head and tail
- Black spots on gill cover distinguish from all Pacific species
- Base of tail is slender or "pinched" in appearance
- Black x-shaped spots on back
- Large scales
- Upper jaw does not extend past rear of eye
- Fewer than 13 anal fin rays







# Rockfish Identification



For the purposes of sport fishery management, rockfish are divided into two groups, **PELAGIC** and **NONPELAGIC**. Bag and possession limits differ for the two groups in many areas, so it is important to be able to distinguish them. This chart shows the most common species in each group.

# Pelagic Rockfish:

Six pelagic species of rockfish are often found mid-water in schools, close to rocky structures. These fish are moderately long-lived (most fish are 7-30 years old). The rarely caught Blue Rockfish is not pictured.

#### Black Rockfish



(Black Bass); Dark gray to blackwith white belly. Usually uniform in color, but may have lighter patches along back. No pores on lower jaw. Size: up to 25 inches.

### **Dusky Rockfish**



Brownish body color with whitish belly, tinged with pink or orange; fins tinged with pink or orange; more common in deep water. Three pores on each side of lower jaw, and two dark bars on each cheek. Size: up to 20 inches.

#### Yellowtail Rockfish



Olive green to greenish brown with lighter underside; fins distinctly yellowish green. Size: up to 26 inches.

#### Widow Rockfish



This is a relatively slim species in various shades of brown or brass that lighten towards the belly. Size: up to 23 inches.

#### Dark Rockfish



Uniform black to dark blue on back and sides with slight gradual lightening on the belly, more common in shallow water. Size: up to 20 inches.

#### There are over 30 species of rockfish in Alaska. If the rockfish is not featured in the pelagic category, then for the purposes of regulation it is a nonpelagic rockfish.

# Nonpelagic Rockfish:

#### Quillhack Rockfish



Brown body mottled with orange and yellow. Long, prominent spines on a high dorsal fin. Size: up to 24 inches.

## Silvergray Rockfish



Greenish to silver-gray body, belly white, tinged with soft orange or pink. Slender body fish with a long lower jaw protruding well beyond upper jaw. Size: up to 28 inches.

Bottom-dwelling species found on or near the ocean floor, usually in rocky or boulder-strewn habitat. Extremely long-lived (most fish are 15-75 years old).

# Copper Rockfish



Olive brown to copper with pink or yellow blotches, white on sides and belly. Dorsal fins dark copper brown to black with some white. Rear two-thirds of lateral line is light. Size: up to 22 inches.

### Tiger Rockfish



Light pink with five dark red stripes along the side. Two dark bars extend from each eye. Size: up to 24 inches.

# Yelloweye Rockfish



Orange red and orange yellow, bright golden yellow eye, fins may be black at tips. Juveniles have two light bands along the side, one on the lateral line and a smaller one below the lateral line. Size: up to 36 inches.

#### China Rockfish



Mostly black, with bright yellow and white blotches and a yellow stripe along most of the lateral line. Size: up to 17 inches.



Rockfish caught in deep water often sustain injuries — referred to as barotrauma - caused by rapid decompression and expansion of gases in the swim bladder.

If released at the surface, these fish are often not able to swim back down and become targets for birds, other fish and marine mammals.

# WHAT IS BAROTRAUMA?

The protruding stomach and bulging eyes seen on this Silvergray rockfish are signs of barotrauma. If released at the surface, this fish would have a difficult time resubmerging and would likely die. Using deepwater release methods can greatly increase the chance of survival of fish exhibiting signs of barotrauma. Both pelagic and nonpelagic rockfish are susceptible to barotrauma.

# Help Conserve Alaska's Rockfish

Practice Deepwater Release **——** 



# Deepwater Release Methods

# Step 1:

Make sure your release device is ready — rockfish are most likely to survive when time at the surface is minimized. With practice, rockfish can be released within two minutes of reaching the surface.



Reel the fish up as quickly as possible. After unhooking it, hook the release device through soft tissue on the jaw. Make sure the hook does not have a barb. Release the anti-reverse on the reel so line can spool out freely.

Rockfish are most likely to survive when released quickly at depth of capture (or 100 feet) using the following steps:

# Step 2:

Swing the fish slightly to one side and let go of the jig. Let line out as the weight pulls the fish back to the bottom. When the jig hits bottom (or 100 feet in depth), lock the reel and give a hard tug to release the fish.



# Conservation Tips

# • Avoid catching unwanted rockfish.

When targeting other species, such as halibut or lingcod, rockfish bycatch can be greatly reduced by keeping jigs and bait 10-15 feet off the bottom. This has little or no affect on halibut and lingcod catch rates. Move to a different area if you are catching rockfish unintentionally.

## Avoid excessive rockfish harvests.

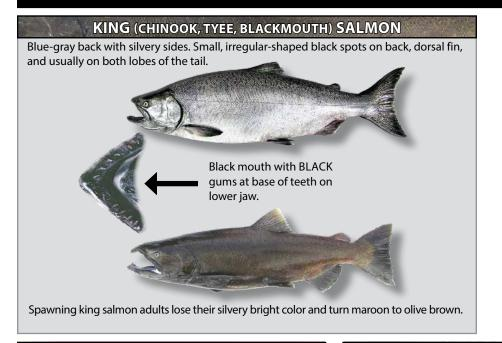
Rockfish have a freezer life of about four months, so harvest only what you are likely to eat in the near future.


# Use release-friendly tackle.

When fishing with bait, use a single circle hook. Circle hooks are less likely to cause injury by being deeply swallowed, increasing the chances of survival for released fish.

Learn more at: www.adfg.alaska.gov/rockfish

### HOW TO IDENTIFY THE FIVE SALMON SPECIES FOUND IN ALASKA





#### **SOCKEYE (RED) SALMON**

Dark blue-black back with silvery sides. No distinct spots on back, dorsal fin, or tail.



Spawning sockeye salmon adults develop dull-green heads and brick-red to scarlet bodies.

#### CHUM (DOG, KETA, CALICO) SALMON

Dull gray back with yellowish-silver sides. No distinct spots on back or tail. Large eye pupil—covers nearly the entire eye.



Spawning adults develop olive-green coloration on the back with maroon sides covered with irregular dull red bars. Males exhibit many large canine-like teeth.

#### PINK (HUMPY) SALMON

Large spots on the back and large black oval blotches on both tail lobes. Very small scales.



Spawning adults turn dull gray on their backs and upper sides and creamy white below. Males develop a pronounced hump.

# TROUT & OTHER SPECIES FOUND IN SOUTHEAST ALASKA




Green to bluish back with silvery to yellowish-green sides. Broad pinkish band along side and black spots on back, sides, and tail. Upper jaw usually does not extend past eye on adult.



#### **CUTTHROAT TROUT**

Yellowish-green body with no pinkish band along sides. Many black spots on back, sides, and tail. Upper jaw extends well past eye on adults. Red to orange slash on underside of lower iaw.





Light brown to dark purple back, fading to bluish-gray with black spots on sides. Very large dorsal fin with red and violet spots.



Sea-run rainbow trout with bluish-gray back and bright silvery sides. Small black spots on back, sides, and tail. Pink/red coloration develops after returning to fresh water to spawn.



The body has a background coloration that can range from emerald green to bluish-gray or silver and is covered with lots of small light red spots (usually smaller than its pupil). The tail is slightly forked and there are no distinct spots on head or tail. Lower fins are red or orange with a white anterior border. Easily confused with Eastern Brook Trout, but Dolly Varden do not have wormlike markings on their back or dorsal fin. Found both in fresh and salt waters.

#### **EASTERN BROOK TROUT**



Dark green or blue background with white belly; its upper body and dorsal fin have wavy, pale yellow wormlike markings or vermiculations. Its sides have small red or pink spots surrounded by light blue halo rings scattered among larger light yellow spots. The lower fins are white tipped and the tail is square. Not found in marine waters.

Community
Haines
Skagway
Juneau
Juneau
Sitka
Petersburg
Ketchikan
Ketchikan
Ketchikan
Ketchikan
Hyder

Eastern Brook Trout are not native to Alaska and found only in the bodies of water listed above.

The following are some of the definitions set forth in AS 16.05.940, 5 AAC 75.020, and 75.995

**AREA**—means a regulatory management area as described in 5 AAC 47-5 AAC 74.

**ARTIFICIAL FLY**—a fly which is constructed by common methods known as fly tying, including a dry fly, wet fly, and nymph, or a bare single hook that is free of bait as defined in 5 AAC 75.995. Materials and chemicals designed and produced primarily to cause flies to float or sink may be used on artificial flies.

**ARTIFICIAL FLY (UNWEIGHTED)**—a fly which weighs less than one-fourth ounce in its entirety.

**ARTIFICIAL LURE**—any lure which is man-made, free of bait as defined in 5 AAC 75.995, and is used to attract fish. This includes an artificial fly.

**BAG LIMIT**—the maximum legal take of fish per person per day, in the area in which the person is fishing, even if part or all of the fish are immediately preserved; a fish when landed and not immediately released becomes a part of the bag limit of the person originally hooking it.

**BAIT**—any substance applied to fishing gear for the purpose of attracting fish by scent, including fish eggs in any form, natural or preserved animal, fish, fish oil, shellfish, or insect parts, natural or processed vegetable matter, and natural or synthetic chemicals.

**CHAR**—all char, including Dolly Varden, Arctic char, lake trout (Mackinaw), and eastern brook trout.

**CHARTER VESSEL**—means a vessel used for hire in the sport, personal use, or subsistence taking of fish or shell-fish, and not used on the same day for any other commercial fishing purpose; a charter vessel does not include a vessel or skiff without a charter vessel operator.

**CHARTER VESSEL OPERATOR**—a person engaged in carrying passengers on a charter vessel for any valuable consideration that passes directly or indirectly to the vessel's owner, operator, or a person with a financial interest in the vessel, in consideration of the carriage of any person on board.

**CLOSED SEASON**—the time during which fish may not be taken. Includes no catch-and-release fishing.

**CLOSED WATERS**—waters designated by the board wherein it is illegal to take fish.

**CLOSELY ATTENDED LINE**—that the line or strike indicator is within the view of and is accessible to the angler at all times.

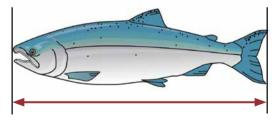
**DRAINAGE**—all of the waters comprising a watershed including tributary rivers, streams, sloughs, ponds, and lakes which contribute to the water supply of the watershed.

**DEEPWATER RELEASE MECHANISM**—a device designed to return a rockfish back near the bottom where it was hooked, or to a specified depth, and to assist the fish in recompression and to improve the fish's chance of survival.

**FISHING ROD**—a tapered, flexible rod typically used for sport fishing, equipped with a hand grip and a line guide system that guides the line from the reel to the tip of the rod, and upon which is mounted a fishing reel used to deploy and retrieve the sport fishing line.

**FRESH WATER**—all inland waters; inland waters are separated from salt water at the mouths of creeks, streams, and rivers at a line between extremities of the latter's banks at a mean low tide or at a point to be determined and adequately marked by the Department.

**LENGTH OF FISH**—the length from the tip of the snout to the tip of the tail (total length).



#### LOCAL REPRESENTATIVE OF THE DEPARTMENT—

(a) the nearest most accessible professional employee of the Department, (b) a person designated by the Commissioner or by a professional employee of the Department to perform specific functions for the Department, or (c) a law enforcement officer of the Department of Public Safety.

**MARK OR MARKING**—all forms of skin alteration, fin clipping, or other mutilation, or insertion of foreign materials in live fish that permit later identification.

**MOLESTING**—the harassing, disturbing, or interfering with fish by any means, including the use of any missile or object not established as legal gear; molesting includes dragging, kicking, throwing, striking, or otherwise abusing a fish which is intended to be released.

**MULTIPLE HOOK**—a fish hook with two or more points with or without barbs

**OPEN SEASON**—the time during which fish may lawfully be taken; each period of time prescribed as an open season shall be construed to begin at 12:01 a.m. on the first day and end at midnight of the last day thereof.

**PEACE OFFICER OF THE STATE**—(a) an employee of ADF&G authorized by the Commissioner; (b) a police officer in the state; or (c) any other person authorized by the Commissioner.

**POSSESSION LIMIT**—the maximum number of unpreserved fish a person may have in possession.

**POWER ASSISTED FISHING REEL**—a reel used to deploy and retrieve the sport fishing line that is operated or assisted by any electronic hydraulic, or other mechanical power source other than by hand-cranking a handle attached to the reel.

**PRESERVED FISH**—fish prepared in such a manner, and in an existing state of preservation, as to be fit for human consumption after a 15-day period, and does not include unfrozen fish temporarily stored in coolers that contain ice, dry ice, or fish that are lightly salted.

**REEL SEAT**—an attachment mechanism that holds the fishing reel to the rod using locking, threading rings, sliding bands, or other attachment devices and is designed to allow the reel to be readily detached from the fishing rod.

**ROCKFISH**—includes all fish of the genus *Sebastes*.

**SALMON**—all salmon, including the five species of Pacific salmon: coho, chum, king, pink, and sockeye.

#### **DEFINITIONS (CONTINUED)**

**SALT WATER**—all marine waters; marine waters are separated from fresh water at the mouths of streams, rivers, and creeks.

**SPEAR**—a hand-operated shaft with a sharp point or fork-like implement attached to one end, used to thrust through the water to impale or retrieve fish; includes a Hawaiian sling or pole spear which is a shaft propelled by a single loop of elastic material that is not equipped with a mechanical release or trigger.

**SPEARGUN**—a device designed to propel a spear through the water by means of elastic bands, compressed gas, or other mechanical propulsion to take fish that is equipped with a mechanical release or trigger.

**SINGLE HOOK**—a fish hook with only one point with or without a barb.

**SNAG**—to hook a fish elsewhere than in its mouth.

**SPORT FISHING**—the taking of or attempting to take for personal use, and not for sale or barter, any freshwater, marine, or anadromous fish by hook and line held in the hand, or by hook and line attached to a pole or rod which is held in the hand or closely attended, or by other means defined by the Alaska Board of Fisheries.

**STREAM MOUTH**—the downstream point defined as a straight line running from the most downstream extremity on one stream bank to the most downstream extremity on the other stream bank, or a point defined and marked by the Department.

**TAKE**—taking, pursuing, fishing, or in any manner disturbing, capturing, or killing or attempting to take, pursue, fish, or in any manner capture or kill fish or shellfish.

**TOXICANT**—any material or chemical that upon introduction to the waters of Alaska by direct or indirect means will kill, stun, or drive fish from their natural repose.

**TRANSPORT**—ship, transport, carry, import, export, or receive or deliver for shipment, transportation, carriage, or export.

**TROUT**—includes rainbow, steelhead, and cutthroat.

**WATERS OF ALASKA**—has the same meaning as set out in 5 AAC 39.975(13).

**YEAR**—the calendar year from January 1 through December 31



# THE FISH & WILDLIFE SAFEGUARD PROGRAM



**Report Violations** 

1-800-478-3377

If you witness or suspect that a fish or wildlife violation has occurred, please call our toll-free number. You will not have to reveal your name, testify in court, or sign a deposition. You will remain anonymous, and you may receive a reward.

Local Alaska Wildlife Troopers' office phone numbers are as follows:

Juneau	(907) 465-4000
Haines	(907) 766-2533
Hoonah	(907) 945-3620
Ketchikan	(907) 225-5118
Craig	(907) 826-2291
Petersburg	(907) 772-3983
Sitka	(907) 747-3254
Wrangell	(907) 874-3215
Yakutat	(907) 784-3220

#### **SOUTHEAST ALASKA TROUT MANAGEMENT**

Trout regulations in Southeast Alaska are based on the ADF&G's research on cutthroat trout and steelhead in Southeast, published literature on trout, and an intensive public review process. Regulations for managing trout (cutthroat and rainbow trout, in combination) and steelhead in Southeast Alaska are separated into two categories: **steelhead and all other trout**. Within these two categories, there are **eight different levels of regulation** which achieve maximum angler opportunity while preserving existing stocks at optimum levels.


#### **STEELHEAD:**

- **1. Regionwide regulations:** Wild steelhead are one of Southeast Alaska's most prized resources. A <u>minimum size limit of 36 inches</u> has been established to provide a limited harvest opportunity yet protect most adult steelhead. Research shows that this size limit provides protection for 96% of adult steelhead throughout the region. In addition, there is an annual limit of 2 steelhead per person.
- **2. Fall-run steelhead streams:** The Board of Fisheries has <u>adopted added protection to 24 fall-run steelhead streams</u>. The use of bait and retention of steelhead is prohibited year-round in these waters. See area specific regulations for these streams.

#### **CUTTHROAT/RAINBOW TROUT:**

- **3. Regionwide regulations:** The 11 inch minimum and 22 inch maximum size limit for cutthroat trout accomplishes two essential goals: it protects the majority of all cutthroat trout until they can spawn at least once, and it protects juvenile steelhead (rainbow) trout so they cannot be harvested before they migrate to the ocean. Size limits are only effective if hooking mortality is reduced. Studies show that mortality rates for cutthroat when caught and released with natural bait can be as high as 48%, whereas mortalities from artificial gear (lures, flies, etc.) is less than 5%. Rainbow trout caught with bait and released may suffer a mortality rate of 28%, again much higher than with artificial gear. Bait is therefore banned in most fresh waters for 10 months of the year, with an opening intended to allow the use of bait for coho salmon fishing September 15 to November 15.
- **4. Trophy cutthroat lakes:** Thirteen lakes in Southeast Alaska have produced cutthroat trout that historically qualified for entry in the ADF&G Trophy Fish Program. Anglers in a 1993 survey said that the opportunity to catch trophy-size cutthroat trout is important to them, and our research shows that cutthroat may not reach the 3-pound trophy size for about 12 years. No bait is allowed in trophy lakes, and 12 of the 13 lakes have a minimum size limit of 25 inches to allow harvest opportunity of a trophy fish—the exception being Turner Lake, where the retention of cutthroat trout is prohibited.
- **5. High-use waters:** Areas with developed access have more intensive fisheries—28 lakes and the Juneau roadside waters are in this category. The minimum size limit is set at 14 inches to protect local populations of cutthroat trout until nearly all females have had a chance to spawn at least once. Bait is prohibited in these high-use lakes and areas year-round. In addition, in the Juneau road system streams, the retention of steelhead is prohibited.
- **6. Small cutthroat lakes:** These are smaller lakes where sustainable populations of trout that are known not to produce trout over the regional size limit of 11 inches. In these lakes <u>a 9 inch minimum and a 22 inch maximum size</u> limit apply, bait is prohibited and regionwide limits of 2 per day and 2 in possession stand.
- **7. Stocked lakes:** Twin Lakes in Juneau, and Carlanna Lake and Harriet Hunt Lake near Ketchikan, bait is allowed year-round. There is no minimum size limit, and the bag limit is 5 trout per day and 5 in possession.
- **8. High productivity lakes:** Stock status studies have shown that the cutthroat trout population in Florence Lake can sustain more harvest and in addition, fishing effort in this remote lake has declined. Thus, regulations are more liberal—at 5 per day and 10 in possession, <u>no size limits</u>—and bait is allowed year-round.

Summary of Trout Regulations in Southeast Alaska					
STEELHEAD	entire	year			
1. Regionwide regulations (fresh and salt waters)		1 per day/2 in possession, 36 inch minimum size limit ANNUAL LIMIT of 2			
2. Fall-run steelhead streams	V	retention and use of bait prohibited year-round			
CUTTHROAT/RAINBOW TROUT	entire	year			
3. Regionwide regulations (fresh and salt waters)		in Fresh water bait prohibited November 16 - September 14 2 per day/2 in possession, 11 inch minimum and 22 inch maximum size limit			
4. Trophy cutthroat lakes		1 per day/1 in possession, 25 inch minimum size limit			
Turner Lake		retention prohibited			
5. High-use waters		2 per day/2 in possession, 14 inch minimum and 22 inch maximum size limit			
6. Small cutthroat lakes		2 per day/2 in possession, 9 inch minimum and 22 inch maximum size limit			
7. Stocked lakes		bait allowed year-round 5 per day/5 in possession, no size limits			
8. High productivity lakes	<b>\</b>	bait allowed year-round 5 per day/10 in possession, no size limit			





# **Boating Tips:**

GARGE BOOLING

Division of Parks and Outdoor Recreation

**KNOW YOUR VESSEL**— Before departure, know that your vessel is in good working condition and properly equipped for emergencies. Avoid potential danger by keeping your boat well maintained; take a few minutes before each trip to inspect your boat. Use the checklist below.

**ALWAYS WEAR A LIFE JACKET!**— Drowning is the second leading cause of death in Alaska. Most Alaskans who die in boating accidents capsize or fall overboard and <u>are not wearing life jackets</u>. Life jackets should **always** be worn. Your life may depend on it!

**OBTAIN LOCAL KNOWLEDGE**— Study local maps, charts, weather reports, and tide tables. Contact the local harbormaster, village public safety officer, health officials, or talk to other local boaters before boating in a new area.

**ALCOHOL AND BOATING DON'T MIX**— Drinking while operating a boat is dangerous! Alcohol impairs your sense of balance, your peripheral and night vision, your judgment, and your reaction time. It also increases heat loss and risk of hypothermia.

**DON'T OVERLOAD**— Follow the recommendations of the capacity plate and owner's manual. Distribute weight for best handling, and secure loads against shifting. Remember, safe vessel capacity is greatly affected by weather and water conditions.

**ALWAYS COMPLETE A FLOAT PLAN**— Does someone know your plans in case you don't return on schedule? Leave word on where you are going and when you expect to return, who is onboard, and who to notify if you are overdue. Leave a detailed description of your boat and registration numbers. Then remember to let the same people know when you return. It's that simple!

**EDUCATE YOURSELF**— Boating education is a lifelong process. Take a boating safety course. Learn how to do basic troubleshooting and field repairs. Do your passengers know where the safety equipment is and how to use it? Do they know how to start, stop, and steer the boat? For information, contact the State Office of Boating Safety at (907) 269-8705, or visit our website:

#### www.alaskaboatingsafety.org

#### FELT-SOLED FOOTGEAR PROHIBITED

Anglers are reminded that effective January 1, 2012, footgear with absorbent felt or other fibrous material on the soles are prohibited while sport fishing in the fresh waters of Alaska. The regulation was adopted by the Alaska Board of Fisheries in 2010 to reduce the potential for introduction and spread of invasive organisms, including plants, into Alaska waters. Invasive organisms spread by contaminated waders and other gear can threaten resident fish stocks and important fish habitat.

Wading boots are not the only means of transporting invasive species; all fishing, boating, or recreational equipment exposed to aquatic invasive species are potential carriers.

To reduce the chance of introducing invasive species, anglers should:

- CLEAN— Rinse and remove any mud, sediment, and/or plant debris from all gear, boats, and boat trailers, floatplane rudders and floats, and anything that comes into contact with the water. Separate all pieces of wading footgear and waders (remove liners, etc.) to check for and remove visible mud, sediment and/or plant debris before leaving the area. Use a stiff bristle brush to clean all fishing gear.
- DRAIN—Empty all water from coolers, bilge pumps, buckets, and wring out gear before leaving the boat launch or fishing areas.
- DRY—Completely dry gear between systems or trips.
- DECONTAMINATE— If drying is not possible, either freeze gear until solid or wash gear in 130°F hot water. If drying, freezing or heating gear is not feasible, use a 2% bleach solution to clean gear away from fresh water recreation sites. Spray or rinse gear for one minute. A 2% bleach solution can be made easily by mixing 2.5 oz. of chlorine bleach with tap water to make 1 gallon of solution.

NOTE: Bleach solutions may degrade gear made of absorbent materials. Please rinse gear on land, away from fresh water fishing areas and dispose of disinfectants as indicated on the label.

#### PLEASE REPORT INVASIVE SPECIES BY CALLING: 1-877-INVASIV

For more information on preventing the spread of aquatic invasive species into Alaska's waters, please visit the Alaska Department of Fish and Game website <a href="http://www.adfg.alaska.gov/index.cfm?adfg=invasive.main">http://www.adfg.alaska.gov/index.cfm?adfg=invasive.main</a>.

# **ADF&G's Trophy Fish Program**

Alaska State Trophy Fish Record Holders					
Species	Min. wt.	Lbs/oz	Year	Location	Angler
Arctic char/ Dolly Varden	10 lb	27/6	2002	Wulik River	Mike Curtiss
Brook trout	3 lb	3/4	2012	Green Lake	Kyle Kitka
Burbot	8 lb	24/12	1976	Lake Louise	George R. Howard
King salmon	(see below)	97/4	1985	Kenai River	Lester Anderson
Chum salmon	15 lb	32/0	1985	Caamano Point	Fredrick Thynes
Coho salmon	20 lb	26/11	2011	Icy Strait	Steve Atkinson
<b>Cutthroat trout</b>	3 lb	8/6	1977	Wilson Lake	Robert Denison
Grayling	3 lb	5/1	2008	Fish River	Peter Cockwill
Halibut	250 lb	459/0	1996	Unalaska Bay	Jack Tragis
Lake trout	20 lb	47/0	1970	Clarence Lake	Daniel Thorsness
Lingcod	55 lb	82/9	2007	Gulf of Alaska	Robert Hammond
Northern pike	15 lb	38/8	1991	Innoko River	Jack Wagner
Pink salmon	8 lb	13/7	2016	Kenai River	Robert Dubar
Rainbow/ steelhead trout	15 lb	42/3	1970	Bell Island	David White
Rockfish	18 lb	39/1	2013	Sitka	Henry Liebman
Sheefish	30 lb	53/0	1986	Pah River	Lawrence E. Hudnall
Sockeye salmon	12 lb	16/0	1974	Kenai River	Chuck Leach
Whitefish	4 lb	9/0	1989	Tozitna River	Al Mathews

ullet King salmon minimum weight for the Kenai River is 75 lb. For the rest of the state, it is 50 lb.

Minimum weights for trophy fish certificates are listed on the table above (second column). Entries must be weighed in the presence of witnesses and a Trophy Fish Official, on a scale currently certified by the Division of Weights and Measures.

For catch-and-release honorary certificates, do not remove your fish from the water. Hold it just at the water's surface while a photograph is quickly taken, then release it into the current.

#### Minimum lengths for catch-and-release honorary certificates:

- Arctic char/Dolly Varden—30 inches
   Lingcod—53 inches
- Arctic grayling—18 inches
- Northern pike—40 inches
- · Brook trout—20 inches
- Rainbow/steelhead—32 inches
- · Cutthroat trout—20 inches
- · Sheefish—45 inches.
- Lake trout—36 inches <a href="http://www.adfg.alaska.gov/index.cfm?adfg=fishingSport.trophyfishprogram">http://www.adfg.alaska.gov/index.cfm?adfg=fishingSport.trophyfishprogram</a> (More information online)

#### TROPHY FISH AFFIDAVIT

#### Alaska Department of Fish & Game

I am applying for the following certificate (check only one).

Mail this form and a photo of your fish to:

Alaska Department of Fish & Game **Sport Fish Information Center** 333 Raspberry Road Anchorage, AK 99518-1599

☐ Honorary Catch-and-Release Ce	ertificate - or - Trophy Certificate
Please	type or print clearly
Species:	lb oz. (Trophy use only)
Length (inches):	Caught in:
Date caught:	Location caught:
Sport Fishing License No.:	Age:
Entrant's name (please print):	
Mailing address:	
City/State:	Zip code:
Telephone:	Email:
	oes hereby verify the identity of the described fish:
Official's name (please print):	
Scales certification date:	
	weighing and measuring of the fish described above, and as recorded (one witness is mandatory):
Witness 1 (signature/address):	WT OF FISH P
Witness 2 (signature/address):	
fish was caught, and that the witness	ish I complied with all rules and regulations in the location the sees actually witnessed the weighing and measuring of this bove information is true and correct.
recordings of me in print, online, or	rtment of Fish & Game permission to use photographs and r in broadcast media for news and informational or ring any debts or liabilities of any kind.
Entrant signature:	
Official's signature:	
Certified by me this (enter date):	

A PICTURE OF YOUR FISH MUST BE SUBMITTED WITH THIS AFFIDAVIT.

Digital photos may be sent to dfg.dsf.trophyfish@alaska.gov. Please reference the entrants name in the subject line.

5 AAC 75.010(a) states that no person may possess any unpreserved fish not legally taken by himself or herself, unless he or she has a statement signed by the person taking the fish stating the type of fish, number of fish, the location and date taken, and the sport fishing license number. See page 7, "Possession of sport-caught fish."



ANGLER INFORMATION

Alaska Department of Fish and Game Division of Sport Fish

#### TRANSFER OF POSSESSION FORM

Anglers must fill out this form and give to recipient, along with fish or shellfish. Recipient must carry this form until fish or shellfish are preserved.

Name:	license no.			
Address:				
City		State	Zip	
SPECIES TAKEN	NUMBER TAKEN	DATE TAKEN	LOCATION	
Angler's signature:		Date:		
RECIPIENT INFOR	RMATION			
Name:				
Address:				
City		State	Zip	
Recipient's signature:		Date:		

# **Sport Fishing by Proxy**

<u>Alaska residents</u> may proxy sport fish, proxy personal use fish, and/or proxy subsistence fish for another Alaska resident who is:

- (1) 70% or greater physically disabled (physician's affidavit required);
- (2) 65 years or older;
- (3) Legally blind (physician's affidavit required); or
- (4) Developmentally disabled (physician's affidavit required).

No person may give or receive payment to be a beneficiary or a proxy.

#### To obtain a "Proxy Information Form":

Go to any Alaska Department of Fish and Game office, or visit: <a href="http://www.adfg.alaska.gov/index.cfm?adfg=personaluseproxyfishing.main">http://www.adfg.alaska.gov/index.cfm?adfg=personaluseproxyfishing.main</a>

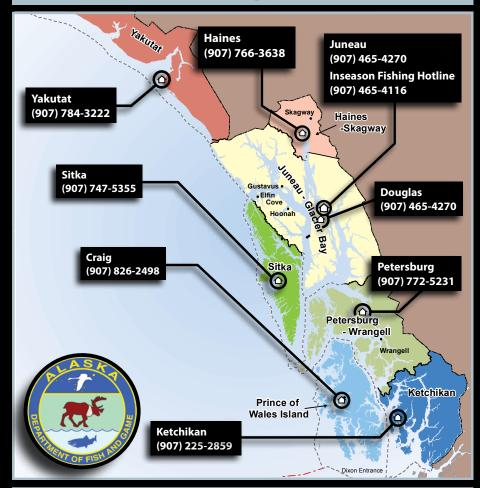
#### Once the form has been completed by both parties:

Bring it to an ADF&G office for certification. You must provide: (1) your sport fishing license number, or ADF&G PID/DAV card number, (2) original signatures of both parties, (3) beneficiary's proof of fishing license or ADF&G PID/DAV card; and, if the reason for the proxy is "legally blind" or "developmentally disabled", a physician's affidavit, or if "physically disabled," proof of 70% or greater physical disability.

The Proxy is valid from date of ADF&G certification for the time period shown through the end of the current calendar year. The proxy fishing program allows you to take your own bag limit and <u>one</u> beneficiary's bag limit in the same day. You may not take more than 2 bag and possession limits during any fishing trip, and you may not fish with more than one legal limit of gear. <u>The beneficiary may not take or attempt to take fish or shellfish at the same time as his/her proxy.</u> When proxy fishing, you must carry the ADF&G-certified Proxy form, your fishing license or ADF&G PID card, the original fishing license or ADF&G PID card of your beneficiary, and any original permits and harvest record cards (if necessary) for yourself and for your beneficiary. You may not have more than one Proxy in your possession while fishing, and you must deliver the fish and return all licenses, permits, and records to that beneficiary before you proxy fish for another beneficiary.

Proxy fishing for halibut is not allowed.

### Alaska Department of Fish & Game Southeast Alaska Sport Fish Offices



The Alaska Department of Fish and Game (ADF&G) administers all programs and activities free from discrimination based on race, color, national origin, age, sex, religion, marital status, pregnancy, parenthood, or disability. The department administers all programs and activities in compliance with Title VI of the Civil Rights Act of 1964, Section 504 of the Rehabilitation Act of 1973, Title II of the Americans with Disabilities Act of 1990, the Age Discrimination Act of 1975, and Title IX of the Education Amendments of 1972. If you believe you have been discriminated against in any program, activity, or facility, please write: ADF&G ADA Coordinator, P.O. Box 115526, Juneau, AK 99811-5526; U.S. Fish and Wildlife Service, 4401 N. Fairfax Drive, MS 2042, Arlington, VA 22203; Office of Equal Opportunity, U.S. Department of the Interior, 1849 C Street NW, MS 5230, Washington, DC 20240. The department's ADA Coordinator can be reached via hone at the following numbers: (VOICE) 907-465-6077, (Statewide Telecommunication Device for the Deaf) 1-800-478-3648, (Juneau TDD) 907-465-3646, or (F4X) 907-465-6078. For information on alternative formats and questions on this publication, please contact the following: ADF&G, Sport Fish Division, Research and Technical Services, Anchorage, AK 99518, 907-267-2382.

## A Message From the Governor



Dear Anglers,

Sport fishing is something
many people associate with
fond memories of time spent
with family and friends. Alaska's worldclass sport fisheries provide ample
opportunities to be together on the water,
make and share memories, and then share a meal of the daily
catch. We are fortunate to call this great state home and excited to
share the adventures with our guest anglers as well.

The authors of our state's constitution had the conservation foresight to require that our fisheries be sustainably managed. This mandate ensures Alaska will continue to have the legacy of well-managed and abundant fisheries for generations to come. Our staff at the Alaska Department of Fish and Game (ADF&G) work tirelessly throughout the year to conduct management, research, and enhancement activities so Alaskans and visitors from around the world have the opportunity to get out on the water in pursuit of our favorite species. Please remember that the purchase of your fishing license enables ADF&G staff to conduct these critical conservation activities.

As you plan your next fishing adventure, be sure you read through this regulation summary book and understand the rules where you want to fish. If you have questions, please contact your ADF&G office, where you will find friendly and knowledgeable staff to help. Check out the resources on our website at www.wefishAK.alaska.gov and consider participating in one of our family challenges. When you are ready, load up your family and friends and enjoy a day on the water making new memories.

May you have many safe and memorable fishing experiences this year!

Bill Walher

Bill Walker Governor

This publication was released by Alaska Department of Fish and Game at a cost of \$0.22 per copy to provide fishing regulations to the public and printed in Anchorage, Alaska.