





HABITAT SECTION Fairbanks Regional Office

1300 College Road Fairbanks, AK 99701-1551 Main: 907.459.7289 Fax: 907.459.7303

FISH HABITAT PERMIT

FH22-III-0031-GP

ISSUED: June 28, 2022 EXPIRES: Upon Abandonment of Site

GENERAL PUBLIC

RE: Public Motorized Boat Launch Sites Chena River Drainage

Chena River (Stream No. 334-40-11000-2490-3301)

North Pole:

Mile 6 Laurance Rd. (Chena Lake Recreation Area Dam – <u>Improved Ramp</u>) Sec 29 T1S, R3E, FM, Fairbanks D-1 Coordinate (WGS84): 64.7940 N, -147.1890 W

Mile 2.4 Nordale Rd. (Bridge – <u>Improved Ramp</u>) Sec 8, T1S, R2E, Fairbanks D-2 Coordinate (WGS84): 64.8468 N, -147.4098 W

Chena Hot Springs Road / Chena River State Recreation Area:

Mile 26.7 (Flat Creek Slough – <u>Improved Ramp</u>) Sec 32 Coordinate (WGS84): 64.8753 N, -146.7738 W, and Mile 28 (³/₄ -mile access road) Sec 33 Coordinate (WGS84): 64.8730 N, -146.7415 W, and Mile 28.6 (¹/₂ -mile access road to Hodgins Slough confluence)

Sec 27, T1N, R5E, FM, Big Delta D-6

Coordinate (WGS84): 64.8835 N, -146.6988 W

Mile 37.7 (access just before downstream side of 1st bridge) Sec 19 Coordinate (WGS84): 64.8962 N, -146.4141 W, and

Mile 39.6 (access past 2^{nd} bridge on upstream side) Sec 20

Coordinate (WCS84): 64 0016 N 146 3585 W and

Coordinate (WGS84): 64.9016 N, -146.3585 W, and

Mile 44 (upstream of 3rd bridge) Sec 2, T1N, R7E, FM, Big Delta D-5 Coordinate (WGS84): 64.9448 N, -146.2522 W

Lower Chena River/Fairbanks:

Fort Wainwright (Chena Cove & Glass Park – <u>Improved Ramps</u>) Sec 13-14 Coordinates (WGS84): 64.8334 N, -147.6634 W, and 64.8345 N, -147.6949 W, respectively
Forty Mile Ave. (Graehl Park – <u>Improved Ramp</u>) Sec 11 Coordinate (WGS84): 64.8458 N, -147.7060 W, and
Geraghty Ave. (Chena River Wayside Campground – <u>Improved Ramp</u>) Sec 8 Coordinate (WGS84): 64.8420 N, -147.8120 W, and
Small Tracks Road, Sec 13, T1S, R1-2W, FM, Fairbanks D-2 Coordinate (WGS84): 64.8346 N, -147.8528 W

Pursuant to AS 16.05.871(b) (Anadromous Fish Act), the Alaska Department of Fish and Game (ADF&G), Habitat Section has determined that both the public interest and protection of fish and game would be served with the reissuance of the General Fish Habitat Permit authorizing the use of wheeled or tracked motorized vehicles with a **gross vehicle weight (GVWR) of 10,000 pounds or less** on the bed of the described water bodies to launch/land boats at the referenced locations.

Note 1: Any other use of vehicles within the described water bodies or any use of vehicles within other natural water bodies catalogued as anadromous not described herein requires an individual Fish Habitat Permit. Request for additional launch sites shall be submitted to the Habitat Section prior to use of the site.

Note 2: Access to and/or use of some sites above ordinary high water or sites beyond public easements may be conditional due to land ownership.

Anadromous Fish Act and Fishway Act

The Chena River and its catalogued tributaries have been specified as being important for the spawning, rearing, or migration of anadromous fishes pursuant to AS 16.05.871(a). The system provides habitat for Chinook and chum salmon and supports resident species of fish such as Arctic grayling. Your project as proposed should not have adverse effects on anadromous fish or their habitat and should not obstruct the free passage of fish.

In accordance with AS 16.05.871(d), use of described boat launches is approved subject to the permit terms and the following stipulation:

1) No streambed or bank alteration, gravel removal or deposit of material below ordinary high water, water use, or diversion/damming of any kind is authorized under this permit.

Permit Terms

This letter constitutes a permit issued under the authority of AS 16.05.871. Please be advised that this determination applies only to activities regulated by the Habitat Section of ADF&G;

other agencies also may have jurisdiction under their respective authorities. This determination does not relieve you of your responsibility to secure other permits; state, federal, or local. You are still required to comply with all other applicable laws.

You are responsible for the actions of contractors, agents, or other persons who perform work to accomplish the approved project. For any activity that significantly deviates from the approved plan, you shall notify the ADF&G Habitat Section and obtain written approval in the form of a permit amendment before beginning the activity. Any action that increases the project's overall scope or that negates, alters, or minimizes the intent or effectiveness of any provision contained in this permit will be deemed a significant deviation from the approved plan. The final determination as to the significance of any deviation and the need for a permit amendment is the responsibility of the ADF&G Habitat Section. Therefore, it is recommended that you consult the Habitat Section before considering any deviation from the approved plan.

You shall give an authorized representative of the state free and unobstructed access to the permit site, at safe and reasonable times, for the purpose of inspecting or monitoring compliance with any provision of this permit. You shall furnish whatever assistance and information the authorized representative reasonably requires for monitoring and inspection purposes.

In addition to the penalties provided by law, this permit may be terminated or revoked for failure to comply with its provisions or failure to comply with applicable statutes and regulations. You shall mitigate any adverse effect upon fish or wildlife, their habitats, or any restriction or interference with public use that the commissioner determines was a direct result of your failure to comply with this permit or any applicable law.

You shall indemnify, save harmless, and defend the department, its agents, and its employees from any and all claims, actions, or liabilities for injuries or damages sustained by any person or property arising directly or indirectly from permitted activities or your performance under this permit. However, this provision has no effect if, and only if, the sole proximate cause of the injury is the department's negligence.

You may appeal this permit decision relating to AS 16.05.871 in accordance with the provisions of AS 44.62.330-630.

Please direct questions about this permit to Habitat Biologist Todd Nichols at 907-459-7363 or todd.nichols@alaska.gov.

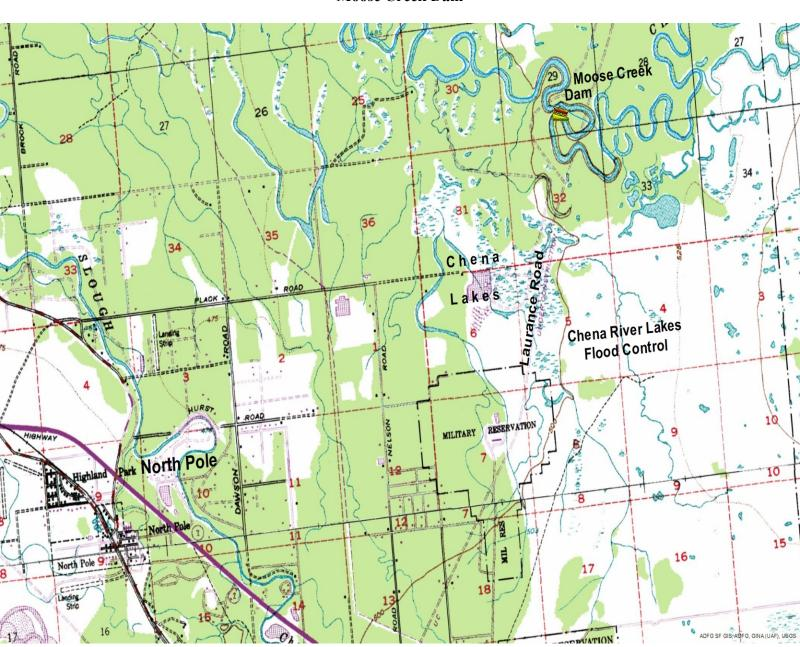
General Public FH22-III-0031-GP

Sincerely, Doug Vincent-Lang Commissioner

By: Audra L.J. Brase Fairbanks Regional Supervisor

ecc: Andy Gryska, ADF&G SF, Fairbanks Dave Stoller, ADF&G SF, Fairbanks Christy Gleason & Deena Jallen, ADF&G CF, Fairbanks Nikki Potter, ADNR Land, Fairbanks Bob Henszey, USFWS, Fairbanks NOAA Fisheries, HCD, Anchorage AWT, Northern Detachment, Fairbanks Permit Coordinator, ADF&G SF, Juneau Al Ott, ADF&G HAB, Fairbanks

tn/AB



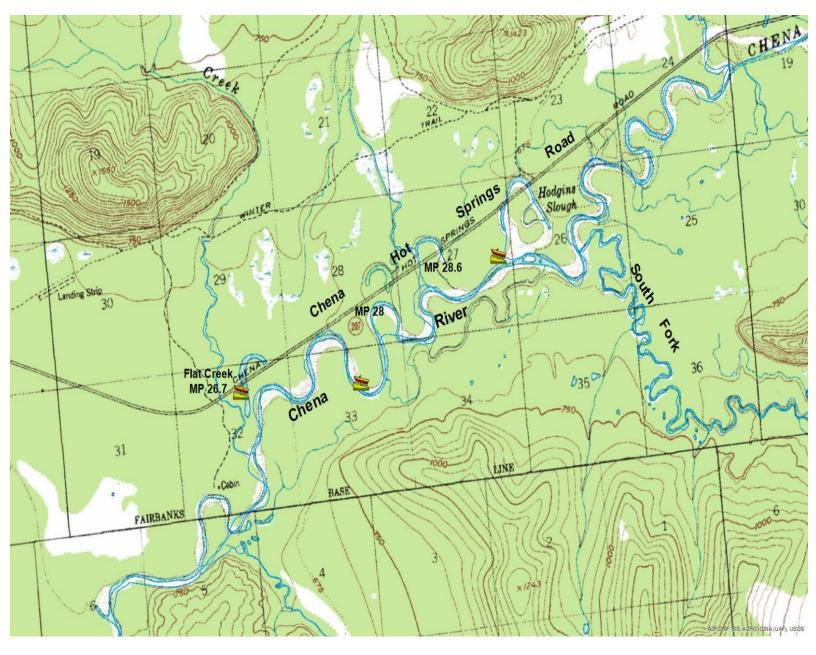
Map 1 of 6 Moose Creek Dam

SIS, ADF G.

CHEN Springs Road Hot Chena 26 WINTER 35 Creek 34 PAIL 33. BDY Nordale 32 31 FAIRBANKS 36 100 35 35 Road LINE 5 RIVE ze Hill 2 TITIB R -0 CHENA 12 10 PERSIA ch 15

Map 2 of 6 Nordale Road Bridge

Bro



Map 3 of 6 Flat Creek / Hodgins Slough

General Public FH22-III-0031-GP

MP 44 Bridge 3 ×1765 Fork Middle 9 SPIN95 Road 1340× 12 12 21705 P ()1705 12/ 18 Chena 17 ×2446 18 290) 10 BINE TRACTOR 268 TRAIL 0 22 MP 39.6 20Bridge 2 500 MP 37.7 Bridge 1 Rock 23 CHENA Creek ADEG SE GIS, AD

Map 4 of 6 Chena Hot Springs Road Bridges

- 8 -

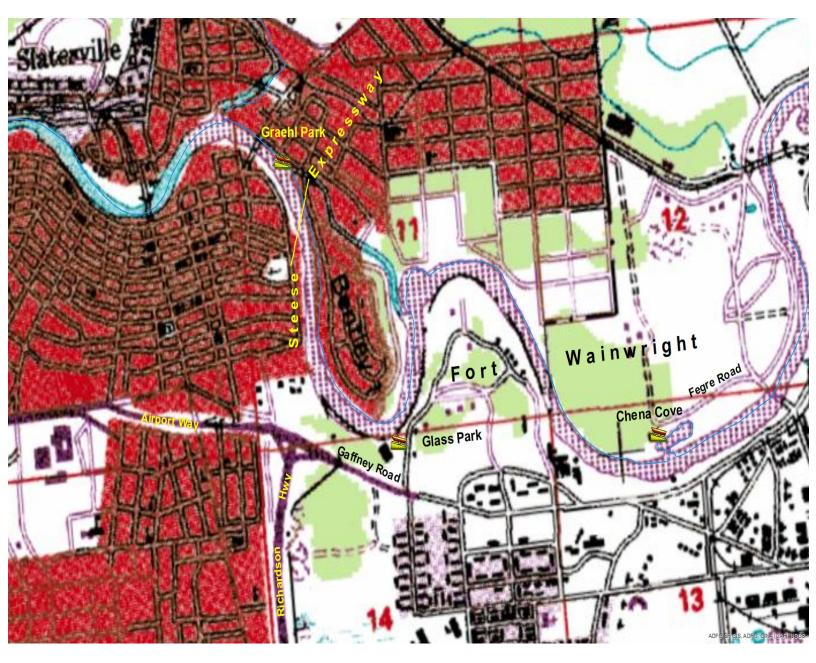
36

FH22-III-0031-GP

General Public

Map 5 of 6 Ft. Wainwright / Graehl Park

- 9 -



Map 6 of 6 West Fairbanks

