Special Areas Management Report, ADF&G/DWC/SAMR-2021-1

McNeil River State Game Sanctuary Annual Management Report 2020

Thomas M. Griffin Edward W. Weiss



©2020 ADF&G. Photo by Beth Rosenberg.



2021

McNeil River State Game Sanctuary Annual Management Report 2020

Thomas M. Griffin

McNeil River Sanctuary Manager Alaska Department of Fish and Game Division of Wildlife Conservation 333 Raspberry Road Anchorage, AK 99518-1565

Edward W. Weiss

Lands & Refuges Manager Alaska Department of Fish and Game Division of Wildlife Conservation 333 Raspberry Road Anchorage, AK 99518-1565

© 2021 Alaska Department of Fish and Game

Alaska Department of Fish and Game Division of Wildlife Conservation PO Box 115526 Juneau, AK 99811-5526



The State of Alaska's wildlife refuges, sanctuaries, and critical habitat areas are managed cooperatively by the Alaska Department of Fish and Game (Divisions of Habitat and Wildlife Conservation) and the Alaska Department of Natural Resources. The McNeil River public use and viewing program, and its publications, are managed by the Lands and Refuges Program at the Alaska Department of Fish and Game, Division of Wildlife Conservation. Funding comes from appropriations made by the Alaska Legislature and program receipts deposited to the State of Alaska's Fish and Game Fund.

Special areas management reports address management activities and goals within specific refuges, critical habitat areas, and sanctuaries managed by the division. Special areas management reports are intended for biologists or other technical professionals, as well as to inform the general public about the special areas.

This publication was reviewed and approved for publication by Joe Meehan, Lands and Refuges Program Coordinator for the Division of Wildlife Conservation, Anchorage.

Special areas management reports are available from the Alaska Department of Fish and Game, Division of Wildlife Conservation, PO Box 115526, Juneau, AK 99811-5526; telephone (907) 465-4190; email: <u>dfg.dwc.publications@alaska.gov</u>; or website: <u>www.adfg.alaska.gov</u>. The report may also be accessed through most libraries, via interlibrary loan from the Alaska State Library or the Alaska Resources Library and Information Service (<u>www.arlis.org</u>).

This document, published as PDF only, should be cited as follows:

Griffin, T. M., and E. W. Weiss. 2021. McNeil River State Game Sanctuary annual management report 2020. Alaska Department of Fish and Game, Special Areas Management Report ADF&G/DWC/SAMR-2021-1, Juneau.

The State of Alaska is an Affirmative Action/Equal Opportunity Employer. The Alaska Department of Fish and Game complies with Title II of the Americans with Disabilities Act of 1990. This document is available in alternative communication formats. If you need assistance, please contact the Department ADA Coordinator via fax at (907) 465-6078;TTY/Alaska Relay 7-1-1 or 1-800-770-8973.

Product names used in this publication are included for completeness but do not constitute product endorsement.

Cover Photo: Two young adult Brown bears (*Ursus arctos*) in play bout at McNeil River State Game Sanctuary. ©2020 ADF&G. Photo by Beth Rosenberg.

Contents

| Introduction1Wildlife2Brown Bear Monitoring Program2Hourly Index Counts3Individual Counts4Bear Use Days12Sex and Age Composition12Bear Photo Identification Project13Other Areas13Other Areas14General Observations14Hunting and Trapping15Brown Bear15Other Species16Fisheries19McNeil River Drainage19McNeil River Chum Salmon Stock Status19Mikfik Creek and Lake System21Sport Fishing22Kamishak River22Kamishak River23Public Use and Landeer23Public Use and Lake Management25McNeil River Falls-Mikfik Creek Area28Bear-Human Conflicts28Bard Use Permitting29Fish and Os Rescarch29McNeil River Falls-Mikfik Creek Area28Bard Use Brown Bear and Chum Salmon Research30Santary Administration and Management31Staffing31Covint Fisher31Covint Fisher31Staffing31Covint Parks Santaria31Staffing31Covint Fisher31Covint Fisher31Chenik Lagoon31Sacture Falls-Mikfik Creek Area32Sacture Falls-Mikfik Creek Area32Sacture Falls-Mikfik Creek Area <th>Executive Summary</th> <th> iii</th> | Executive Summary | iii |
|--|--|------|
| Brown Bear Monitoring Program 2 Hourly Index Counts 3 Individual Counts 4 Bear Use Days 12 Sex and Age Composition 12 Bear Photo Identification Project 13 Other Areas. 13 Other Areas. 13 Other Wildlife 14 General Observations 14 Hunting and Trapping 15 Brown Bear 15 Other Species 16 Fisheries 19 McNeil River Drainage 19 McNeil River Chum Salmon Stock Status 19 McNeil River Chum Salmon Stock Status 19 McNeil River Chum Salmon Stock Status 10 Merki River 22 Kamishak River 22 McNeil River Fish Ladder 23 Paint River Fish Ladder 23 Public Use and Lake Margement 25 McNeil River Fish Ladder 28 Chenik Lake-Creek Area 28 Chenik River Falls-Mikfik Creek 25 Kamishak River 28 Land Use Permitting | Introduction | 1 |
| Hourly Index Counts3Individual Counts4Bear Use Days12Sex and Age Composition12Bear Photo Identification Project13Other Areas.14General Observations14Hunting and Trapping15Brown Bear.15Other Species16Fisheries19McNeil River Drainage19McNeil River Chum Salmon Stock Status19McNeil River Chum Salmon Stock Status19Miffik Creek and Lake System21Sport Fishing22Kamishak River22McNeil Lagoon23Fisheries Enhancement23Public Use and Land Management25McNeil Kiver Creek Area28Land Use Permitting29Miffik Creek Video Research29Miffik Creek Video Research29Miffik Creek Video Research30Sanctuary Administration and Management30Sanctuary Administration and Management31Volunteers31Trails31CovIID-19 Response31Acknowledgments31Acknowledgments31Acknowledgments31Acknowledgments31Acknowledgments31CovIID-19 Response31Acknowledgments31Acknowledgments31 | Wildlife | 2 |
| Hourly Index Counts3Individual Counts4Bear Use Days12Sex and Age Composition12Bear Photo Identification Project13Other Areas.14General Observations14Hunting and Trapping15Brown Bear.15Other Species16Fisheries19McNeil River Drainage19McNeil River Chum Salmon Stock Status19McNeil River Chum Salmon Stock Status19Miffik Creek and Lake System21Sport Fishing22Kamishak River22McNeil Lagoon23Fisheries Enhancement23Public Use and Land Management25McNeil Kiver Creek Area28Land Use Permitting29Miffik Creek Video Research29Miffik Creek Video Research29Miffik Creek Video Research30Sanctuary Administration and Management30Sanctuary Administration and Management31Volunteers31Trails31CovIID-19 Response31Acknowledgments31Acknowledgments31Acknowledgments31Acknowledgments31Acknowledgments31CovIID-19 Response31Acknowledgments31Acknowledgments31 | Brown Bear Monitoring Program | 2 |
| Bear Use Days12Sex and Age Composition12Bear Photo Identification Project13Other Areas13Other Wildlife14General Observations14Hunting and Trapping15Brown Bear15Other Species16Fisheries19Commercial Fisheries19McNeil River Drainage19McNeil River Chum Salmon Stock Status19Mikfik Creek and Lake System21Chenik Creek and Lake System22McNeil Lagoon23Fisheries Enhancement23Public Use and Land Management25McNeil River Fish Ladder23Public Use and Land Management25McNeil River Fish Ladder28Bear-Human Conflicts28Land Use Permitting29Mikfik Creek Area28Land Use Permitting29Mikfik Creek Video Research29Mikfik Creek Video Research29Mikfik Creek Video Research30Sanctuary Administration and Management31Volunteers31Trails31COVID-19 Response31COVID-19 Response31Acknowledgments32 | Hourly Index Counts | 3 |
| Sex and Age Composition12Bear Photo Identification Project13Other Areas13Other Wildlife14General Observations14Hunting and Trapping15Brown Bear15Other Species16Fisheries19Commercial Fisheries19McNeil River Drainage19McNeil River Chum Salmon Stock Status19Mikfik Creek and Lake System21Chenik Creek and Lake System22McNeil Lagoon23Fisheries Enhancement23Public Use and Land Management23Public Use and Land Management25McNeil River Creek Area28Bear-Human Conflicts28Land Use Permitting29Mikfik Creek Area28Chenik Lake-Creek Area28Land Use Permitting29Mikfik Creek Area28Land Use Permitting29Mikfik Creek Area28Land Use Permitting29Mikfik Creek Area30Sanctuary Administration and Management31Volunteers31Trails31COVID-19 Response31Acknowledgments32 | Individual Counts | 4 |
| Bear Photo Identification Project13Other Areas13Other Wildlife14General Observations14Hunting and Trapping15Brown Bear15Other Species16Fisherics19Commercial Fisheries19McNeil River Drainage19McNeil River Chum Salmon Stock Status19McNeil River Chum Salmon Stock Status19Mikfik Creek and Lake System21Chenik Creek and Lake System21Sport Fishing22Kamishak River23Pisheries Enhancement23Public Use and Land Management25McNeil River Fish Ladder28Chenik Lake-Creek Area28Bear-Human Conflicts28Land Use Permitting29Fish and Wildlife Research29Mikfik Creek Video Research29McNeil River Brown Bear and Chum Salmon Research30Sanctuary Administration and Management31Volunteers31Camp31Camp31Camp31Camp31Camp31Camp31Camp31Camp31Camp31Camp31Chenk Creek Area32 | Bear Use Days | . 12 |
| Other Areas13Other Wildlife14General Observations14Hunting and Trapping15Brown Bear15Other Species16Fisheries19Commercial Fisheries19McNeil River Drainage19McNeil River Chum Salmon Stock Status19Mikfik Creek and Lake System21Chenik Creek and Lake System21Sport Fishing22McNeil Lagoon23Fisheries Enhancement23Paint River Fish Ladder23Public Use and Land Management25McNeil River Falls-Mikfik Creek25Kamishak River28Chenik Lake-Creck Area28Bear-Human Conflicts28Land Use Permitting29Mikfik Creek Video Research29Mikfik Creek Video Research29Mikfik Creek Video Research31Trails31COVID-19 Response31Acknowledgments32 | Sex and Age Composition | . 12 |
| Other Wildlife14General Observations14Hunting and Trapping15Brown Bear15Other Species16Fisheries19Commercial Fisheries19McNeil River Drainage19McNeil River Chum Salmon Stock Status19Mikfik Creek and Lake System21Chenik Creek and Lake System21Sport Fishing22Kamishak River22McNeil Lagoon23Fisheries Enhancement23Public Use and Land Management23Public Use and Land Management25Kamishak River28Chenik Lake-Creck Area28Bear-Human Conflicts28Land Use Permitting29Mikfik Creck Video Research29Mikfik Creck Video Research30Sanctuary Administration and Management31Staffing31Trails31CoVID-19 Response31Acknowledgments31Acknowledgments31 | Bear Photo Identification Project | . 13 |
| General Observations14Hunting and Trapping15Brown Bear15Other Species16Fisheries19Commercial Fisheries19McNeil River Drainage19McNeil River Chum Salmon Stock Status19Mikfik Creek and Lake System21Chenik Creek and Lake System21Sport Fishing22Kamishak River22McNeil Lagoon23Pisheries Enhancement23Public Use and Land Management25McNeil River Falls-Mikfik Creek25Kamishak River28Bear-Human Conflicts28Land Use Permitting29Fish and Wildlife Research29McNeil River Brown Bear and Chum Salmon Research30Sanctuary Administration and Management31Trails31CovID-19 Response31Acknowledgments31Acknowledgments31 | | |
| Hunting and Trapping15Brown Bear.15Other Species16Fisheries19Commercial Fisheries.19McNeil River Drainage19McNeil River Chum Salmon Stock Status19Mikfik Creek and Lake System21Chenik Creek and Lake System21Sport Fishing22Kamishak River.22McNeil Lagoon23Pisheries Enhancement23Public Use and Land Management25McNeil River Falls-Mikfik Creek25Kamishak River.28Land Use Permitting29Fish and Wildlife Research29Mikfik Creek Video Research29Mikfik Creek Video Research31Staffing31Volunteers.31Trails31CovID-19 Response31Acknowledgments32 | | |
| Brown Bear15Other Species16Fisheries19Commercial Fisheries19McNeil River Drainage19McNeil River Chum Salmon Stock Status19Mikfik Creek and Lake System21Chenik Creek and Lake System21Sport Fishing22Kamishak River22McNeil Lagoon23Fisheries Enhancement23Public Use and Land Management25McNeil River Fish Ladder25McNeil River Falls-Mikfik Creek25Kamishak River28Bear-Human Conflicts28Land Use Permitting29Fish and Wildlife Research29Mikfik Creek Video Research29McNeil River Brown Bear and Chum Salmon Research30Sanctuary Administration and Management31Trails31COVID-19 Response31Acknowledgments32 | | |
| Other Species16Fisheries19Commercial Fisheries19McNeil River Drainage19McNeil River Chum Salmon Stock Status19Mikfik Creek and Lake System21Chenik Creek and Lake System21Sport Fishing22Kamishak River22McNeil Lagoon23Fisheries Enhancement23Paint River Fish Ladder23Public Use and Land Management25McNeil River Falls-Mikfik Creek25Kamishak River28Chenik Lake-Creek Area28Bear-Human Conflicts29Fish and Wildlife Research29Mikfik Creek Video Research29McNeil River Brown Bear and Chum Salmon Research30Sanctuary Administration and Management31Staffing31Trails31COVID-19 Response31Acknowledgments32 | | |
| Fisheries19Commercial Fisheries19McNeil River Drainage19McNeil River Chum Salmon Stock Status19Mikfik Creek and Lake System21Chenik Creek and Lake System21Sport Fishing22Kamishak River22McNeil Lagoon23Fisheries Enhancement23Public Use and Land Management25Kamishak River28Chenik Lake-Creek Area28Bear-Human Conflicts29Fish and Wildlife Research29Fish and Wildlife Research29McNeil River Brown Bear and Chum Salmon Research30Sanctuary Administration and Management31Staffing31Volunteers31Fish and Wildlife Research31Staffing31COVID-19 Response31Acknowledgments32 | | |
| Commercial Fisheries19McNeil River Drainage19McNeil River Chum Salmon Stock Status19Mikfik Creek and Lake System21Chenik Creek and Lake System21Sport Fishing22Kamishak River22McNeil Lagoon23Fisheries Enhancement23Paint River Fish Ladder23Public Use and Land Management25McNeil River Falls-Mikfik Creek25Kamishak River28Chenik Lake-Creek Area28Bear-Human Conflicts29Land Use Permitting29Fish and Wildlife Research29Mikfik Creek Video Research30Sanctuary Administration and Management31Staffing31Volunteers31Facilities31CoVID-19 Response31Acknowledgments32 | Other Species | . 16 |
| McNeil River Drainage19McNeil River Chum Salmon Stock Status19Mikfik Creek and Lake System21Chenik Creek and Lake System21Sport Fishing22Kamishak River22McNeil Lagoon23Fisheries Enhancement23Paint River Fish Ladder23Public Use and Land Management25McNeil River Falls-Mikfik Creek25Kamishak River28Chenik Lake-Creek Area28Bear-Human Conflicts29Fish and Wildlife Research29Mikfik Creek Video Research29Mikfing31Staffing31Volunteers31Facilities31CoVID-19 Response31Acknowledgments32 | Fisheries | . 19 |
| McNeil River Chum Salmon Stock Status19Mikfik Creek and Lake System21Chenik Creek and Lake System21Sport Fishing22Kamishak River22McNeil Lagoon23Fisheries Enhancement23Paint River Fish Ladder23Public Use and Land Management25McNeil River Falls-Mikfik Creek25Kamishak River28Chenik Lake-Creek Area28Bear-Human Conflicts28Land Use Permitting29Fish and Wildlife Research29McNeil River Brown Bear and Chum Salmon Research30Sanctuary Administration and Management31Volunteers31Facilities31CoVID-19 Response31Acknowledgments32 | | |
| Mikfik Creek and Lake System21Chenik Creek and Lake System21Sport Fishing22Kamishak River22McNeil Lagoon23Fisheries Enhancement23Paint River Fish Ladder23Public Use and Land Management25McNeil River Falls-Mikfik Creek25Kamishak River28Chenik Lake-Creek Area28Bear-Human Conflicts28Land Use Permitting29Fish and Wildlife Research29Mikfik Creek Video Research30Sanctuary Administration and Management31Staffing31Volunteers31Facilities31CoVID-19 Response31Acknowledgments32 | | |
| Chenik Creek and Lake System21Sport Fishing22Kamishak River22McNeil Lagoon23Fisheries Enhancement23Paint River Fish Ladder23Public Use and Land Management25McNeil River Falls-Mikfik Creek25Kamishak River28Chenik Lake-Creek Area28Bear-Human Conflicts28Land Use Permitting29Fish and Wildlife Research29Mikfik Creek Video Research30Sanctuary Administration and Management31Staffing31Volunteers31Facilities31CoVID-19 Response31Acknowledgments32 | McNeil River Chum Salmon Stock Status | . 19 |
| Sport Fishing22Kamishak River22McNeil Lagoon23Fisheries Enhancement23Paint River Fish Ladder23Public Use and Land Management25McNeil River Falls-Mikfik Creek25Kamishak River28Chenik Lake-Creek Area28Bear-Human Conflicts28Land Use Permitting29Fish and Wildlife Research29Mikfik Creek Video Research29McNeil River Brown Bear and Chum Salmon Research30Sanctuary Administration and Management31Staffing31Volunteers31Facilities31CovID-19 Response31Acknowledgments32 | Mikfik Creek and Lake System | . 21 |
| Kamishak River22McNeil Lagoon23Fisheries Enhancement23Paint River Fish Ladder23Public Use and Land Management25McNeil River Falls-Mikfik Creek25Kamishak River28Chenik Lake-Creek Area28Bear-Human Conflicts28Land Use Permitting29Fish and Wildlife Research29Mikfik Creek Video Research29Mikfik Creek Video Research30Sanctuary Administration and Management31Staffing31Volunteers31Facilities31CoVID-19 Response31Acknowledgments32 | Chenik Creek and Lake System | . 21 |
| McNeil Lagoon23Fisheries Enhancement23Paint River Fish Ladder23Public Use and Land Management25McNeil River Falls-Mikfik Creek25Kamishak River28Chenik Lake-Creek Area28Bear-Human Conflicts28Land Use Permitting29Fish and Wildlife Research29Mikfik Creek Video Research29McNeil River Brown Bear and Chum Salmon Research30Sanctuary Administration and Management31Staffing31Volunteers31Facilities31Camp31COVID-19 Response31Acknowledgments32 | Sport Fishing | . 22 |
| Fisheries Enhancement23Paint River Fish Ladder23Public Use and Land Management25McNeil River Falls–Mikfik Creek25Kamishak River28Chenik Lake–Creek Area28Bear-Human Conflicts28Land Use Permitting29Fish and Wildlife Research29Mikfik Creek Video Research29Mikfik Creek Video Research29Mikfing30Sanctuary Administration and Management31Staffing31Volunteers31Facilities31CoVID-19 Response31Acknowledgments32 | Kamishak River | . 22 |
| Paint River Fish Ladder23Public Use and Land Management25McNeil River Falls-Mikfik Creek25Kamishak River28Chenik Lake-Creek Area28Bear-Human Conflicts28Land Use Permitting29Fish and Wildlife Research29Mikfik Creek Video Research29McNeil River Brown Bear and Chum Salmon Research30Sanctuary Administration and Management31Volunteers31Facilities31Camp31COVID-19 Response31Acknowledgments32 | 6 | |
| Public Use and Land Management25McNeil River Falls-Mikfik Creek25Kamishak River28Chenik Lake-Creek Area28Bear-Human Conflicts28Land Use Permitting29Fish and Wildlife Research29Mikfik Creek Video Research29McNeil River Brown Bear and Chum Salmon Research30Sanctuary Administration and Management31Volunteers31Facilities31Trails31Camp31COVID-19 Response31Acknowledgments32 | | |
| McNeil River Falls-Mikřik Creek25Kamishak River28Chenik Lake-Creek Area28Bear-Human Conflicts28Land Use Permitting29Fish and Wildlife Research29Mikfik Creek Video Research29McNeil River Brown Bear and Chum Salmon Research30Sanctuary Administration and Management31Staffing31Volunteers31Facilities31COVID-19 Response31Acknowledgments32 | Paint River Fish Ladder | . 23 |
| Kamishak River.28Chenik Lake-Creek Area28Bear-Human Conflicts.28Land Use Permitting.29Fish and Wildlife Research29Mikfik Creek Video Research29McNeil River Brown Bear and Chum Salmon Research30Sanctuary Administration and Management31Staffing.31Volunteers.31Facilities31Covincers.31Covincers.31Acknowledgments.32 | Public Use and Land Management | . 25 |
| Chenik Lake-Creek Area28Bear-Human Conflicts28Land Use Permitting29Fish and Wildlife Research29Mikfik Creek Video Research29McNeil River Brown Bear and Chum Salmon Research30Sanctuary Administration and Management31Staffing31Volunteers31Facilities31CoVID-19 Response31Acknowledgments32 | | |
| Bear-Human Conflicts.28Land Use Permitting.29Fish and Wildlife Research.29Mikfik Creek Video Research.29McNeil River Brown Bear and Chum Salmon Research.30Sanctuary Administration and Management.31Staffing.31Volunteers.31Facilities31Trails.31COVID-19 Response.31Acknowledgments.32 | Kamishak River | . 28 |
| Land Use Permitting.29Fish and Wildlife Research.29Mikfik Creek Video Research.29McNeil River Brown Bear and Chum Salmon Research.30Sanctuary Administration and Management.31Staffing.31Volunteers.31Facilities31Trails.31COVID-19 Response.31Acknowledgments.32 | Chenik Lake–Creek Area | . 28 |
| Fish and Wildlife Research29Mikfik Creek Video Research29McNeil River Brown Bear and Chum Salmon Research30Sanctuary Administration and Management31Staffing31Volunteers31Facilities31Trails31CoVID-19 Response31Acknowledgments32 | Bear-Human Conflicts | . 28 |
| Mikfik Creek Video Research29McNeil River Brown Bear and Chum Salmon Research30Sanctuary Administration and Management31Staffing31Volunteers31Facilities31Trails31CoVID-19 Response31Acknowledgments32 | Land Use Permitting | . 29 |
| McNeil River Brown Bear and Chum Salmon Research30Sanctuary Administration and Management31Staffing31Volunteers31Facilities31Trails31Camp31COVID-19 Response31Acknowledgments32 | Fish and Wildlife Research | . 29 |
| Sanctuary Administration and Management.31Staffing31Volunteers.31Facilities31Trails.31Camp.31COVID-19 Response31Acknowledgments.32 | Mikfik Creek Video Research | . 29 |
| Staffing31Volunteers31Facilities31Trails31Camp31COVID-19 Response31Acknowledgments32 | McNeil River Brown Bear and Chum Salmon Research | . 30 |
| Staffing31Volunteers31Facilities31Trails31Camp31COVID-19 Response31Acknowledgments32 | Sanctuary Administration and Management | . 31 |
| Facilities31Trails31Camp31COVID-19 Response31Acknowledgments32 | | |
| Trails31Camp.31COVID-19 Response31Acknowledgments32 | • | |
| Camp | Facilities | . 31 |
| COVID-19 Response | Trails | . 31 |
| Acknowledgments | Camp | . 31 |
| 5 | COVID-19 Response | . 31 |
| 5 | Acknowledgments | . 32 |
| | References Cited | |

List of Figures

| Figure 1. Location of the McNeil River State Game Sanctuary and McNeil River State Game Refuge in Southwest Alaska |
|---|
| Figure 2. Historic hourly index counts (annual mean of 7 highest daily counts) of brown bears at McNeil River falls, McNeil River State Game Sanctuary, Alaska, 1993–2020 |
| Figure 3. Daily and hourly index counts of brown bears at McNeil River falls, McNeil River State Game Sanctuary, Alaska, 2020 compared to 1993–2020 historical mean |
| Figure 4. Annual number of individual brown bears observed, bear use days, and index counts compared to bear composition, McNeil River State Game Sanctuary, Alaska, 1993–2020 10 |
| Figure 5. Brown bear harvest from areas surrounding the McNeil River State Game Sanctuary and McNeil River State Game Refuge, Alaska, 1980–2017, presented by 2-year hunt period. Harvest was from these Game Management Units/Uniform Coding Units: 9A/201, 301, 401, 501; 9B/301; and 9C/101, 201, 301, 601, 702, and 703. Even and odd regulatory year seasons are combined (a regulatory year begins 1 July and ends 30 June, e.g., regulatory year 1980 = 1 July 1980–30 June 1981). |
| Figure 6. McNeil River chum salmon escapement 1976–2020, McNeil River State Game Sanctuary, Alaska |

List of Tables

| Table 1. High hourly index counts of brown bears at McNeil River State Game Sanctuary, Alaska, 2000–2020. (Underlined bold numbers = 7 highest hourly counts/season used for index.) 5 |
|---|
| Table 2. Composition of brown bears observed at McNeil River State Game Sanctuary, Alaska,1993–2020.11 |
| Table 3. Bear use days at McNeil River State Game Sanctuary, 2020 12 |
| Table 3. Reported harvests of selected big game and furbearer species within and around McNeil River State Game Sanctuary (MRSGS) and McNeil River State Game Refuge (MRSGR), Alaska, regulatory years ^a 2000–2019 |
| Table 4. Escapement estimates of salmon into Mikfik Lake and McNeil River, McNeil River State Game Sanctuary, Alaska, 2020. |
| Table 5. Visitor use and sport fish harvest reported from Kamishak River drainages, McNeilRiver State Game Sanctuary, Alaska, 2019.23 |
| Table 7. Visitor use at McNeil River State Game Sanctuary and McNeil River State GameRefuge, Alaska, 1984–2020.27 |

List of Appendices

| Appendix A. Daily wildlife observations during 2020, McNeil River State Game Sanctuary, | |
|--|-----|
| Alaska | 34 |
| Appendix B. 2020 daily escapement through CIAA Paint River Fish Ladder, McNeil River Sta | ite |
| Game Sanctuary, Alaska | 51 |

Executive Summary

The McNeil River State Game Sanctuary (MRSGS) and McNeil River State Game Refuge (MRSGR) were created by the Alaska State Legislature in 1967 and 1991, respectively. The sanctuary was established primarily to provide permanent protection for brown bears (*Ursus arctos*) and other fish and wildlife populations and their habitats, and to maintain and enhance the unique bear-viewing opportunities within the sanctuary. The refuge was established for similar reasons, and human use in the refuge is managed to maintain and enhance the bear-viewing opportunities within the adjoining sanctuary.

The sanctuary supports the largest gathering of brown bears in the world, as they congregate to feed on migrating salmon. The Alaska Department of Fish and Game (ADF&G) operates a world-renowned bear-viewing program in the sanctuary at McNeil River and at nearby Mikfik Creek. This report provides a summary of the status of brown bears and other fish and wildlife resources within the sanctuary and refuge, the bear viewing program, known public use, land status and management issues, and the effects of fishing and fishery enhancement activities on these resources.

The bear index count numbers at McNeil River falls, the primary bear gathering and viewing location, averaged 34 bears; while below the historic average of 40.8 bears and lower than the averages of the last 3 years, bear viewing was still considered good this season. Staff observed 115 individual bears this season, which spent a total of 2,468 days within the sanctuary (bear use days) for the full 7 June–25 August season. Both indices were above their long-term averages of 94.7 individual bears (1976–2019) and 2,106 bear use days (1980–2019).

The bear-viewing program at MRSGS attracted 1,211 applicants from 17 different countries, who vied for 185 guided permits and 57 standby permits allocated through a lottery. Fifty-six percent of applicants were Alaska residents and 44% were nonresidents. Due to COVID-19 travel restrictions the 169 permits issued were distributed to 89% Alaska residents and 11% nonresidents: instead of the normal 65%–35% regulatory distribution. The 153 participants who used their permits all came from the United States. The MRSGS bear viewing and permit program generated \$79,911.00 for the 2020 season, which is ultimately allocated to the state's Fish and Game Fund.

The 2020 cumulative McNeil River chum salmon (*Onchorynchus keta*) aerial survey escapement index was estimated at 8,850 fish, below the sustainable escapement goal (SEG) range of 24,000–48,000. The 2020 run timing of McNeil River chum salmon was earlier than the historic average. ADF&G–Division of Commercial Fisheries, continued working on a remote video project designed to estimate bear predation on chum salmon at McNeil River falls.

During 2020 the Cook Inlet Aquaculture Association (CIAA) opened the Paint River fish ladder from 17 June through 26 September for potential salmon colonization. CIAA also had 2 staff persons on site and video weir operation at the Paint River ladder site for the duration of the season. The video fish enumeration system documented escapement of 4,893 coho, 17 pink, and 131 chum salmon colonizing the system.

A total of 11 ADF&G special areas permits, and 12 ADF&G commercial access permits were issued during 2020. These included the special areas and commercial access permits issued to commercial transport companies in the McNeil River, Paint River, Kamishak River, and Chenik Creek areas. There were no mineral resource developments or activities permitted or reported to the department within MRSGS or MRSGR during 2020. The Pebble Mine project, which is making its way through the federal permitting process, has the potential for impacts to wildlife resources, management, and public uses within the MRSGR and MRSGS. ADF&G staff are working within the Army Corps of Engineers (ACOE) process to identify and attempt to address MRSGS/SGR issues and concerns.

* * *

Introduction

McNeil River, located in southwestern Alaska (Fig. 1), supports the world's largest congregation of brown bears (*Ursus arctos*). The Alaska State Legislature established the McNeil River State Game Sanctuary (MRSGS) in 1967 to 1) provide permanent protection for brown bears and other fish and wildlife populations and their habitats so that these resources may be preserved for scientific, aesthetic, and educational purposes; 2) manage human use and activities in a way that is compatible with the permanent protection of brown bears and other purposes described in 1 above and to maintain and enhance the unique bear-viewing opportunities within the sanctuary; and 3 provide opportunities that are compatible with 1 above for wildlife viewing, fisheries enhancement, fishing, temporary safe anchorage, and other activities (AS 16.20.162(a)). Hunting, trapping, and mineral entry are prohibited in the sanctuary.

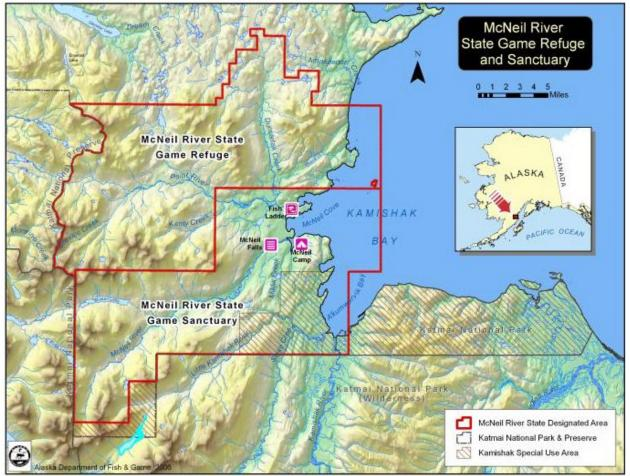


Figure 1. Location of the McNeil River State Game Sanctuary and McNeil River State Game Refuge in Southwest Alaska.

The sanctuary was expanded and the adjoining McNeil River State Game Refuge (MRSGR) was created in 1991; however, implementation of this legislation was delayed until January 1993 when the commissioner of the Alaska Department of Fish and Game (ADF&G) certified the

newly constructed Paint River fish ladder as operational. The refuge was created for purposes like those of the sanctuary; however, hunting and trapping are allowed in the refuge at the discretion of the Alaska Board of Game (AS 16.20.041). Additionally, human use in the refuge is managed to maintain and enhance the unique bear-viewing opportunities within the adjoining sanctuary. Mineral entry in the refuge is permitted.

This report provides a summary of the status of brown bears and other fish and wildlife resources within the sanctuary and refuge, the bear viewing program, known public use, land status and management issues, and the effects of fishing and fishery enhancement activities on these resources. A condensed version of this report is submitted annually to the Alaska State Legislature by the commissioner of the department, as required by the sanctuary and refuge enabling legislation (AS 16.20.041(f) and AS 16.20.162(f), respectively).

Wildlife

BROWN BEAR MONITORING PROGRAM

MRSGS and MRSGR encompass approximately 388 mi². The department does not conduct bear surveys or have bear use data on the entirety of the sanctuary or refuge. Most of the brown bear monitoring and use data relate to the bear-viewing program centered at McNeil River falls, lower McNeil River, and the Mikfik Creek area. Some additional information is provided through self-reporting by commercial sport fish and bear-viewing guide services that operate within MRSGS and MRSGR. Monitoring and reporting statistics and subsequent management decisions are based on data gathered as part of the McNeil River bear-viewing program at the McNeil River falls–Mikfik Creek area.

The number of bears at McNeil River fluctuates daily and annually. Variability in bear use may be influenced by various factors, including food availability, the strength and timing of salmon runs in McNeil River and surrounding river systems, changes in the regional bear population, and human-caused disturbance and mortalities. A public advisory committee assisted the department with the development of sanctuary and refuge operational management plans in 1993. It was concluded that managers needed a consistent and reliable method for monitoring fluctuations in the number of bears at McNeil River falls. This information allows for proper management of the sanctuary in accordance with its legislative purposes. The department uses 3 different indices to monitor bear use at MRSGS: hourly index counts (the average of the 7 highest hourly counts each season at McNeil River falls), individual counts (the minimum number of individual bears observed during the season), and bear use days (the sum of the number of days each individual bear was present).

Overall bear viewing at McNeil River State Game Sanctuary was good in 2020(Figure 3). While viewing at McNeil River falls in July was below average, viewing during June and August were above average. June viewing yielded a mean of 27 individual brown bears per day; with 20–40 viewable per day throughout most of June. Four brown bears were observed fishing at McNeil River falls on 22 June and staff started regularly guiding visitors to the falls by 28 June, viewing 11–19 bears fishing there in the last days of June. Primary viewing at McNeil River falls continued through mid-July, with 5–50 individual bears observed there per day. After 17 July viewing switched to a combination of lower river/lagoon and McNeil River falls viewing for the

remainder of the season. The mean number of bears observed per day for the months of July and August were 42 and 19, respectively. Family groups using the lagoon, spit, tidal flats, and nearby sedge meadows continued to provide good bear viewing from camp in June and July.

Hourly index counts were slightly above average June through mid-July; below average in the second half of July; and above average in the second half of August. The 115 individual bears identified using MRSGS during the 2020 season is about 21% higher than the long-term average of 95 bears (1976–2019). Bear use days at McNeil River falls (874) were below average; however, total bear use days for the full season (2,468) were higher than average. We believe the above average annual individual bear count, the above average bear use days in June and August and lower use at McNeil River falls during the second half of July were the result of bears visiting the sanctuary but then moving on to other areas, likely due to low chum salmon escapement and low flows within McNeil River, and strong salmon runs in other area streams such as the Bruin, and the Big and Little Kamishak rivers. Details on each of the indices for 2020 are presented below.

Hourly Index Counts

The index count monitoring program involves counting all bears in view once each hour during the viewing day to develop an index of bear-viewing quality. Prior to 2011, these index counts were done only from the viewing pad at McNeil River falls each hour from 15 July through 5 August. Since 2011, staff have implemented these hourly counts throughout the bear viewing day at all locations for the entire season in order to gather additional data on bear use and the quality of bear viewing at other locations in addition to the McNeil River falls viewing pad. The number of hourly counts that occur from year to year is variable due to the changing and opportunistic nature of the daily bear-viewing schedule. To obtain the index, only counts between 11:00 a.m. and 8:00 p.m. are used in the analyses and cubs are excluded from the overall count numbers. While viewing cubs enhances the bear-viewing experience, cubs are more prone to mortality and may not return in future years; therefore, they are not included in the index averages until they mature. The average of the 7 highest hourly counts for the season is then calculated for the index.

During 2014–2015 a review of historical data and newer data gathered since 2011 revealed several factors that affect the index counts traditionally gathered at the falls viewing pad. For example, variations in the fish runs and high-water events affect the number of bears present at the falls. Thus the 7 highest hourly counts do not always fall during the traditional 15 July–5 August period; this can skew the index toward a lower number in some years, if only the 15 July–5 August period is considered. Additionally, the practice of not including cubs in these index counts and the range of viewing hours used were not consistently applied over the years. And finally, the Shewhart-CUSUM control monitoring scheme used to assess if the index number is within normal variation has not accounted for yearly variations in bear numbers.

In order to address these issues, ADF&G staff reviewed historical data and the Shewhart-CUSUM control monitoring scheme and determined that changes were needed to develop a more accurate index. Consequently, historical data were reanalyzed to apply the following rules, consistent with current approaches:

- 1. Hourly counts between 11:00 and 20:00 from McNeil River pad during 1 July–5 August are included (except that prior to 2005 counts began 15 July)
- 2. Cubs are not included in analysis.
- 3. The 7 highest hourly counts are averaged to yield the index number.
- 4. The Shewhart-CUSUM analysis incorporates a cumulative mean value of the 7 highest counts and uses an error of 2 standard deviations as the lower limit that would indicate a potential issue with viewing at McNeil River falls.

Data presented in Table 1 and Figure 2 represent data revised after having consistently applied these rules across all years.

Review of the 2020 hourly index counts for each day of the 2020 season showed about average viewing numbers for June through mid-July and early August, with below average numbers the latter half of July and above average numbers for the latter half of August (Table 1, Fig. 3).

In 2020 the highest hourly count, of 38 bears, was seen at McNeil River falls on 10 July. The index average (average of the 7 highest hourly counts) for the season of 34 bears was below the historical average of 40.8 bears, as were all 7 of the high hourly counts used to compute the average. All 7 of the highest counts used in computing the index occurred between 4 and 13 July, outside the historical 15 July–5 August window. Bear hourly index count numbers for 2020 were above the low levels observed in 2016 (29.3); but below numbers observed 2017–2019. The 2020 average of 34 bears was lower than the annual average for the past 5 years (2015–2019) of 40.2 bears.

Individual Counts

A second method of monitoring bear use and the quality of the bear-viewing program at MRSGS is tallying the number of individually identifiable bears (adults, subadults, and cubs) observed by sanctuary staff daily and throughout the season (Fig. 4, Table 2). Using unique identifying characteristics such as sex, age, size and shape, maternal status, claw color, scars, coat color, and behavior, a record of individually identifiable bears visiting the sanctuary has been documented every year since 1976. This monitoring method records the presence of an individual bear within MRSGS, if observed during viewing, on a daily basis. While it does not provide the true count of all bears present at MRSGS, it does provide an additional index in evaluating overall bear use of the sanctuary and the quality of the bear-viewing program. Only individual bears that are known or recorded a minimum of 3 times are included in this count. Hence, this method provides an inherently conservative estimate.

There were 115 individual bears identified at MRSGS during the 2020 season (Table 2). This is about 21% higher than the long-term (1976–2019) average of 95.0 bears. Since 1976 the lowest count has been 58 (1976) and the highest 144 (1997).

| Date | 2001 | 2002 | 2003 | 2004 | 2005 | 2006 | 2007 | 2008 | 2009 | 2010 | 2011 | 2012 | 2013 | 2014 | 2015 | 2016 | 2017 | 2018 | 2019 | 2020 | 2001 to 2020 MEAN |
|--------|------|------|------|------|------|------|------|------|------|------|------|------|------|-----------|------|-----------|------|------|------|------|----------------------------|
| 7-Jun | | | | | | | | | | | 3 | 5 | 4 | 8 | 5 | 2 | 2 | 6 | 10 | 8 | 5.00 |
| 8-Jun | | | | | | | | | | | 8 | 5 | 4 | 4 | 3 | 1 | 3 | 6 | 8 | 7 | 4.67 |
| 9-Jun | | | | | | | | | | | 5 | 7 | 4 | 3 | 2 | 2 | 4 | 4 | 7 | 9 | 4.22 |
| 10-Jun | | | | | | | | | | | 6 | 8 | 5 | 5 | 2 | 2 | 9 | 4 | 8 | 8 | 5.44 |
| 11-Jun | | | | | | | | | | | 5 | 10 | 7 | 4 | 10 | 2 | 6 | 3 | 8 | 6 | 6.11 |
| 12-Jun | | | | | | | | | | | 5 | 10 | 7 | 5 | 7 | 4 | 3 | 4 | 10 | 10 | 6.11 |
| 13-Jun | | | | | | | | | | | 4 | 14 | 4 | 3 | 6 | 2 | 6 | 6 | 6 | 8 | 5.67 |
| 14-Jun | | | | | | | | | | | 10 | 8 | 6 | 4 | 3 | 2 | 3 | 4 | 8 | 12 | 5.33 |
| 15-Jun | | | | | | | | | | | 4 | 7 | 7 | 6 | 4 | 1 | 4 | 1 | 10 | 12 | 4.89 |
| 16-Jun | | | | | | | | | | | 10 | 12 | 4 | 3 | 4 | 5 | 5 | 7 | 12 | 11 | 6.89 |
| 17-Jun | | | | | | | | | | | 11 | 8 | 9 | 4 | 7 | 4 | 4 | 7 | 16 | 8 | 7.78 |
| 18-Jun | | | | | | | | | | | 13 | 9 | 2 | 7 | 4 | 4 | 5 | 3 | 12 | 13 | 6.56 |
| 19-Jun | | | | | | | | | | | 12 | 13 | 3 | 5 | 7 | 4 | 4 | 5 | 13 | 9 | 7.33 |
| 20-Jun | | | | | | | | | | | 10 | 22 | 5 | 5 | 5 | 6 | 9 | 6 | 11 | 14 | 8.78 |
| 21-Jun | | | | | | | | | | | 13 | 22 | 9 | 5 | 6 | 4 | 7 | 8 | 9 | 21 | 9.22 |
| 22-Jun | | | | | | | | | | | 11 | 18 | 5 | 1 | 3 | 4 | 5 | 9 | 10 | 11 | 7.33 |
| 23-Jun | | | | | | | | | | | 8 | 16 | 9 | 6 | 5 | 8 | 6 | 15 | 11 | 12 | 9.33 |
| 24-Jun | | • | | | | | | | | r | 4 | 16 | 5 | 9 | 6 | 7 | 6 | 9 | 14 | 7 | 8.44 |
| 25-Jun | | | | | | | | | | - | 7 | 11 | 6 | 14 | 11 | 10 | 8 | 10 | 10 | 11 | 9.67 |
| 26-Jun | | | | | | | | | | | 12 | 11 | 11 | 12 | 12 | 15 | 3 | 10 | 17 | 10 | 11.44 |
| 27-Jun | | | | | | | | | | - | 14 | 7 | 6 | 17 | 14 | 20 | 7 | 2 | 13 | 13 | 11.11 |
| 28-Jun | | | | | | | | | | | 6 | 8 | 3 | 22 | 5 | 25 | 12 | 6 | 11 | 12 | 10.89 |
| 29-Jun | | | | | | | | | | | 18 | 6 | 9 | 28 | 12 | 20 | 15 | 12 | 12 | 12 | 14.67 |
| 30-Jun | · | · | | | 11 | | | | | | 21 | 11 | 7 | 18 | 18 | 25 | 19 | 16 | 16 | 15 | 16.20 |
| 1-Jul | | | | | | 1 | | | 13 | 7 | 18 | | 14 | <u>38</u> | 19 | <u>27</u> | 28 | 17 | 26 | 21 | 18.91 |
| 2-Jul | | | | | 13 | | | | 14 | 14 | 18 | | 17 | 35 | 18 | <u>27</u> | 16 | 22 | 26 | 23 | 20.00 |

Table 1. High hourly index counts of brown bears at McNeil River State Game Sanctuary, Alaska, 2000–2020. (Underlined bold numbers = 7 highest hourly counts/season used for index.)

| Date | 2001 | 2002 | 2003 | 2004 | 2005 | 2006 | 2007 | 2008 | 2009 | 2010 | 2011 | 2012 | 2013 | 2014 | 2015 | 2016 | 2017 | 2018 | 2019 | 2020 | 2001 to 2020 MEAN |
|------------------|-----------------|-----------------|-----------------|-----------------|-----------------|-----------------|-----------------|-----------------|-----------------|-----------------|-----------------|-----------------|-----------------|-----------|-----------------|-----------|-----------|-----------------|-----------|-----------|----------------------------|
| 3-Jul | | | | | | | | 3 | 16 | 16 | 17 | 20 | 18 | 30 | 15 | 24 | 23 | 28 | <u>35</u> | 23 | 20.42 |
| 4-Jul | | | | | 16 | 3 | | | 15 | 26 | 13 | 20 | 30 | <u>44</u> | 18 | 26 | 31 | 20 | 21 | <u>31</u> | 21.77 |
| 5-Jul | | | | | 20 | 12 | 4 | 9 | 15 | 27 | 14 | 18 | 28 | <u>37</u> | 17 | 18 | 35 | 32 | <u>31</u> | 28 | 21.13 |
| 6-Jul | | | | | 20 | 12 | 4 | 8 | 19 | 19 | 10 | | 27 | 28 | 31 | 24 | 32 | 38 | <u>34</u> | <u>32</u> | 21.86 |
| 7-Jul | | | | | <u>22</u> | 18 | | 16 | 21 | 27 | 12 | 13 | 26 | 33 | 24 | <u>29</u> | 36 | 39 | <u>36</u> | <u>36</u> | 25.14 |
| 8-Jul | | | | | 21 | 14 | 4 | 10 | 25 | | 24 | 25 | 35 | <u>47</u> | <u>38</u> | <u>29</u> | 33 | <u>45</u> | <u>35</u> | 25 | 27.50 |
| 9-Jul | | | | | <u>25</u> | 15 | | 14 | 26 | | 27 | 41 | 34 | <u>48</u> | <u>33</u> | <u>33</u> | <u>48</u> | <u>47</u> | <u>38</u> | <u>33</u> | 33.00 |
| 10-Jul | | | | | <u>23</u> | 21 | | 14 | 33 | 17 | 31 | <u>45</u> | 36 | 7 | <u>47</u> | 25 | <u>46</u> | 39 | <u>40</u> | <u>38</u> | 29.00 |
| 11-Jul | | | | 15 | <u>28</u> | 18 | 11 | 17 | 28 | 27 | 30 | 37 | 45 | 7 | <u>33</u> | <u>30</u> | <u>54</u> | 38 | 30 | <u>32</u> | 28.00 |
| 12-Jul | | | | 10 | <u>24</u> | 19 | 17 | 24 | 32 | 33 | 33 | 0 | <u>49</u> | 16 | 30 | 24 | <u>41</u> | 37 | 27 | 23 | 26.00 |
| 13-Jul | | | | <u>20</u> | <u>28</u> | 26 | 20 | 22 | 25 | 30 | 40 | 36 | <u>50</u> | 28 | 28 | <u>30</u> | 40 | 25 | 30 | <u>36</u> | 29.88 |
| 14-Jul | | | | <u>20</u> | 21 | <u>34</u> | 21 | 18 | 27 | 42 | 42 | 40 | <u>48</u> | 32 | 31 | 21 | 35 | 27 | 27 | 25 | 30.38 |
| 15-Jul | 25 | <u>30</u> | <u>36</u> | 19 | 19 | <u>31</u> | 29 | 25 | <u>41</u> | 54 | <u>50</u> | <u>48</u> | <u>57</u> | <u>40</u> | <u>31</u> | 23 | <u>47</u> | 40 | 18 | 22 | 34.46 |
| 16-Jul | <u>39</u> | 26 | 27 | 24 | 19 | <u>31</u> | <u>35</u> | 32 | 34 | <u>64</u> | <u>54</u> | <u>50</u> | 39 | <u>36</u> | 23 | 20 | <u>47</u> | 34 | 26 | 25 | 34.00 |
| 17-Jul 18-Jul | <u>40</u> | 28 | <u>32</u> | <u>20</u> 21 | 21 | <u>31</u> | 32 | 28 | <u>35</u> | 53 | 42 | <u>63</u> | <u>44</u> | 29 | 31 | 22 15 | 37 | <u>65</u> | 21 | 20 | 35.04 |
| 18-Jul 19-Jul | <u>40</u> 35 | <u>31</u> 31 | <u>31</u> 31 | <u>21</u> 25 | <u>19</u> 20 | 30 33 | <u>37</u> 29 | <u>37</u> 38 | <u>34</u> 39 | <u>54</u> 70 | <u>64</u> 75 | <u>66</u> 62 | <u>51</u> 50 | 23 25 | <u>30</u> 24 | 13 | 25 | <u>54</u> 59 | 22 | 28 25 | <u>34.96</u> 39.38 |
| 20-Jul | 37 | 26 | <u> </u> | 23 | <u>20</u> | <u>33</u> 37 | <u>42</u> | 42 | <u> </u> | 54 | <u>62</u> | 43 | <u> </u> | 23 | 36 | 15 | 32 | <u>55</u> | 27 1 | 21 | 35.37 |
| 20 Jul 21-Jul | 39 | 36 | 21 | 19 | 11 | 21 | 40 | 40 | 21 | <u>70</u> | 65 | 35 | 42 | 19 | 32 | 12 | 28 | 38 | 13 | 25 | 31.70 |
| 22-Jul | 32 | 21 | 26 | 18 | 16 | 24 | 34 | 42 | 10 | 54 | 60 | 24 | 41 | 12 | 25 | 13 | 38 | 41 | 11 | 24 | 30.00 |
| 23-Jul | 30 | 33 | 23 | 15 | 16 | 31 | 30 | 41 | 14 | 50 | 47 | 32 | 36 | 11 | 17 | 8 | 35 | 47 | 13 | 21 | 30.63 |
| 24-Jul | 42 | 30 | 16 | 18 | 12 | 26 | 21 | 40 | 25 | 32 | 37 | 21 | 45 | 9 | 14 | 5 | 47 | 16 | 12 | 17 | 27.26 |
| 25-Jul | 33 | 28 | 18 | 11 | 2 | 27 | 29 | 51 | <u>40</u> | 21 | 39 | 26 | 35 | 7 | 14 | 4 | 41 | 22 | 11 | 10 | 26.44 |
| 26-Jul | 24 | 24 | 16 | 7 | 6 | 25 | <u>36</u> | <u>49</u> | 21 | 41 | 38 | 31 | 33 | 9 | 7 | 3 | 27 | 17 | 6 | 9 | 25.89 |
| 27-Jul | 29 | 20 | 20 | 6 | 5 | 31 | <u>33</u> | 34 | 30 | <u>62</u> | 26 | 20 | 24 | 8 | 8 | 4 | 23 | 22 | 3 | 11 | 25.37 |
| 28-Jul | 23 | 26 | 12 | 10 | 6 | 27 | 33 | 35 | 32 | 49 | 43 | 26 | 15 | 9 | 8 | 3 | 18 | 21 | 15 | 13 | 23.74 |
| 29-Jul | 20 | <u>30</u> | 14 | 9 | 6 | 25 | 29 | <u>42</u> | 33 | 44 | 45 | 25 | 11 | 12 | 7 | 4 | 16 | 19 | 13 | 11 | 22.74 |
| 30-Jul | 15 | 23 | 14 | 8 | 8 | 20 | 17 | 33 | 29 | 35 | 38 | 18 | 10 | 7 | 8 | 3 | 16 | 19 | 19 | 9 | 20.52 |

| Date | 2001 | 2002 | 2003 | 2004 | 2005 | 2006 | 2007 | 2008 | 2009 | 2010 | 2011 | 2012 | 2013 | 2014 | 2015 | 2016 | 2017 | 2018 | 2019 | 2020 | 2001 to 2020 MEAN |
|--------------------|------|------|------|------|------|------|------|------|------|------|------|------|------|------|------|------|------|------|------|------|----------------------------|
| 31-Jul | 11 | 25 | 11 | 10 | 7 | 20 | 22 | 35 | 18 | 31 | 24 | 19 | 7 | 7 | 12 | 3 | 19 | 18 | 9 | 5 | 18.11 |
| 1-Aug | 7 | 21 | 9 | 8 | , | 12 | 15 | 30 | 14 | 23 | 22 | 14 | 3 | 4 | 8 | 3 | 17 | 12 | 11 | 7 | 15.38 |
| 2-Aug | 5 | 19 | 11 | 9 | | 11 | 13 | 18 | 10 | 28 | 11 | 10 | 3 | 5 | 8 | 2 | 12 | 17 | 7 | 10 | 13.27 |
| 3-Aug | 3 | 15 | 5 | 8 | | 10 | 16 | 19 | 8 | 19 | 7 | 9 | 5 | 3 | 6 | 3 | 14 | 16 | 12 | 5 | 12.13 |
| 4-Aug | 3 | 9 | | 4 | · | 10 | 14 | 19 | _ | 12 | 5 | 10 | 3 | 6 | 4 | 2 | 9 | 12 | 12 | 12 | 9.05 |
| 5-Aug | 4 | 8 | 6 | 5 | | 6 | 7 | 18 | 9 | 19 | 9 | 11 | 6 | 5 | 4 | 1 | 12 | 7 | 8 | 7 | 8.68 |
| 6-Aug | | | | | • | | | | | | 8 | 13 | 3 | 4 | 5 | 1 | 13 | 10 | 12 | 7 | 7.67 |
| 7-Aug | | | | | | | | | | | 7 | 15 | 3 | 3 | 4 | 2 | 14 | 8 | 7 | 8 | 7.00 |
| 8-Aug | | | | · | | | · | | | ļ | 6 | 10 | 3 | 7 | 2 | 1 | 15 | 8 | 10 | 9 | 6.89 |
| 9-Aug | | | | | | | | | | | 5 | 7 | 6 | 3 | 5 | 1 | 5 | 8 | 12 | 7 | 5.78 |
| 10-Aug | | | | | | | | | | | 7 | 5 | 5 | 2 | 4 | 2 | 14 | 10 | 8 | 7 | 6.33 |
| 11-Aug | | | | | | | | | | | 6 | 2 | 0 | 1 | 7 | 1 | 6 | 5 | 9 | 4 | 4.11 |
| 12-Aug | | | | | | | | | | | 8 | 4 | 2 | 1 | 3 | 4 | 12 | 12 | 6 | 5 | 5.78 |
| 13-Aug | | | | | | | | | | | 6 | 3 | 2 | 1 | 4 | 0 | 7 | 3 | 6 | 6 | 3.56 |
| 14-Aug | | | | | | | | | | | 7 | 4 | 2 | 2 | 5 | 2 | 9 | 9 | 10 | 8 | 5.56 |
| 15-Aug | | | | | | | | | | | 7 | 5 | 2 | 1 | 2 | 2 | 8 | 6 | 7 | 8 | 4.44 |
| 16-Aug | | | | | | | | | | | 8 | 3 | 1 | 1 | 5 | 1 | 5 | 7 | 6 | 9 | 4.11 |
| 17-Aug | | | | | | | | | | | 5 | 3 | 1 | 1 | 1 | 1 | 6 | 4 | 6 | 7 | 3.11 |
| 18-Aug | | | | | | | | | | | 7 | 3 | 2 | 2 | 3 | 1 | 6 | 3 | 7 | 9 | 3.78 |
| 19-Aug | | | | | | | | | | | 2 | 4 | 2 | 0 | 2 | 3 | 7 | 2 | 3 | 12 | 2.78 |
| 20-Aug | | | | | | | | | | | 3 | 2 | 1 | 0 | 2 | 3 | 7 | 4 | 5 | 12 | 3.00 |
| 21-Aug | | | | | | | | | | | 2 | 3 | 1 | 1 | 3 | 1 | 7 | 5 | 6 | 6 | 3.22 |
| 22-Aug | | | | | | | | | | | 4 | 2 | 2 | 1 | 1 | 2 | 7 | 2 | 2 | 13 | 2.56 |
| 23-Aug | | | | | | | | | | | 4 | 2 | 2 | 2 | 1 | 3 | 5 | 8 | 2 | 11 | 3.22 |
| 24-Aug | | | | | | | | | | | 3 | 4 | 3 | 1 | 1 | 2 | 3 | 5 | 6 | 7 | 3.11 |
| 25-Aug | | | | | | | | | | | 3 | 2 | 0 | 2 | 2 | 1 | 1 | 6 | 7 | 9 | 2.67 |
| Mean of 7 Daily | | | | | | | | | | | | | | | | | | | | | |
| Highs | 38.9 | 31.6 | 30.3 | 21.7 | 24.6 | 32.6 | 36.7 | 43.9 | 37.6 | 61.1 | 61.4 | 53.9 | 50.0 | 41.4 | 35.7 | 29.3 | 47.1 | 53.1 | 35.6 | 34.0 | 40.06 |

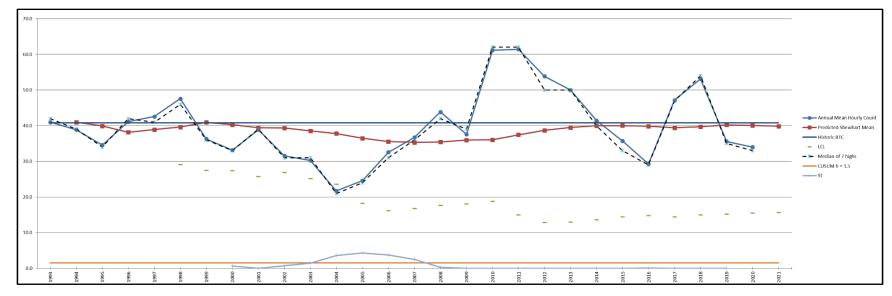


Figure 2. Historic hourly index counts (annual mean of 7 highest daily counts) of brown bears at McNeil River falls, McNeil River State Game Sanctuary, Alaska, 1993–2020.

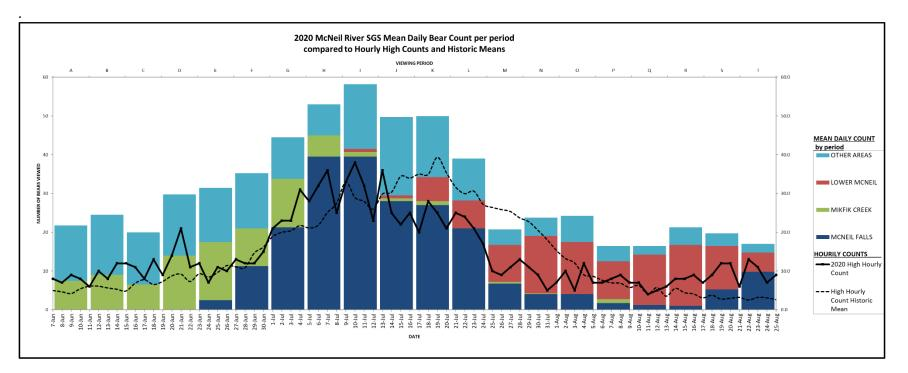
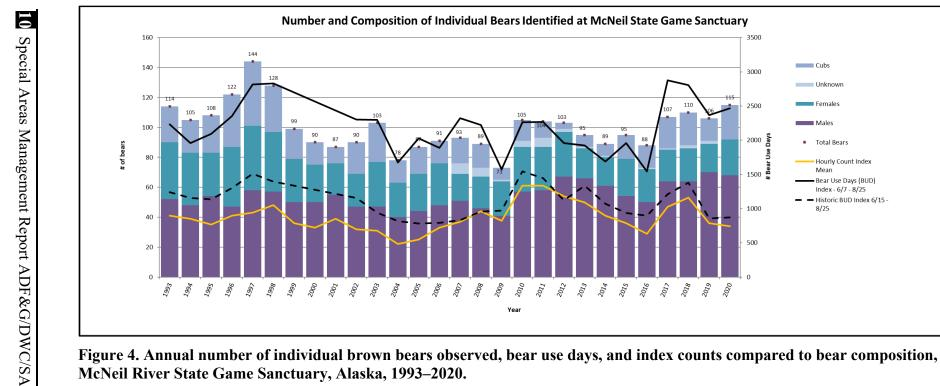


Figure 3. Daily and hourly index counts of brown bears at McNeil River falls, McNeil River State Game Sanctuary, Alaska, 2020 compared to 1993–2020 historical mean.



3500

3000

2500

2000

1500 **F**

1000

500

110

2019 2020

2016 201> 2018

2014 2015 Cubs

Unknown

Males

Females

Total Bears

Mean Bear Use Days (BUD)

8/25

Hourly Count Index

Index - 6/7 - 8/25 Historic BUD Index 6/15 -

| Year | 1993 | 1994 | 1995 | 1996 | 1997 | 1998 | 1999 | 2000 | 2001 | 2002 | 2003 | 2004 | 2005 | 2006 | 2007 | 2008 | 2009 | 2010 | 2011 | 2012 | 2013 | 2014 | 2015 | 2016 | 2017 | 2018 | 2019 | |
|----------------------------------|------|------|------|------|------|------|-----------|-----------|------|------|------|------|------|------|------|------|------|------|------|------|------|------|------|------|------|------|------|---|
| Females w/cubs | 11 | 11 | 14 | 20 | 19 | 15 | 11 | 7 | 5 | 10 | 12 | 7 | 10 | 8 | 9 | 10 | 5 | 7 | 5 | 2 | 4 | 4 | 10 | 7 | 10 | 10 | 7 | |
| Single Adult Females | 19 | 15 | 12 | 14 | 19 | 19 | <u>14</u> | <u>14</u> | 12 | 8 | 16 | 12 | 13 | 14 | 7 | 9 | 16 | 20 | 22 | 24 | 16 | 15 | 14 | 15 | 9 | 9 | 8 | |
| Single Adult Males | 48 | 45 | 49 | 46 | 55 | 54 | <u>48</u> | <u>48</u> | 53 | 45 | 45 | 39 | 41 | 40 | 46 | 45 | 40 | 56 | 56 | 65 | 66 | 61 | 53 | 46 | 59 | 61 | 59 | |
| Adult Sex Unknown | 0 | 0 | 0 | 0 | 0 | 0 | <u>0</u> | <u>0</u> | 0 | 0 | 0 | 0 | 0 | 0 | 0 | 0 | 0 | 0 | 0 | 0 | 0 | 0 | 0 | 0 | 0 | 0 | 0 | |
| otal Adults | 78 | 71 | 75 | 80 | 93 | 88 | <u>73</u> | <u>69</u> | 70 | 63 | 73 | 58 | 64 | 62 | 62 | 64 | 61 | 83 | 83 | 91 | 86 | 80 | 77 | 68 | 78 | 80 | 74 | |
| Sub-Adult Females | 8 | 9 | 3 | 6 | 5 | 6 | <u>4</u> | <u>4</u> | 4 | 4 | 2 | 4 | 2 | 6 | 2 | 2 | 2 | 3 | 2 | 4 | 0 | 0 | 1 | 0 | 2 | 3 | 4 | |
| Sub-Adult Males | 4 | 3 | 5 | 1 | 3 | 3 | 2 | 2 | 2 | 2 | 2 | 1 | 3 | 8 | 5 | 1 | 1 | 1 | 2 | 2 | 0 | 0 | 1 | 4 | 5 | 3 | 11 | |
| Sub-Adult Sex Unknown | 0 | 0 | 0 | 0 | 0 | 0 | <u>0</u> | <u>0</u> | 0 | 0 | 0 | 0 | 0 | 0 | 7 | 6 | 1 | 4 | 6 | 2 | 1 | 1 | 0 | 1 | 1 | 2 | 2 | |
| otal Sub-Adults (1) | 12 | 12 | 8 | 7 | 8 | 9 | <u>6</u> | <u>6</u> | 6 | 6 | 4 | 5 | 5 | 14 | 14 | 9 | 4 | 8 | 10 | 8 | 1 | 1 | 2 | 5 | 8 | 8 | 17 | |
| Fotal Adults & Sub-Adults (2) | 90 | 83 | 83 | 87 | 101 | 97 | <u>79</u> | <u>75</u> | 76 | 69 | 77 | 63 | 69 | 76 | 76 | 73 | 65 | 91 | 93 | 99 | 87 | 81 | 79 | 73 | 86 | 88 | 91 | |
| Total Cubs | 24 | 22 | 25 | 35 | 43 | 31 | 20 | 15 | 11 | 21 | 26 | 15 | 18 | 15 | 17 | 16 | 8 | 14 | 11 | 4 | 8 | 8 | 16 | 15 | 21 | 22 | 15 | |
| otal Bears | 114 | 105 | 108 | 122 | 144 | 128 | 99 | 90 | 87 | 90 | 103 | 78 | 87 | 91 | 93 | 89 | 73 | 105 | 104 | 103 | 95 | 89 | 95 | 88 | 107 | 110 | 106 | [|

Table 2. Composition of brown bears observed at McNeil River State Game Sanctuary, Alaska, 1993–2020.

Notes: (1) Defined as 5.5 years old and younger from 1977 through the present.

(2) These figures represent the minimum number of bears present at the sanctuary. Only bears that are recognizable as individuals (Known Bears) and seen on more than three days are included. Bears seen less than three times and / or unrecognizable as a known bear are not included.

Underlined Bold Numbers represent average of data four years prior and after (No data were recorded in 1999 and 2000).

Bear Use Days

In addition to the total number of bears that visit the area in a season, the quality of the bearviewing experience is also affected by how many days these bears stay in the sanctuary and the number viewed on a daily basis. A bear use days (BUD) index is calculated by summing the individual bears observed daily throughout the season. These counts include all bears (all bears including cubs) in all viewing areas within MRSGS, 7 June–25 August (Fig. 4). For historical bear use day comparisons, only adult and subadults noted at McNeil River falls 15 June – 25 August are included. One bear seen during a day is counted as 1 bear use day. Bear use days are useful because they track how many days per season individual bears use the sanctuary. These data have been recorded since 1980, but no data were recorded in 1999, 2000, or 2001.

Bear use days (all bears including cubs) within the sanctuary totaled 2,468 for the 7 June– 25 August season, higher than the long-term (1993–2019) average of 2,176. Total bear use days in 2020 were distributed 26%, 54%, and 20%, across June, July, and August, respectively. Bear use days for the primary bear viewing areas are presented in Table 3. For historical comparison, there were 874 total bear use days for adult and subadult bears at McNeil River falls 15 June – 25 August; compared to 1,194 for the long term (1976–2019) average and the prior 10-year average of 1,180.

| | | 2020 BEAR | USE DAYS | | |
|--------|--------------|--------------------------|-----------------|--|------------------------|
| Month | McNeil Falls | Lower McNeil River | Mikfik Creek | Other Areas (lagoon, flats, bluffs, etc.) | Total bear use days |
| June | 55 | 0 | 247 | 349 | 651 |
| July | 748 | 141 | 87 | 359 | 1,335 |
| August | 92 | 289 | 4 | 97 | 482 |
| Total | 895 | 430 | 338 | 805 | 2,468 |

 Table 3. Bear use days at McNeil River State Game Sanctuary, 2020.

Sex and Age Composition

Changes in the sex and age composition of a wildlife population can indicate other changes in the species' habitat and environment. While males have typically outnumbered females at McNeil River, this difference has become more pronounced over the last 30 years. The percentage of male bears observed throughout the season has steadily increased while the number of females has slightly declined. Following a general increase in the numbers of both sexes through the late 1990s, there was a general decrease in all bears after 2000. This decrease was more pronounced in the females. And in the years since 2005, while seasonal numbers of male bears have increased, the numbers of females have remained consistent.

Overall, the number of females was consistent with the previous 5 years (2015–2019). There were increases in maternal and subadult females, while nonmaternal females decreased. There were 12 maternal females and 23 cubs observed in 2020, a slight increase from the numbers observed in the last 5 years (7–10 maternal females with 15–22 cubs, 2015-2019). The historical sex and age composition of bears using the McNeil River–Mikfik Creek viewing areas during the viewing season are presented in Fig. 4 and Table 2.

Bear Photo Identification Project

Sanctuary staff continued the task of photo documenting identifiable bears observed at McNeil, capturing digital images of individual bears and their defining characteristics. Initiated in 2007, the photo identification project is a long-term project that assists McNeil staff in enhancing daily and seasonal bear identifications, tracking the history of individual bears, tracking the movements of individuals, and sharing information with regional associates.

Other Areas

The department currently does not conduct bear surveys or monitoring in other areas of MRSGS or MRSGR. Some information is available through opportunistic surveys, fisheries escapement videos, and commercial guide reporting from the Mikfik Lake, Paint River, Chenik Creek–Lagoon, and Kamishak–Little Kamishak–Strike Creek areas. Mikfik Lake observations are detailed below under Other Wildlife | General Observations; Paint River observations are noted in the Fisheries Enhancement | Paint River Fish Ladder section below.

Kamishak River Drainage

The lower stretches of the Kamishak River, Little Kamishak River, and Strike Creek are within MRSGS. Bears fish these waters, graze in the Kamishak sedge flats, and dig clams in the Kamishak River mudflats. The department does not conduct bear surveys in these drainages. However, commercial sport fishing guide services operate in the area from approximately early July to early October and brown bears are typically observed daily. Based on reporting by 3 of the 4 guide services that operated in 2020, there were up to 7 bears seen per day (mean = 4) in the Kamishak–Little Kamishak–Strike Creek areas from 14 July to 19 September 2020. However, many of the guide services did not operate or had many fewer days in the sanctuary than normal due to the COVID-19 pandemic.

Chenik Creek

The department does not conduct bear surveys in the Chenik Creek area; typically, a couple of guides operating in the area and individual private users report observations. During 2020, these guides and private visits were limited due to COVID-19 pandemic travel mandates. Two people did camp at Chenik Lake 11–18 August and reported wildlife observations, which are included in the daily wildlife observations in Appendix A. They observed several individual brown bears, including a maternal female with 2 cubs. Other observations included caribou (*Rangifer tarandus*), red fox (*Vulpes vulpes*), short-tailed weasel (*Mustela erminea*) and a number of bird species common to the refuge.

OTHER WILDLIFE

General Observations

During the 2020 season, sanctuary staff recorded general wildlife observations, including birds, terrestrial mammals, and marine mammals opportunistically. Daily observations are summarized in the Appendix A.

There were many bird sightings and identifications over the course of the 2020 season. This year, less frequently observed species included short-eared owl (*Asio flammeus*), rock sandpiper (*Calidris ptilocnemis*), spotted sandpiper (*Actitis macularius*), black turnstone (*Arenaria melanocephala*), Bonaparte's gull (*Chroicocephalus philadelphia*), American pipit (*Anthus rubescens*), gray-crowned rosey finch (*Leucosticte tephrocotis*), pine grosbeak (*Pinicola enucleator*), wandering tattler (*Tringa incana*), caspian tern (*Hydroprogne caspia*), red-throated loon (*Gavia stellata*), harlequin duck (*Histrionicus histrionicus*), northern shrike (*Lanius borealis*), pigeon guillemot (*Cepphus columba*), peregrine falcon (*Falco peregrinus*), merlin (*Falco columbarius*), black scoter (*Melanitta americana*), white-winged scoter (*Melanitta deglandi*), surf scoter (*Melanitta perspicillata*), hairy woodpecker (*Dryobates villosus*), sandhill crane (*Antigone canadensis*) and black oystercatcher (*Haematopus bachmani*).

Marine mammal sightings during the 2020 season included the usual harbor seals (*Phoca vitulina*), which are generally seen at high tide throughout the season in McNeil River lagoon, McNeil Cove, and the lower tidal areas of McNeil River and Mikfik Creek.

An unusual observation was of numerous sea jellies washed up along the spit and beaches during the latter part of August. They appeared to be moon jelly (*Aurelia labiate*).

Other terrestrial wildlife observed this season included the following: Gray wolf (*Canis lupus*) sightings occurred in the lagoon and the lower McNeil River in June. Wolf tracks were observed in the lagoon and on the spit in mid-August. Red fox (*Vulpes vulpes*) did not have a den site near camp this year; consequently, several arctic ground squirrels (*Spermophilus parryii*) were present in and around camp, as were numerous fledgling birds. Masked shrew (*Sorex cinereus*), meadow jumping mouse (*Zapus hudsonius*), short-tailed weasel (*Mustela erminea*) and moose (Alces alces) were also observed in several locations. As usual, numerous wood frogs (*Rana sylvatica*) were observed in the camp sauna pond area and along McNeil River Trail.

ADF&G—Division of Commercial Fisheries (CF) staff recorded 2,063 hours of video connected with video monitoring of sockeye salmon (*Oncorhynchus nerka*) escapement into Mikfik Lake. In addition to the escapement data, reviewers documented wildlife transiting the camera's view, including moose, beavers (*Castor canadensis*), North American river otter (*Lontra canadensis*), and various waterfowl. Brown bears transited the field of view of the camera in 30 instances, an average of 0.34 bears per day of video operation (n = 87 days). One observation was of a female with 1 cub, the rest were of individual bears. Peak daily bear counts (2 bears) occurred on 7, 15, and 18 July.

ADF&G—CF also operates a video weir connected with the monitoring of sockeye salmon escapement at Chenik Lake. In 78 days of operation (15 May through 31 August), cameras

observed 87 bears transiting the Chenik video. Other species observed included North American river otter and various waterfowl.

HUNTING AND TRAPPING

MRSGS is closed to hunting and trapping by Alaska state statute (AS 16.20.162(b)), and MRSGR, while open to hunting and trapping of other species, has been closed to brown bear hunting by the Alaska Board of Game since July 1996. The approximately 388 mi² that comprise MRSGS and MRSGR are part of a much larger area of approximately 5,585 mi², including Katmai National Park lands and state-owned lands within the Kamishak Special Use area, in which brown bears are protected from hunting.

Reported harvest data from units within and surrounding the MRSGS–SGR complex for regulatory years 2000–2019 are summarized in Table 3. Data for regulatory year 2020 are still being gathered (a regulatory year (RY) begins 1 July and ends 30 June, e.g., RY20 = 1 July 2020–30 June 2021).

Brown Bear

Hunting brown bear and hunting and trapping for other species are allowed on about 2,100 mi² within harvest units north and west of MRSGS and MRSGR. Brown bear hunts are open during the fall and the following spring of odd-numbered regulatory years (i.e., RY19 includes the fall of 2019 and spring of 2020).

The long-term average harvest from areas surrounding MRSGS (outside the sanctuary and refuge) from RY80 through RY10 was 78 brown bears every 2-year hunt period. Average 2-year harvest by decade was 62 in the 1980s, 77 in the 1990s, and 94 in the 2000s. During RY10–RY17 the 2-year harvest in areas surrounding MRSGS and MRSGR averaged 86 bears.

The COVID-19 pandemic significantly impacted bear hunting and harvest in Game Management Unit (GMU) 9 during RY19. In Unit 9, 70–80% of successful bear hunters are guided, nonresident hunters. Further, half or more of the bears are typically harvested during the spring season. During the spring of 2020, COVID-19 travel restrictions and health mandates eliminated nonresident participation and brown bear harvest within GMU 9. During RY19 only 18 brown bears were harvested in the GMU 9 subunits adjacent to the sanctuary and refuge, and those were all harvested during the fall of 2019. To address the loss of opportunity for hunters, the Alaska Board of Game adopted temporary regulations to open a special spring season during the spring of 2021; as a result, it is expected that additional brown bear harvest-will occur at that time. Historic levels of reported bear harvests from areas surrounding the sanctuary and refuge are presented in Table 3 and Figure 5.

Brown bears have large home ranges. Data from early studies and staff observations show that some bears using MRSGS and MRSGR range far into adjacent lands including protected lands within Katmai National Park and Monument, and lands north and west of the sanctuary and refuge that are open to brown bear hunting. The effects of any bear harvests in these areas on bear use at McNeil River are unknown; however, these harvests do not appear to affect the number of bears using the McNeil River. Based on the available information, legal hunting of bears outside the sanctuary is not a significant factor affecting the regional bear population.

Other Species

As noted above, the MRSGR portion of the MRSGS–MRSGR complex is open for the legal harvest of species other than brown bear through hunting or trapping. Other furbearing or big game species that may be in the area include black bear (*Ursus americanus*), caribou, moose, beaver, lynx (*Lynx canadensis*), marten (*Martes americana*), river otter, wolf, wolverine (*Gulo gulo*), coyote (*Canis latrans*), red fox, mink (*Neovison vison*), weasel (*Mustela nivalis*), muskrat (*Ondatra zibethicus*), arctic ground squirrel, and marmot (*Marmota caligata*). However, ADF&G maintains harvest records only on the first 9 of these.

Harvest reporting and sealing records indicate that hunting and trapping of these species, except perhaps moose in MRSGR, is currently almost nonexistent. A few moose are taken from the game management subunit that includes MRSGR, however, this unit also includes lands outside of the refuge.

*** * ***

| | Species Brown bear Black bear Caribou Moose Beaver Lynx Marten Otter Wolf Wolverine | | | | | | | | | | | | | | | | | | | |
|-------------------|---|------|------------------------------|-----|------------------------------|-----|------------------------------|-----|------------------------------|-----|------------------------------|-----|------------------------------|-----|------------------------------|-----|------------------------------|-----|------------------------------|-----------------|
| | | bear | Black b | ear | Caribo | u | Moos | e | Beave | er | Lynx | | Marte | n | Otter | | Wolf | | Wolver | rine |
| RYª | MRSGS- MRSGR b | AAc | MRSGS- MRSGR [♭] | AAc | MRSGS- MRSGR ^b | AA ^c |
| 2000 | | | 0 | 0 | 0 | 114 | 0 | 16 | 0 | 12 | 0 | 1 | 0 | 0 | 0 | 0 | 0 | 3 | 0 | 1 |
| 2001 | 6 | 98 | 0 | 3 | 0 | 97 | 1 | 19 | 0 | 0 | 0 | 0 | 0 | 0 | 0 | 0 | 0 | 1 | 0 | 2 |
| 2002 | | | 0 | 1 | 0 | 39 | 3 | 18 | 0 | 0 | 0 | 0 | 0 | 1 | 0 | 0 | 0 | 1 | 0 | 4 |
| 2003 | 6 | 105 | 0 | 7 | 0 | 53 | 1 | 14 | 0 | 9 | 0 | 3 | 0 | 6 | 0 | 10 | 0 | 10 | 0 | 20 |
| 2004 | | | 0 | 1 | 0 | 33 | 2 | 15 | 0 | 0 | 0 | 0 | 0 | 0 | 0 | 2 | 0 | 1 | 0 | 2 |
| 2005 | 3 | 102 | 0 | 6 | 0 | 51 | 2 | 17 | 0 | 1 | 0 | 1 | 0 | 0 | 0 | 0 | 0 | 8 | 0 | 0 |
| 2006 | | | 0 | 2 | 0 | 25 | 0 | 10 | 0 | 0 | 0 | 4 | 0 | 2 | 0 | 1 | 0 | 2 | 0 | 7 |
| 2007 | 4 | 93 | 0 | 2 | 0 | 0 | 2 | 16 | 0 | 0 | 0 | 1 | 0 | 1 | 0 | 3 | 0 | 3 | 0 | 4 |
| 2008 | | | 0 | 1 | 0 | 5 | 0 | 18 | 0 | 4 | 0 | 3 | 0 | 0 | 0 | 0 | 0 | 4 | 0 | 2 |
| 2009 | 4 | 73 | 0 | 1 | 0 | 6 | 1 | 11 | 0 | 2 | 0 | 13 | 0 | 1 | 0 | 1 | 1 | 2 | 0 | 1 |
| 2010 | | | 0 | 1 | 0 | 0 | 0 | 6 | 0 | 13 | 0 | 27 | 0 | 0 | 0 | 8 | 0 | 2 | 0 | 2 |
| 2011 | 5 | 75 | 0 | 0 | 0 | 1 | 0 | 11 | 0 | 5 | 0 | 38 | 0 | 0 | 0 | 0 | 0 | 4 | 0 | 1 |
| 2012 | | | 0 | 0 | 0 | 0 | 1 | 10 | 0 | 0 | 0 | 33 | 0 | 0 | 0 | 0 | 0 | 5 | 0 | 5 |
| 2013 | 7 | 66 | 0 | 3 | 0 | 1 | 0 | 8 | 0 | 2 | 0 | 4 | 0 | 0 | 0 | 0 | 0 | 3 | 0 | 0 |
| 2014 | | | 0 | 0 | 0 | 1 | 1 | 15 | 0 | 3 | 0 | 2 | 0 | 0 | 0 | 2 | 0 | 0 | 0 | 2 |
| 2015 | 4 | 91 | 0 | 3 | 0 | 1 | 0 | 4 | 0 | 7 | 0 | 0 | 0 | 0 | 0 | 0 | 3 | 2 | 0 | 0 |
| 2016 | | | 0 | 0 | 0 | 8 | 0 | 14 | 0 | 10 | 0 | 3 | 0 | 0 | 0 | 4 | 0 | 1 | 0 | 8 |
| 2017 | 2 | 95 | 0 | 0 | 2 | 1 | 0 | 9 | 0 | 1 | 0 | 1 | 0 | 0 | 0 | 20 | 0 | 3 | 0 | 2 |
| 2018 | | | 0 | 0 | 0 | 12 | 2 | 20 | 0 | 0 | 0 | 0 | 0 | 0 | 0 | 0 | 0 | 0 | 0 | 2 |
| 2019 | 2 | 16 | 0 | 1 | 0 | 6 | 1 | 14 | 0 | 3 | 0 | 0 | 0 | 0 | 0 | 0 | 0 | 1 | 0 | 0 |
| 2020 ^d | | | | | | | | | | | | | | | | | | | | |

Table 3. Reported harvests of selected big game and furbearer species within and around McNeil River State Game Sanctuary (MRSGS) and McNeil River State Game Refuge (MRSGR), Alaska, regulatory years^a 2000–2019.

^a A regulatory year (RY) begins 1 July and ends 30 June, e.g., RY19 = 1 July 2019–30 June 2020.

^b Harvest numbers for McNeil River State Game Sanctuary (MRSGS) and McNeil River State Game Refuge (MRSGR) are based on data from reporting areas that are largely within but extend slightly outside of the MRSGS–MRSGR complex. MRSGS is closed to hunting and trapping and MRSGR is closed to the hunting of brown bear.

^c AA = adjacent areas. Harvest numbers for surrounding areas largely from reporting areas outside of the MRSGS-MRSGR complex. Some data may be from within MRSGS and MRSGR where these reporting areas overlap the MRSGS-MRSGR complex boundary. MRSGS is closed to hunting and trapping and MRSGR is closed to hunting of brown bear.

^d Harvest reporting is not yet complete for regulatory year 2020, which ends 30 June 2021.

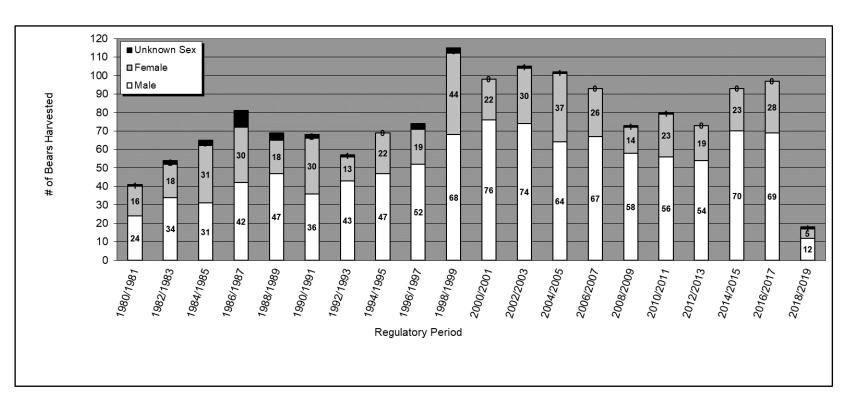


Figure 5. Brown bear harvest from areas surrounding the McNeil River State Game Sanctuary and McNeil River State Game Refuge, Alaska, 1980–2017, presented by 2-year hunt period. Harvest was from these Game Management Units/Uniform Coding Units: 9A/201, 301, 401, 501; 9B/301; and 9C/101, 201, 301, 601, 702, and 703. Even and odd regulatory year seasons are combined (a regulatory year begins 1 July and ends 30 June, e.g., regulatory year 1980 = 1 July 1980–30 June 1981).

Fisheries

MRSGS and MRSGR contain several rivers and streams that support both anadromous and resident fish populations. The Kamishak River drainages support 5 species of Pacific salmon as well as Dolly Varden (*Salvelinus malma*). The McNeil River drainage contains Dolly Varden, chum salmon, some coho salmon (*O. kisutch*), pink salmon (*O. gorbuscha*), and small numbers of Chinook salmon (*O. tshawytscha*). The Mikfik Creek–Lake drainage contains sockeye salmon, Dolly Varden, and rainbow trout (*O. mykiss*). Chenik Creek–Lake system supports sockeye salmon, some coho salmon, lake trout (*S. namaycush*) and Dolly Varden. The Paint River system contains rainbow trout, Arctic grayling (*Thymallus arcticus*), and lake trout, and recently, through fisheries enhancement, began supporting coho salmon and some pink and chum salmon. These fish resources contribute to annual sport fishing and commercial fishing effort and harvests within the lower Kamishak district.

COMMERCIAL FISHERIES

Periodic aerial surveys are flown to index the escapement of chum salmon to McNeil River, and remote video is used to monitor the escapement of sockeye salmon into Mikfik and Chenik lakes. In 2020, generally favorable stream conditions allowed for 4 effective aerial surveys of McNeil River, and the video system at Mikfik Lake operated successfully through 31 August. There was no commercial harvest targeting the Mikfik return, and the McNeil River subdistrict was closed for the duration of the chum salmon run. Consequently, the entire Mikfik sockeye and McNeil chum salmon runs entered their respective freshwater drainages this season.

McNeil River Drainage

The 2020 McNeil River chum salmon aerial survey escapement index was estimated at 8,850 fish (Table 4, Fig. 6). This value is below the sustainable escapement goal (SEG) range of 24,000–48,000. Chum salmon were seen in low numbers above the falls during aerial observations on 23 June and 7 July, but not during 2 subsequent surveys on 27 July and 4 August. A peak daily aerial estimate of 3,751 chum salmon occurred on 23 June, of which 500 were upstream of McNeil River falls. The peak above falls counts of 500 chum salmon occurred on 23 June and 7 July. The McNeil River subdistrict was closed 15 June without any commercial fishing inside the subdistrict. Chum salmon runs to some other Kamishak Bay district systems in 2020 were strong (e.g., Bruin, Big and Little Kamishak rivers), while others were weak (e.g., Ursus and Cottonwood creeks). Strong pink salmon runs in other districts contributed to modest fishing effort in the Kamishak District. Commercial harvest of chum salmon in the Kamishak District in 2020 is considered confidential due to fewer than 3 permit holders reporting harvest. The 2020 run timing of McNeil River chum salmon was earlier than the historical average.

McNeil River Chum Salmon Stock Status

In response to guidelines established in the Policy for Management of Sustainable Fisheries (5 AAC 39.222), in November 2016 at the Lower Cook Inlet Board of Fisheries meeting, ADF&G recommended that McNeil River chum salmon be designated as a "stock of management concern." A "management concern" is defined as "a concern arising from a chronic inability, despite use of specific management measures, to maintain escapements for salmon

stocks within the bounds of the sustainable escapement goal (SEG)...". Two natural conditions unique to McNeil River presumed to contribute to the present status of chum salmon are 1) a physical obstacle (McNeil River falls) located low in the drainage that impedes consistent use of upriver spawning habitats, and 2) a high density of brown bears aggregated at McNeil River falls to feed, essentially creating a biological impediment to upstream migration (Otis and Szarzi 2007) and also contributing to high predation rates on pre-spawning chum salmon in McNeil River below the falls (Peirce et al. 2011, 2013). Further details on the status of McNeil River chum salmon, including a review of past and current research and management actions, can be found in Otis et al. (2016a).

| | Mikfik sockeyes | |
|------------------|------------------|-----------------------------------|
| 2020 Date | cumulative total | McNeil chums (daily) ^a |
| 1-Jun | 0 | ND |
| 8-Jun | 5 | ND |
| 15-Jun | 11 | ND |
| 22-Jun | 228 | ND |
| 23-Jun | - | 3,751 |
| 29-Jun | 230 | ND |
| 6-Jul | 241 | ND |
| 7-Jul | - | 1,260 |
| 13-Jul | 271 | ND |
| 20-Jul | 273 | ND |
| 27-Jul | 280 | 382 |
| 3-Aug | 286 | ND |
| 4-Aug | - | 2,730 |
| 10-Aug | 296 | ND |
| 17-Aug | 303 | ND |
| 24-Aug | 305 | ND |
| 31-Aug | 305 | ND |
| Escapement index | 305 ^b | 8,850° |

Table 4. Escapement estimates of salmon into Mikfik Lake and McNeil River, McNeil River State Game Sanctuary, Alaska, 2020.

Note: ND = No data.

^a Daily estimate from individual aerial surveys and considered to be conservative.

^b The escapement index for Mikfik sockeyes is the cumulative total from the remote video system at Mikfik Lake; data above in the column reflect cumulative totals as of dates noted.

^c The escapement index for McNeil chums is derived by dividing the area under the escapement curve by a 13.8-day stream-life factor and then applying a run-timing expansion factor to account for fish entering the system after aerial surveys were terminated.

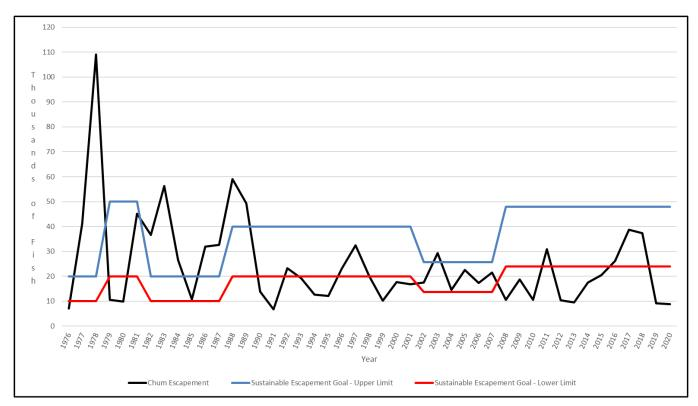


Figure 6. McNeil River chum salmon escapement 1976–2020, McNeil River State Game Sanctuary, Alaska.

Mikfik Creek and Lake System

A video camera attached to a digital video recorder used to document sockeye salmon escapement into Mikfik Lake showed a cumulative total of 305 fish escaping into the lake in 2020 (Table 4). Significant predation by bears occurs in Mikfik Creek, so only those fish documented reaching the lake are considered escapement. The video estimate of 305 fish was used as the final escapement estimate. This value is well below the sustainable escapement goal (SEG) range of 3,400–11,000 (Otis et al. 2016b). Post-season evaluation indicated that run timing of sockeye salmon into Mikfik Lake was more compressed than normal, with nearly 71% of the run entering the lake in just 3 days (18–20 June). Low water can impede the ability of fish to ascend the falls in lower Mikfik Creek and may have contributed to very few fish entering Mikfik Lake after 20 June. However, the 2020 run was weak, as evidenced by the reduced abundance of fish observed by staff in the lower river all season.

The McNeil River subdistrict was open to commercial fishing for Mikfik Creek sockeye salmon from 1 June to 14 June. No sockeye salmon were harvested in the McNeil River subdistrict in 2020.

Chenik Creek and Lake System

Chenik Lake, located approximately 5.5 miles north of McNeil lagoon, is the site of another sockeye salmon stock. The stream mouth of Chenik Creek, which drains the lake, has a cascade

falls at tidewater which hinders fish passage. This cascade has been modified on several occasions by blasting or clearing resting pools, in 1926, 1932, and 1958. More recently a Cook Inlet Aquaculture Association (CIAA) fishery enhancement project modified the stream mouth in 1981–1982 and again in 1986 to allow fish easier access to the creek. Hatchery-raised sockeye salmon fry were stocked into Chenik Lake annually between 1986 and 1996 except for 1994, and the lake was also fertilized in an effort to increase sockeye numbers. Unfortunately, due to an outbreak of infectious hematopoietic necrosis virus, the return of adult sockeyes to the system dropped to very low levels between 1994 and 2002; however, more recent returns resulting exclusively from natural production have rebounded considerably. In fact, commercial fishing effort directed at this stock was allowed each year from 2004 through 2020, with resulting annual commercial harvests ranging from no harvest (2015) to more than 171,000 fish (2008). Additionally, the established sockeye salmon SEG for Chenik Lake of 2,900–13,700 sockeye salmon has been met or exceeded each year beginning in 2003, with the 2020 escapement cumulatively estimated by remote video as 11,686 sockeye salmon. The 2020 commercial harvest of sockeye salmon from the Chenik subdistrict is confidential due to fewer than 3 permit holders reporting harvests.

SPORT FISHING

A limited amount of sport fishing occurs within MRSGS and MRSGR. This occurs primarily in the Kamishak River area (Table 5). There is also a small amount of effort in the McNeil lagoon area by participants in the bear-viewing program.

Kamishak River

The only area in the sanctuary that attracts significant sport fishing interest is the Kamishak River area, including the Little Kamishak River and its tributary, Strike Creek. The target species are coho, chum, and pink salmon, and Dolly Varden. Fishing activity at the Kamishak River and tributaries typically begins in mid-July and ends in mid-September. Commercial sportfishing guides operating in the Kamishak River drainages of the sanctuary reported that travel and quarantine mandates related to COVID-19 pandemic response significantly impacted their operations during 2020. Of the 10 permitted operators, only 3 reported making any guided use trips to the area. Four companies reported making a total of 48 trips and spending a total 170 angler use days and 86 guide use days in the area between 14 July and 19 September. Anglers reported catching at least 2,412 fish, of which 26% were Dolly Varden, 54% were coho salmon, 2% were pink salmon, and 17% were chum salmon. Eighty-six percent of all fish caught were released, including all Dolly Varden, pink salmon, and chum salmon. Approximately 26% of all coho (the primary target species) caught were kept. This compares to the prior 5-year average of 3,831 fish caught, with an average makeup of 38.6% Dolly Varden, 43% coho salmon, 5.5% pink salmon, and 12.7% chum salmon; with 83% of all fish caught released and 38.1% of coho salmon caught retained.

| | | | | |)HO MON | | UM MON | PI SALI | | | LLY RDEN | Avg bears/ day |
|----------------------------|--------------------------------|---------------------------------|----------------------------------|------|------------|------|-----------|------------|----------|------|-------------|----------------------|
| No. of days in MRSGS | No. of guide use days | No. of angler use days | No. of non- angler days | Kept | Released | Kept | Released | Kept | Released | Kept | Released | |
| 48 | 86 | 170 | 0 | 340 | 963 | 0 | 429 | 0 | 49 | 0 | 631 | 4 |

Table 5. Visitor use and sport fish harvest reported from Kamishak River drainages, McNeil River State Game Sanctuary, Alaska, 2019.

McNeil Lagoon

Sporadic sport fishing occurs in McNeil lagoon (from the end of the spit) associated with staff and visitors in camp for recreational activities. Fishing effort was low in 2020. In addition to low interest, bear activity in the lagoon limited sport fishing effort by staff and visitors for safety reasons. A total of 6 silver salmon were harvested in mid-August.

FISHERIES ENHANCEMENT

Fisheries enhancement continues to play a major role in lower Cook Inlet salmon production and commercial harvests. The results of enhancement and rehabilitation of Kamishak Bay district sockeye stocks have, at times in the past, made significant contributions to commercial salmon harvests.

Paint River Fish Ladder

Paint River lakes were first stocked with sockeye salmon fry in 1986 to test the feasibility of developing a new sockeye salmon run in this salmon-barren drainage. Paint River, located approximately 2 miles north of McNeil River, is blocked to upstream fish migration by a steep waterfall at tidewater. In an ADF&G report, Quimby and Dudiak (1987) envisioned a Paint River fish ladder that could provide fish access to unutilized salmon spawning and rearing habitat upstream of the falls. Construction of the Paint River fish ladder was completed by CIAA in October 1991, and the ladder was formally declared operational in 1993. From 1986 to 1996 (except for 1987 and 1994) and in 2002, between 0.5 million and 2.2 million sockeye salmon juveniles were stocked annually in the Paint River lakes. However, the numbers of returning adult sockeye salmon resulting from these stocking efforts were disappointing with estimates ranging from only 30 (in 2000) to 2,000 (in 2005). Pink salmon fry were stocked annually 1980 –1982. From 1993 to 2011, the ladder had not been opened to allow returning adult fish passage upstream. CIAA has been performing maintenance and repair improvements to the ladder since 2008. In 2011 it began opening the ladder each summer to allow for natural colonization by salmonids. Additionally, in 2015 and again in 2018 CIAA released pink salmon fry into Paint Lake, anticipating a 1–2% return of these fish to Paint River in 2016 and 2019; however, no pink salmon were known to return from these efforts. A video weir to enumerate salmon was attempted annually 2016–2018, but power failures and other technical issues

prevented continuous operation and escapement estimates could not be made. The video fish enumeration system was not installed during 2019. Each year 2014–2019 a small number (<200) of salmon or salmon carcasses were observed within or above the ladder from mid-July to late September. Salmon species viewed in or around the ladder during this time included sockeye, chum, coho, and pink salmon. Thus, up until 2020 detailed surveys had not been conducted and video weir monitoring attempts had been largely unsuccessful, but available information indicated that some natural colonization from straying salmon was occurring. During 2019 CIAA constructed an onsite cabin and in 2020 began staffing the ladder with 2 seasonal fishery technicians and a video monitoring weir.

In 2020, CIAA opened the Paint River fish ladder and began video monitoring of escapement on 8 July. Video monitoring continued through 13 September and the ladder was closed to fish passage on 19 September. A total of 131 chum, 17 pink, 4,893 coho, and one sockeye salmon were documented transiting through the ladder and into the Paint River system. Daily escapement is summarized in Appendix B. In addition to the video weir system, CIAA conducted one aerial survey of the Paint River system above the fish ladder on 4 September. During that survey 1,716 fish were counted, about 34% of the known escapement as of that date. The majority of these fish were observed using the main stem of the Paint River below the Sanctuary border and Dunuletak Creek. Fish were observed in the main stem from the ladder upstream to within 100 yards below Lower Paint Lake. No fish were noted in Lower Paint lake, Selukpuk Creek drainage or the 2 southern forks of the Paint River. During 2020, CIAA collected and submitted 101 coho salmon samples to ADF&G's DNA archive for later analysis.

In addition to opening and closing the ladder, installation of the video weir, and daily monitoring, CIAA completed repairs to the effluent intake structure on the ladder. The supporting I-beam for the sieve plates that screen the effluent intake had failed, rendering the sieve plates inoperable. After consultation with the original design engineer, a workaround of removing the sieve plates and blocking off the effluent intake was implemented. The effluent pipe was originally added to attract fish to the ladder; but the repair is not expected to negatively affect ladder operation.

During 2020, CIAA staff, in coordination with ADF&G staff, also began collecting more structured bear and wildlife observations around the Paint River fish ladder. These data will be used to assess numbers of bears and other wildlife in proximity to the fish ladder site and to determine trends in bear usage of the site. These observations are included with the daily wildlife observations for the sanctuary in Appendix A.

* * *

Public Use and Land Management

To protect the bears, their habitat, and the unique visitor experience, access to MRSGS is restricted; an access permit issued by ADF&G is required for entry into the sanctuary. Under regulations developed by ADF&G (5AAC 93.030) and those adopted by the Alaska Board of Game (5AAC 92.065), ADF&G—Division of Wildlife Conservation (DWC) uses the following types of permits to manage visitation to the sanctuary: viewing permits, special access permits, non-viewing permits, transporter permits, and commercial guide permits.

MRSGR is open to most public uses provided the activity does not damage refuge resources, disturb wildlife, or disrupt existing public uses. Allowed activities generally include legal hunting, trapping, fishing, wildlife watching, hiking, boating, snowmachining, and camping, except that MRSGR is closed to brown bear hunting. Other activities and land uses are managed through an ADF&G special area permit issued by the Division of Habitat. Land use permits are also issued by the Alaska Department of Natural Resources (DNR).

MCNEIL RIVER FALLS-MIKFIK CREEK

Public use and access to the sanctuary, except for the McNeil Cove spit and beach, require an access permit from the department (5 AAC 92.065). Since 1973, bear viewing at established sites on McNeil River and nearby Mikfik Creek has been limited to 10 people daily between 7 June and 25 August and viewing access permits for this period are issued by lottery. Ten regular and 3 standby permits are issued for each of the established 4-day permit periods. Currently, 185 regular permits (guided viewing access permits) and 57 standby permits (camp-standby viewing access permits) are issued in the lottery. An additional 15 guided viewing permits are issued as special access permits at the commissioner's discretion for scientific, educational, media and other purposes. The maximum number of people able to visit the sanctuary each season under the existing permit program is 257 people.

Guided viewing permits allow visitors to visit the sanctuary and the bear-viewing sites in the sanctuary (McNeil River or Mikfik Creek) during a specified period. A camp-standby viewing permit allows visitors to visit the sanctuary, view bears and wildlife in the vicinity of the campground and along a limited portion of the beach, and to go to the bear-viewing sites (McNeil River or Mikfik Creek) when there are vacancies in the guided group. Special access permits are available to individuals that have a special need to visit the sanctuary. These needs may include (but are not limited to) scientists, land managers, educators, public or artistic media representatives, filmmakers, or others acting in an official capacity and who would benefit professionally by visiting McNeil River. These permits are issued only to individuals whose work will benefit the McNeil River Sanctuary and/or general efforts to conserve bears.

The lottery application fee is \$30.00 per person. If selected in the lottery, each guided viewing permit holder is assessed a permit fee of \$225.00 for Alaska residents and \$525.00 for nonresidents. Camp-standby viewing permit holders are assessed a permit fee of \$112.00 for each Alaska resident and \$262.00 for each nonresident. The special access permit application fee is \$60.00 per person. If selected by the commissioner of ADF&G to receive a special access permit, there is a use fee of \$225.00 for each Alaska resident and \$525.00 for each nonresident.

ADF&G received 1,211 applications for McNeil River guided and standby bear-viewing permits by the 1 March 2020 deadline. Applications were received from residents of 17 different countries. Fifty-six percent of applicants were Alaska residents.

Following the 1 March application deadline and the 15 March McNeil River permit drawing, COVID-19 pandemic response mandates affected both the public's response to permit acceptance and purchase and the McNeil River viewing program's operations. Sanctuary staff implemented a number of measures in response to the pandemic and health mandates in order to provide for public safety and a successful viewing program.

Table 7 presents sanctuary visitor use information for 2020. Overall, 169 permits were issued, including 142 guided viewing permits, 18 standby viewing permits, and 9 special access permits granted by the commissioner. Of the 169 permits distributed, 89% were to residents and 11% were to nonresidents, exceeding the normal 65% resident to 35% nonresident regulatory guidelines due to nonresident travel and quarantine mandates related to COVID-19 pandemic response. Of the 169 permit holders, 153 visited the sanctuary, and 16 did not. The 5-year annual visitation average (2015–2019) was 188. The average number of permits used each day by permittees to view bears at the sanctuary in 2020 was 8.3 (out of a maximum of 10.0). Due to United States international travel restrictions, all international nonresidents lottery winners either did not purchase their permits or later cancelled and received refunds. All 153 participants in bear viewing during the 2020 season were residents of the United States. Of the 153 bear-viewing visitors to McNeil River, 88% were Alaska residents and 12% were nonresidents.

Visitor use days connected with the McNeil River bear-viewing program totaled 937 in 2020, which included all permitted bear-viewing visitors and administrative visitors. Permitted bear-viewing visitors spent a total of 922 visitor use days within the sanctuary during the viewing season. On average there were 11.4 visitors at McNeil River camp on any day, lower than both the 5- and 10-year averages of 12.6 and 12.1, respectively. On average there were 8.3 bear viewers in the group, slightly lower than the 5-year average of 8.5 and higher than the 10-year average of 8.1. And bear viewers used 660 of a possible 800 actual bear-viewing use days. Permitted visitors spent an average of 6.0 days each in the sanctuary and participated in the bear-viewing group an average of 4.3 days each.

Nine special access permits were issued in 2020 including the following recipients: USGS biologist, Katmai National Park biologist and bear management staff, and Alaska Zoo brown bear staff.

During 2020, 9 commercial transporter permits were issued to commercial operators for the purpose of transporting clients to the ADF&G McNeil River camp for bear viewing.

The MRSGS permit program generated \$79,911.00 in 2020, which is ultimately allocated to the state's Fish and Game Fund.

Table 7. Visitor use at McNeil River State Game Sanctuary and McNeil River State GameRefuge, Alaska, 1984–2020.

| _ | | | Mean | | | |
|------|------------|----------|----------|----------|----------|------------------|
| | | Annual | no. of | Visitor | Minimum | |
| | | no. of | bear | use days | visitor | Total known |
| | Annual | bear | viewing | bear | use days | visitor use days |
| | no. of | viewing | visitors | viewing | other | MRSGS - |
| Year | applicants | visitors | per day | program | areas | MRSGR |
| 1984 | 992 | 159 | | 574 | | |
| 1985 | 832 | 216 | | 816 | | |
| 1986 | 806 | 255 | | 967 | | |
| 1987 | 1,757 | 252 | | 1,054 | | |
| 1988 | 1,094 | 304 | | 1,328 | | |
| 1989 | 1,306 | 264 | | 1,183 | | |
| 1990 | 1,481 | 299 | | 1,435 | | |
| 1991 | 1,818 | 249 | | 1,415 | | |
| 1992 | 1,672 | 245 | | 1,210 | | |
| 1993 | 2,150 | 225 | 14.1 | 1,128 | | |
| 1994 | 1,766 | 228 | 13.6 | 1,086 | | |
| 1995 | 1,486 | 212 | 13.4 | 1,074 | | |
| 1996 | 1,502 | 219 | 14.5 | 1,158 | | |
| 1997 | 1,474 | 228 | 15.0 | 1,197 | | |
| 1998 | 1,159 | 219 | 13.7 | 1,096 | | |
| 1999 | 1,223 | 208 | 14.0 | 1,122 | | |
| 2000 | 1,322 | 198 | 13.1 | 1,051 | | |
| 2001 | 1,329 | 186 | 12.7 | 1,012 | | |
| 2002 | 1,434 | 175 | 11.6 | 930 | | |
| 2003 | 1,314 | 188 | 12.3 | 995 | | |
| 2004 | 860 | 201 | 12.9 | 1,034 | | |
| 2005 | 960 | 195 | 12.3 | 983 | | |
| 2006 | 783 | 183 | 11.6 | 970 | | |
| 2007 | 1,156 | 157 | 9.8 | 832 | | |
| 2008 | 932 | 167 | 10.9 | 913 | | |
| 2009 | 725 | 181 | 11.9 | 1,266 | 635 | 1,901 |
| 2010 | 714 | 176 | 11.7 | 1,100 | 350 | 1,450 |
| 2011 | 751 | 195 | 12.7 | 1,089 | 507 | 1,596 |
| 2012 | 719 | 180 | 12.0 | 1,041 | 572 | 1,613 |
| 2013 | 934 | 156 | 10.6 | 910 | 488 | 1,398 |
| 2014 | 1,075 | 171 | 11.0 | 923 | 639 | 1,562 |
| 2015 | 983 | 178 | 11.5 | 946 | 862 | 1,808 |
| 2016 | 819 | 175 | 11.2 | 929 | 461 | 1,390 |
| 2017 | 972 | 199 | 13.5 | 1,092 | 513 | 1,605 |
| 2018 | 862 | 187 | 12.9 | 1,044 | 388 | 1,432 |
| 2019 | 1,097 | 200 | 13.7 | 1,215 | 545 | 1,760 |
| 2020 | 1,211 | 153 | 11.4 | 937 | 254 | 1,191 |

KAMISHAK RIVER

Lodges and air charter services conduct sport fishing and wildlife viewing trips in the Kamishak River drainages within MRSGS and adjacent Katmai National Park. This area is also part of the Kamishak Special Use Area, which is managed by DNR. Businesses store riverboats on the lower reaches of the river, and one of the businesses maintains a temporary guide camp on the lower Kamishak River; both activities require an ADF&G special area permit, DNR land use permit, and an ADF&G McNeil River SGS commercial access permit. The primary management concern is the food-conditioning of Kamishak River bears, which also visit Mikfik Creek and McNeil River. Food-conditioning of bears would not be consistent with the purposes for which the sanctuary was established and would jeopardize the bear-viewing program at McNeil River.

Businesses operating in this area holding ADF&G special area and commercial access permits are required to report the number of guides, clients, fish harvested or released, and the number of bears observed.

During 2020, 10 commercial operators had permits to operate within the Kamishak River area of the sanctuary. Some of these operators also held special area permits for the storage of boats and operations. Their primary activity is sport fishing; however, they also engage in wildlife viewing activities, primarily viewing of brown bears. Due to the COVID-19 pandemic, participation and use of these guide services was greatly reduced in 2020. Some operators reported that they did not operate at all or had large reductions in nonresident participation. Of the 10 commercial operators only 3 reported making guided use trips to the area. These guide services made an average of 15 trips each and spent 256 visitor use days in the sanctuary, which included 170 angler use days and 86 guide use days. This compares to the prior 5 years reporting average of 345 angler use days and 162 guide use days in sanctuary. Commercial guides reported seeing an average of 4 bears per day (range 3–7) during operations between 14 July and 19 September.

CHENIK LAKE-CREEK AREA

The mouth of Chenik Creek is another area within MRSGS where low levels of bear viewing have occurred historically. One commercial bear-viewing guide service from Homer obtained authorizations for a temporary tent camp at Chenik Lake in 2020. The operator reported that no trips were made to the Chenik Creek mouth area for bear-viewing activities due to the COVID-19 pandemic. One private group of 2 people were known to visit the Chenik Lake area 11–18 August 2020 (16 visitor use days).

BEAR-HUMAN CONFLICTS

As detailed above, there were 937 user days associated with ADF&G's bear-viewing program at the McNeil River camp. An additional 254 user days were reported by area guides or the public using the Kamishak River and Chenik Creek areas of MRSGS and MRSGR. CIAA staff reported 189 days at the Paint River fish ladder. All 1,380 user days represent activities, primarily bear-viewing and sport fishing, spent in proximity to brown bears. Staff document adverse bear-human interactions associated with ADF&G's bear-viewing program. Commercial guides and other entities perform self-reporting to ADF&G on any adverse interactions. During the 2020

season, there were no reported adverse interactions between bears and people in MRSGS or MRSGR.

LAND USE PERMITTING

Eleven ADF&G special areas permits and 12 ADF&G commercial access permits were issued during 2020. These included the special areas and commercial access permits issued to companies involved in commercial transportation, sport fishing, and wildlife viewing in the McNeil River, Kamishak River, and Chenik Creek areas; permits for fisheries enhancement at the Paint River; and helicopter landings associated with USGS land surveys.

There were no mineral resource or development activities applied for, permitted, or reported to the department within MRSGS or MRSGR during 2020.

During 2020 ADF&G staff reviewed and commented on the U.S. Army Corps of Engineers (ACOE) Environmental Impact Statement for the Pebble LLC development of the Pebble Mine in Bristol Bay, including one alternative that would place a road closer than one-quarter of a mile and an industrial port facility within 2 miles of the northern border of McNeil River State Game Refuge. The project has the potential for significant impacts to wildlife resources, management, and public uses within the MRSGR and MRSGS. ADF&G staff worked within the ACOE process to identify and address potential impacts to the sanctuary and refuge, area fish and wildlife resources, and public uses of the sanctuary and refuge. As a result of the public review and prior to the Record of Decision, the ACOE determined that the project would have significant impacts and altered the preferred alternative to include a northern route road system, instead of the southern route that was in near proximity to the sanctuary and refuge. On 20 November 2020, the ACOE Record of Decision was issued with a final finding that a permit would not be issued, determining that "...the proposed discharge does not comply with the 404 (b)(1) Guidelines" and that the "proposed project is contrary to the public interest."

Fish and Wildlife Research

This section summarizes new or ongoing fish and wildlife research projects within MRSGS and MRSGR.

MIKFIK CREEK VIDEO RESEARCH

A remote video escapement recorder was installed at the outlet of Mikfik Lake for the 23rd consecutive season. This project has proven invaluable to both in-season and post-season fisheries management and research in lower Cook Inlet, demonstrating that remote video and time-lapse recording technology is a viable alternative to aerial surveys as a means of collecting escapement data on small clear streams that do not warrant the expense of weirs or sonar.

In 2020, the video system at Mikfik Creek–Lake was installed on 2 June. The system operated continuously (~24 hr/d) and successfully recorded images 100% of the time that it was programmed to operate between 2 June and 27 August (2,063 hr). The 2020 sockeye salmon run into Mikfik Lake was characterized by 1 distinct pulse of escapement. More than 200 sockeye salmon (71% of the run) entered the lake over a 3-day period (18–20 June). Unlike some recent

years, in 2020 ADF&G—CF staff did not have to breach any active beaver dams on Mikfik Creek to allow migrating sockeye salmon to reach the lake.

A single camera mounted on the original (west bank) light pole was used to collect all video images of fish passage in 2020. Recordings were made using a time-lapse rate of 5 frames per second, which has proven to provide sufficient image quality. Fish were very easy to see, and the digital video recorder facilitated efficient and convenient video review to estimate escapement. Upon review of the images collected at Mikfik Creek, 305 sockeye salmon were counted entering the lake. In the past, to remain consistent with the historical Mikfik Creek database and with the methods used to derive the Mikfik sockeye salmon SEG, aerial survey data were normally used to generate the spawning escapement index. However, at the 2013 Lower Cook Inlet Board of Fisheries meeting, ADF&G lower Cook Inlet staff recommended revising the Mikfik Lake sockeye salmon SEG so it is based on remote video, the method currently used to monitor escapement (Otis et al. 2013). As a result, the remote video-based estimate of 305 fish was used as the final escapement index in 2020. The video-based escapement goal for Mikfik Creek sockeye salmon is 3,400–11,000 fish (Otis et al. 2016b).

One advantage of using a remote video counting tower to count salmon escapement at Mikfik Creek is the opportunity to incidentally monitor other wildlife in the area. During 2,063 hours of recorded video between 2 June and 27 August, reviewers documented 30 instances where brown bears transited the field of view of the camera, an average of 0.34 bears per day of video operation (n = 87 d). All but one sighting were of individual bears. Other wildlife species observed included moose, beaver, river otter, and various waterfowl.

MCNEIL RIVER BROWN BEAR AND CHUM SALMON RESEARCH

During 2009 and 2010, Western Washington University graduate student Ian Gill researched the fishing behavior of brown bears and bear-salmon predation at McNeil River falls (Gill and Helfield 2012). This research provided data and streamlined video sampling methodologies that allowed estimating the total number of chum salmon taken by bears at the falls; the information is also beneficial to the management of area fisheries.

ADF&G—CF Research Biologist Ted Otis worked with Gill to use the methodology and data in developing a model to estimate bear-salmon predation on pre-spawning chum salmon in McNeil River. Since 2011, ADF&G—CF staff has continued the video project to estimate the number of pre-spawning chum salmon killed by bears at McNeil River falls each year. The current project is being conducted in collaboration with Dr. Brad Harris, a professor at Alaska Pacific University (APU), where one of his students is reviewing the video. For the 2017 field season, APU purchased a new high-definition (HD) camera system to enhance the project's ability to collect accurate predation data and to evaluate the potential for identifying individual bears using enhanced video techniques. Use of the HD camera system continued in 2020; however, no results were available for this report as data are still being analyzed.

Sanctuary Administration and Management

STAFFING

Sanctuary Manager Tom Griffin completed his twenty-first season at McNeil River, his eleventh as manager. Beth Rosenberg completed her fifth season as Assistant Manager and Jason Rupp completed his second season as F&W Technician III. In order to reduce COVID-19 exposure and transmission and in response to health and travel mandates, the McNeil program and staff chose not to have staff breaks, staff replacements, or special administrative staff visits. The only administrative visits other than McNeil staff were that of ADF&G–CF staff setting up video monitors at McNeil River, Mikfik Lake, and Chenik Lake. McNeil River staff arrived at the camp on 24 May 2020 using 2 Otter airplane trips to transport staff and about 3,500 pounds of gear. Camp was pulled on 31 August 2020 using one Otter for the return trip.

Training for 2020 included annual ADF&G firearms safety training.

Volunteers

Scheduled volunteer maintenance work during the pre-season was cancelled in 2020 due to the COVID-19 pandemic.

FACILITIES

<u>Trails</u>

In lieu of the normal volunteer maintenance work project, McNeil staff conducted maintenance and repair of several trail sections, including; 1) trail maintenance at the base of east bluff, 2) maintenance of small sections of geoblock trail in Mikfik sedge east, 3) rebuild of a wooden bridge near the McNeil River trail head, 4) vegetation clearing and leveling of the McNeil River falls viewing pad, 5) repair of plank and run boards near the McNeil River falls viewing pad and close to the trailhead.

Camp

Maintenance items around camp included the normal painting, firewood preparation, trimming alders for better visibility, removal of invasive dandelions, weeding and graveling of several tent sites and sections of trail in camp, replacement of broken gutter and facia on the east side of the back cabin, and thinning of successional vegetation in the sauna pond. The boat running line on the spit was also replaced.

COVID-19 Response

In response to COVID-19 it was necessary to implement several changes to the McNeil River viewing program in order to allow operations within national and local health mandates and provide for staff and public safety. Changes that were put in place to allow the viewing program to continue included:

- Extending payment deadline from typical 15 April to 15 May.
- Extending refund deadline from normal 15 May to 14 days prior to permittee first viewing day.
- Cancelling the pre-season volunteer maintenance work party.
- Limiting number of persons in camp and reducing viewing group size from 10 to 8 persons in June.
- Limiting number of persons in camp and viewing group size to 10 in July and August.
- Working closely with permittees and transporters to allow cancellations and redraw resale of cancelled permits.
- Addition of disinfectant and hand sanitizer stations.
- Frequent disinfectant cleaning of the cook shack and living areas.
- Addition of family storage totes in the cook shack and rotating smaller groups of visitors through the cook shack.
- Daily temperature screenings.
- Use of masks while near others.
- Elimination of staff movements between camp and town.

Acknowledgments

Thanks to Chris Peterson (ADF&G—DWC) who provided big game and furbearer harvest data. Glenn Hollowell and Ted Otis (ADF&G—CF) prepared the narrative on fish escapement, commercial fisheries, and fish research. Lisa Ka'aihue (CIAA) and Andy Wizik (CIAA) provided information on activities at the Paint River fish ladder. Megan Marie (ADF&G—DOH) who provided special area permit information. Patti Harper (ADF&G—DWC) provided final editing and publishing of this report.

A special thanks to Ted Otis, Joe Lowboy, and Tim Blackman for their continued support of McNeil River staff, participation in MRSGS educational programs, and their continued research within the MRSGS.

References Cited

- Gill, I. D, and J. M. Helfield. 2012. Alternative foraging strategies among bears fishing for salmon: A test of the dominance hypothesis. Canadian Journal of Zoology 90(6):766– 775. doi:10.1139/z2012-045
- Otis, E. O., L. F. Fair, and J. W. Erickson. 2013. A review of escapement goals for salmon stocks in lower Cook Inlet, Alaska, 2013. Alaska Department of Fish and Game, Divisions of Sport Fish and Commercial Fisheries, Fishery Manuscript No. 13-08, Anchorage.
- Otis, E. O., G. Hollowell, and J. W. Erickson. 2016a. McNeil River chum salmon stock status and action plan, 2016. Alaska Department of Fish and Game, Divisions of Sport Fish and Commercial Fisheries, Special Publication No. 16-12, Anchorage.
- Otis, E. O., J. W. Erickson, C. Kerkvliet, and T. McKinley. 2016b. A review of escapement goals for salmon stocks in Lower Cook Inlet, Alaska, 2016. Alaska Department of Fish and Game, Divisions of Sport Fish and Commercial Fisheries, Fishery Manuscript Series No. 16-08, Anchorage.
- Otis, E. O., and N. J. Szarzi. 2007. A review of escapement goals for salmon stocks in Lower Cook Inlet, Alaska, 2007. Alaska Department of Fish and Game, Divisions of Sport Fish and Commercial Fisheries, Fishery Manuscript No. 07-04, Anchorage.
- Peirce, J. M., E. O. Otis, M. S. Wipfli, and E. H. Follmann. 2011. Radio telemetry to estimate stream life of adult chum salmon in McNeil River, Alaska. North American Journal of Fisheries Management 31:315–322.
- Peirce, J. M., E. O. Otis, M. S. Wipfli, and E. H. Follmann. 2013. Interactions between brown bears and chum salmon at McNeil River, Alaska. Ursus 24(1):42–53.
- Quimby, A., and N. Dudiak. 1987. Paint River Fish Pass Feasibility Studies 1978–1983. Alaska Department of Fish and Game, Division of Fisheries Rehabilitation, Enhancement and Development, No. 72, Juneau.

*** * ***

| | Location | |
|-----------|-------------------|--|
| Date | zone ^a | Comments |
| 5/25/2020 | CMP | American Robin. |
| 5/25/2020 | CMP/BCB | Wilson's Snipe. Many heard, not seen |
| 5/25/2020 | LAG | Fox Sparrow. |
| 5/25/2020 | CMP | Fox Sparrow. |
| 5/25/2020 | MSE | Fox Sparrow. |
| -,, | | Golden Crowned Sparrow. Different song from some GCSP, descending |
| 5/25/2020 | CMP/MSE | first note to 2nd note |
| 5/25/2020 | - , - | Savannah Sparrow. |
| | | |
| 5/25/2020 | LAG | 2 Bald Eagle. Not arrived yet- 1 adult flying and 1 juvenile |
| 5/25/2020 | CMP | Yellow Warbler. |
| 5/25/2020 | CMP | Wilson's Warbler. |
| 5/25/2020 | LAG | Mallard. |
| 5/25/2020 | LAG | Glaucous-winged Gull. |
| | | |
| 5/25/2020 | LAG | Double-crested Cormorant. Also seen in outside waters |
| 5/25/2020 | CMP | Bank Swallow. |
| 5/25/2020 | CMP | Tree Swallows. |
| 5/25/2020 | CMP | 1 Arctic ground squirrel. Seen near mushroom log |
| | | |
| | | 1 Arctic ground squirrel. Same guy seen yesterday near mushroom log |
| 5/26/2020 | CMP | and on beach in front of camp |
| 5/27/2020 | Outside | 12+ Unidentified Scoter. Lesser or greater? |
| | | 15+ Northern Shoveler. Shoveler-Mallard? Mixed flock in outside spit |
| 5/29/2020 | Outside | corner |
| | | 30+ Double-crested Cormorant. On rock yesterday, outside water |
| 5/29/2020 | Outside | feeding today |
| 5/31/2020 | Jungle | 5 Alaska Violet. In "Jungle" area. |
| 5/31/2020 | CMP | 3 Red Elderberry. |
| 6/1/2020 | LAG | 25+ Brant. |
| 6/2/2020 | MCR | 2 Greater Yellowlegs. |
| 6/2/2020 | CMP | 1 Hairy Woodpecker. On SSB pole |
| 6/3/2020 | CMP | 1 Wilson's Snipe. |
| 6/3/2020 | CMP | 1 Wilson's Warbler. Morning, perched |
| 6/3/2020 | СМР | 2 Nootka Lupine. First bloom, seen on water trail |
| 6/4/2020 | CMP | 2 Tree Swallows. Perched, flying |
| 6/4/2020 | CMP | 20+ Bank Swallow. In flight near back cabin |
| -, , | | |

Appendix A. Daily wildlife observations during 2020, McNeil River State Game Sanctuary, Alaska.

| - | Location | ~ |
|----------------------|-------------------|---|
| Date | zone ^a | Comments |
| | | 12 Villous Cinquefoil. West Bluff, 1st bloom observed on conglomerate |
| 6/4/2020 | MRL | walls |
| 6/4/2020 | SPT | 6 Beach Fleabane. Not blooming yet, end of spit |
| 6/4/2020 | CMP | 5+ Wild Geranium. First bloom |
| | | |
| 6/5/2020 | SPT | 6 Beach Pea. 1st bloom. Blooming at end of Spit |
| 6/5/2020 | CMP | Chocolate Lily. |
| 6/5/2020 | CMP | Nagoonberry. |
| 6/5/2020 | CMP | 2 Common Raven. Flying |
| 6/5/2020 | LAG | 6 Glaucous-winged Gull. Perched |
| 6/6/2020 | CMP | 1 Golden-crowned Sparrow. Calling in evening |
| 6/6/2020 | CMP | 1 American Robin. Calling in evening |
| | | 1 Yellow Warbler. Calling, perched behind front cabin, red streaks on |
| 6/6/2020 | CMP | chest |
| 6/6/2020 | CMP | 1 Wilson's Warbler. Calling, in willows |
| 6/6/2020 | CMP | 3 Tree Swallows. |
| 6/6/2020 | CMP | 2 Common Redpoll. |
| 6/6/2020 | CMP | Largeleaf Aven. |
| 6/7/2020 | MCR | 2 Greater Yellowlegs. Mikfik Creek riffles. |
| 6/7/2020 | MSE | 100 Tree Swallow. Swarming, feeding on insects in sedge flats. |
| 6/7/2020 | TDF | 25 Bank Swallow. Flying. |
| 0/7/2020 | TDI | |
| 6/7/2020 | CMP | 12 American Robin. also observed in the willows around MCR. |
| 6/7/2020 | MSE | 6 Wilson's Warbler. also observed in the willows around MCR. |
| | | 25 Savannah Sparrow. also observed in the willows around MCR, MCU, |
| 6/7/2020 | MSE | CMP. |
| 6/7/2020 | MCR | 3 Fox Sparrow. also observed in MCU and CMP. |
| 6/9/2020 | MCR | 6 Bald Eagle. 6-7 Bald Eagles in the Mikfik area staged at 14:00 |
| 5, 5, 2020 | i i i ci i | 10+ Green-winged Teal. 10+ Green-winged Teal in the bend upstream |
| 6/9/2020 | МСТ | MCT |
| 6/9/2020 6/9/2020 | MSE | 3 Fox Sparrow. |
| 6/9/2020 6/9/2020 | MSE | 5 Wilson's Warbler. |
| 6/9/2020 | | |
| | MCT | 4 Green-winged Teal. |
| 6/9/2020 | MSE | 6 Golden-crowned Sparrow. |
| 6/9/2020 | MSE | 4 Hermit Thrush. |
| 6/9/2020 | MCR | 12 Bald Eagle. |
| 6/9/2020 | TDF | 13 Greater Scaup. hightide, in front of camp. |
| | | |

| | Location | |
|-----------|-------------------|---|
| Date | zone ^a | Comments |
| 6/9/2020 | CMP | 2 Wild Iris. First bloom. |
| 6/10/2020 | MCR | 1 Black-billed Magpie. |
| 6/11/2020 | TDF | 4 Common Merganser. |
| 6/11/2020 | CMP | 1 Arctic ground squirrel. Observed in camp. |
| 6/11/2020 | МСТ | 15+ Green-winged Teal. downstream of MCR toward MCT. |
| 6/11/2020 | MCR | 3 Mew Gull. in flight at Mikfik riffle. One juvenile. |
| | | 20+ Bald Eagle. 20-25 Bald Eagles scavenging from riffle to upper Mikfik |
| 6/11/2020 | MCR | falls. |
| | | 100+ Sockeye (Red) Salmon. 100-150 Red Salmon in upper pool. Some |
| 6/11/2020 | MCU | making a push upstream. |
| 6/11/2020 | MSE | 5 Wilson's Warbler. |
| 6/11/2020 | MSE | 3 Yellow Warbler. |
| 6/11/2020 | CMP | 2 Orange-crowned Warbler. |
| 6/11/2020 | MCR | 2 Glaucous-winged Gull. |
| 6/11/2020 | MCL | 1 Black-billed Magpie. |
| 6/11/2020 | MCL | 1 Fox Sparrow. |
| 6/12/2020 | MSE | 3 Wilson's Warbler. |
| 6/12/2020 | MSE | 11 Bald Eagle. |
| 6/12/2020 | CMP | 2 Common Raven. |
| 6/12/2020 | MCR | 2 Orange-crowned Warbler. |
| 6/12/2020 | MCR | 5 Yellow Warbler. |
| 6/12/2020 | МСТ | 1 Greater Yellowlegs. |
| 6/12/2020 | МСТ | 9 Green-winged Teal. |
| 6/12/2020 | MSE | 12 Savannah Sparrow. |
| 6/12/2020 | CMP | 4 American Robin. |
| 6/12/2020 | CMP | 6 Tree Swallow. |
| 6/12/2020 | CMP | 4 Hermit Thrush. |
| 6/12/2020 | TDF | 8 Double-crested Cormorant. |
| 6/12/2020 | MCR | 4 Tall Jacob's Ladder. 1st bloom observed on 6/12/20. |
| 6/12/2020 | MSE | 100 Pacific Silverweed. Observed in bloom. |
| 6/12/2020 | MCR | 100 Chocolate Lily. |
| 6/13/2020 | LAG | 2 Mallard. 2 male Mallards in the lagoon. |
| 6/13/2020 | LAG | 2 Northern Pintail. 1 male, 1 female. |
| 6/13/2020 | MCT | 10 Green-winged Teal. |
| 6/13/2020 | CMP | Starflower. First bloom in Camp. |
| 6/13/2020 | CMP | Northern Yarrow. First bloom in Camp. |
| 0 1 0 1 0 | ~ | 2 Pigeon Guillemot. 2 Pigeon Guillemots by the seiner setting a net in th |
| 6/13/2020 | TDF | cove, nests seen on Corm rock wall 6/15. |
| | | |

| _ | Location | |
|--------------|-------------------|---|
| Date | zone ^a | Comments |
| 6/13/2020 | TDF | 1 Common Loon. Early hours - heard not seen. |
| | | Northern Waterthrush. Heard in the willows on the East side of Mikfik. |
| 6/13/2020 | MSE | Heard by Kelsey Griffin, coastal biologist for Katmai NP. |
| - / / | | Grey-cheeked Thrush. Heard in MSE. Kelsey Griffin, coastal biologist fo |
| 6/13/2020 | MSE | Katmai NP. |
| 6/14/2020 | TDF | 3 Red-throated Loon. in the water, toward Polly Cove. ID'd by Laurie Degernes. |
| 0/14/2020 | IDF | Greater Scaup. in the water, toward Polly Cove. ID'd by Laurie |
| 6/14/2020 | TDF | Degernes. |
| 0, = ., =0=0 | | |
| 6/14/2020 | TDF | 1 Black Scoter. in the water, toward Polly Cove. ID'd by Laurie Degernes |
| | | |
| | | 2 Gray Wolf. Two wolves on NBL, eventually crossed paths with 2 bears near Charlie McNeil site. Moving quickly. Came into LAG, swam across |
| | | river mouth, and then continued upriver. One very light/white in color, |
| 6/15/2020 | NBL | the other grayer, with slight limp. |
| 6/14/2020 | MCU | 1 Mew Gull. |
| 6/14/2020 | MCR | 8 Bald Eagle. |
| 6/14/2020 | MSE | 1 Fox Sparrow. |
| 6/14/2020 | MSE | 6 Wilson's Warbler. |
| 6/14/2020 | MSE | 4 Yellow Warbler. |
| 6/14/2020 | MSE | 3 Savannah Sparrow. |
| 6/14/2020 | MSE | 5 Golden-crowned Sparrow. |
| 6/14/2020 | MSE | 3 Hermit Thrush. |
| 6/15/2020 | CMP | 1 Wild Iris. |
| 6/16/2020 | MSE | 1 Fox Sparrow. In the Feltleaf Willows in MSE. |
| 6/16/2020 | MSE | 100 Feltleaf Willow. |
| 6/16/2020 | MRT | 25 Arctic Willow. |
| 6/16/2020 | MRT | 50 Labrador Tea. |
| 6/16/2020 | MRT | 10 Alpine Azalea. |
| 6/16/2020 | MRT | 10 Bog Blueberry. |
| 6/16/2020 | MRT | 12 Alaska Violet. |
| 6/16/2020 | MRL | 6 Marsh Marigold. |
| 6/16/2020 | MRT | 12 Shrubby Cinquefoil. |
| 6/16/2020 | MRL | 9 Villous Cinquefoil. |
| - 1 t | | 50 Alpine Arnica. possibly Chamisso Arnica (Arnica chamissonis Less.) |
| 6/16/2020 | WBL | found on Kodiak |
| 6/16/2020 | MSE | 20 Roseroot. growing on conglomerate wall. |
| 6/16/2020 | MRT | 100 Chocolate Lily. |
| 6/16/2020 | MRT | 250 Crowberry. |
| 6/16/2020 | MRT | 100 Nagoonberry. |

| _ | Location | |
|-----------|-------------------|--|
| Date | zone ^a | Comments |
| 6/16/2020 | MSE | 200 Starflower. |
| 6/16/2020 | MSE | 200 Lady Fern. |
| 6/17/2020 | TDF | 20 Canada Goose. Flew over spit and then over tidal flats. |
| 6/18/2929 | MCR | 33 Bald Eagle. 33 Eagles in MCR area |
| | | 2 Moose. two moose crossed the mouth of McNeil River, possibly a cow |
| 6/19/2020 | MRL | and calf. |
| 6/19/2020 | MCR | 2 Bumble Bee. with orange butt. |
| 6/19/2020 | MSE | 1 Dwarf Fireweed. 1st bloom on east conglomerate wall. |
| 6/19/2020 | LAG | 100 Beach Pea. along lagoon part of trail and the dunes. |
| 6/19/2020 | CMP | 1 Wild Iris. Blooming is several places including camp. |
| 6/19/2020 | MSE | 20 Tall Jacob's Ladder. Blooming is several places including MSE. |
| 6/20/2020 | LAG | 2 Swans - Tundra or Trumpeter. 2 Swans in flight from SW over lagoon |
| 6/20/2020 | MCU | 20+ Bald Eagle. Eagles at MCU |
| 6/20/2020 | MCU | 150-200 Sockeye (Red) Salmon. 150-200 Reds in Mikfik upper pool |
| 6/20/2020 | MCT | 15 Green-winged Teal. |
| | | 1 Gray Wolf. Wolf with some grey, some lameness, running along back |
| 6/21/2020 | BCB | bench toward Mikfik |
| 6/23/2020 | MSE | Abundant Lyngbye's Sedge. Abundant in Mikfik. |
| 6/23/2020 | MSE | 12 Alaska Spiraea. |
| 6/23/2020 | MSE | 100 Marsh Five-finger. Abundant in the Mikfik Sedge Flats. |
| 6/23/2020 | MSE | 100 Pacific Silverweed. Abundant in the Mikfik Sedge Flats. |
| 6/23/2020 | MSE | 6 Diamond-Leaf Willow. Also found in MCR, MCL & MCU. |
| 6/23/2020 | MSE | 12 Feltleaf Willow. |
| 6/23/2020 | MSE | 25 Sweet Gale. |
| 6/23/2020 | MSE | 5 Red Elderberry. |
| 6/23/2020 | MCR | 8 Arctic Dock. |
| 6/23/2020 | MCR | Abundant Arctic Star Flower. |
| 6/23/2020 | MCR | 12 Arctic Daisy. |
| 6/23/2020 | MCR | 20 Northern Yarrow. |
| 6/23/2020 | LAG | 100 Beach Ryegrass. |
| 6/23/2020 | MSE | 100 Common Lady Fern. |
| 6/23/2020 | MCR | Abundant Meadow Horsetail. |
| , -, -=- | | |

| | Location | |
|-----------|-------------------|--|
| Date | zone ^a | Comments |
| 6/26/2020 | MCL | 1 Black-billed Magpie. Very vociferous. |
| 6/26/2020 | LAG | 6 Common Redpoll. Flying overhead, calling. |
| 6/26/2020 | LAG | Abundant Goose Tongue. |
| | | |
| 6/26/2020 | WBL | 12 Villous Cinquefoil. growing on conglomerate wall. |
| 6/26/2020 | CMP | 100 Yellow Paintbrush. Abundant along trails. |
| | | - |
| 6/26/2020 | CMP | Abundant Wild Geranium. In full bloom along trails. |
| | | |
| 6/26/2020 | LAG | Abundant Beach Pea. Blooming along the lagoon trail. |
| 6/26/2020 | SPT | 2 Oysterleaf. |
| | | |
| 6/26/2020 | LAG | 15 Arctic Daisy. Blooming along the lagoon trail. |
| 6/26/2020 | LAG | Abundant Common Mare's Tail. |
| | | Abundant Sitka Alder. Abundant in many zones, MSE, MCL, MCU, MRT |
| 6/26/2020 | MSE | etc. |
| 6/26/2020 | LAG | 5 Bumblebee. |
| 6/28/2020 | MRF | 1 Common Raven. |
| 6/28/2020 | MRF | 12 Glaucous-winged Gull. |
| 6/28/2020 | MCR | 1 Mew Gull. |
| | | 25 Kamchatka Rhododendron. blooming along the conglomerate on the |
| 6/28/2020 | LAG | west wall. |
| | | |
| 6/28/2020 | MSE | 100 Dwarf Fireweed. blooming on the conglomerate wall in the Lagoon. |
| | | |
| 6/28/2020 | MRT | 100 Nagoonberry. blooming along the McNeil River Trail. |
| 6/28/2020 | MRT | 100 Low Bush Cranberry. |
| 6/28/2020 | MRT | 100 Bog Blueberry. |
| 6/29/2020 | CMP | 1 Meadow Jumping Mouse. |
| | | 100 Moss Campion. blooming on the conglomerate wall toward McNeil |
| 6/29/2020 | UMS | Head. |
| | | |
| | | 100 Double-crested Cormorant. nesting in colony on conglomerate wall |
| 6/29/2020 | UMS | 3/4 mile east of camp toward McNeil Head. |
| | | 1 Gray-Crowned Rosy-Finch. Along the conglomerate wall near McNeil |
| 6/29/2020 | UMS | Head. |
| | | |
| | | 200 Glaucous-winged Gull. nesting in colony on conglomerate wall 3/4 |
| | | mile east of camp toward McNeil Head, also observed in the cove and on |
| 6/29/2020 | UMS | the mushroom rock. |
| | | |
| 7/1/2020 | LAG | 2 Caspian Tern. In flight vocalizing about the lagoon and the cove. |
| | | |

| | Location | |
|----------------------|-------------------|---|
| Date | zone ^a | Comments |
| 7/1/2020 | LAG | 1 Peregrine Falcon. Flew directly over in the Lagoon. |
| 7/1/2020 | LAG | 2 Common Redpoll. Flew directly over in the Lagoon. |
| 7/1/2020 | MRT | Abundant Sitka Burnet. Red in color. |
| 7/1/2020 | MRT | Abundant Sitka Burnet. 1st bloom, white in color. |
| | | 5 Least Sandpiper. Family group on the edge of the sedge grass along the |
| 7/1/2020 | MSE | willow creek. |
| 7/3/2020 | MRF | 5 Common Merganser. 1 drake and 4 others. |
| 7/4/2020 | LAG | 2 Caspian Tern. In flight over outside and lagoon water. |
| 7/4/2020 | | 200 Double-crested Cormorant. 87 nests in the Cormorant colony 051- 008 near McNeil Head, 20% unoccupied, observations made by Barbra Slater. |
| 7/4/2020 | | 50 Glaucous-winged Gull. Observed by the Cormorant colony 051-008 near McNeil Head, nesting and flying. |
| | | 1 Peregrine Falcon. Flying around the Cormorant colony 051-008 near |
| 7/4/2020 | | McNeil Head. 2 Common Raven. Observed by the Cormorant colony 051-008 near |
| 7/4/2020 | | McNeil Head. |
| 7/4/2020 | | 2 American Pipit. Observed on the coast 3/4 of mile past camp near the Cormorant colony 051-008 near McNeil Head. |
| 7/5/2020 | CMP | 1 Meadow Jumping Mouse. Ran over someone's foot by mushroom stools. |
| 7/5/2020 7/5/2020 | MCR | 2 Swans. Observed in flight over Mikfik. |
| 77572020 | WICK | 2 Swalls. Observed in fight over wirklik. |
| 7/5/2020 | CMP | Abundant Umbel Bittercress. Abundant along trails. |
| 7/6/2020 | MRF | 1 Black Turnstone. Observed on the conglomerate at McNeil falls. |
| 7/6/2020 | MRT | 5 Dwarf Birch. Observed along the McNeil River Trail. |
| 7/6/2020 | MRT | 25 Sweet Gale. Observed along the McNeil River Trail. |
| 7/6/2020 | MRT | 1 Moose. Observed crossing trail near Eagle rock, followed by a brown bear |
| 7/8/2020 | MRT | 3 Western Canada Goldenrod. Observed along the McNeil River Trail. |
| | | 5 Common Merganser. Observed below the lower falls from McNeil falls, |
| 7/7/2020 | MRF | five drakes. |
| 7/7/2020 | CMP | 3 Common Fireweed. 1st bloom, observed in camp. |
| | | |

| | Location | |
|-------------|-------------------|---|
| Date | zone ^a | Comments |
| 7/9/2020 | MRF | 1 Common Redpoll. Observed just below Lower Pad |
| 7/10/2020 | СМР | 1 Pine grosbeak. Observed red male pine grosbeak to left of front cabin near alder patch island |
| 7/10/2020 | MRF | 1 Black-billed Magpie. |
| 7/10/2020 | MRF | 60 Glaucous-winged Gull. Observed at McNeil falls. |
| 7/10/2020 | MRF | 8 Bald Eagle. Observed at McNeil falls. |
| 7/10/2020 | MRF | 1 Mew Gull. Observed at McNeil falls. |
| 7/10/2020 | MRF | 1 Mallard. Observed at McNeil falls. |
| 7/10/2020 | MRF | many Chum (Dog) Salmon. Observed at McNeil falls. |
| 7/11/2020 | MRF | 1 Dolly Varden. Caught by a bear. |
| 7/12/2020 | MRF | 6 Common Merganser. 6 Common Mergansers floating below lower McNeil falls |
| 7/13/2020 | MSE | 1 Merlin. Flew directly over in MSE along the wall trail. |
| 7/13/2020 | LAG | 100 White-Winged Scoter. Flew overhead in the Lagoon. |
| 7/13/2020 | MRF | 1 Wandering Tattler. Observed on the conglomerate at McNeil falls. 2 Pine Grosbeak. Observed both the red male and yellow-olive headed |
| 7/13/2020 | CMP | individual. |
| 7/14/2020 | MCT | 15 Common Merganser. Mergansers flocking in Mikfik tidal |
| 7/14/2020 | MRF | 1 Wandering Tattler. Wandering Tattler on conglomerate in front of lower pad at MRF |
| 7/14/2020 | MRT | 1 Unknown Vole. Vole on McNeil River trail just before Eagle Rock |
| 7/15/2020 | MRF | 1 Spotted Sandpiper. Observed on the conglomerate at McNeil falls. |
| 7/15/2020 | MRF | 6 Common Merganser. Observed below the lower falls from McNeil falls. |
| 7/15/2020 | CMP | 1 Wood Frog. Heard in the sauna pond, many tadpoles observed. |
| 7/15/2020 | MRF | 1 Arrowleaf Ragwort. Observed between the viewing pad and the top of the hill at MRF. |
| 7/15/2020 | LAG | 12 Wooly Lousewort. Observed growing on top of the conglomerate wall in the Lagoon. |
| 7/15/2020 | CMP | 3 Pine Grosbeak. Observed in camp. |
| ,, 13, 2020 | Civir | o rine Grosbeuk, Observeu in earrip. |
| 7/16/2020 | MRT | 1 Wood Frog. Observed on the McNeil River Trail. |

| _ | Location | |
|-----------|-------------------|---|
| Date | zone ^a | Comments |
| 7/17/2020 | MRT | 1 Wood Frog. Observed on the McNeil River Trail. |
| //1//2020 | IVIIVI | 15 Common Merganser. Floating and flocking up below the lower falls, 9 |
| 7/17/2020 | MRF | then 12, 15. |
| ,,1,,2020 | | |
| 7/17/2020 | MRF | 10 Bank Swallow. Observed flying at McNeil falls which is unusual. |
| | | Abundant Northern Bedstraw. Observed along the McNeil River Trail and |
| 7/18/2020 | MRT | camp. |
| | | 5 Greater Yellowlegs. Moving in the shallow water of the back slough |
| 7/19/2020 | MCL | and in front of Enders |
| _ / _ / | | 1 Least Sandpiper. Juvenile sandpiper by Enders Island, buff breast |
| 7/19/2020 | MCL | brown spotted back |
| 7/19/2020 | MCL | 8 Common Mergansers. Flocking in lower river |
| 7/19/2020 | MRF | 1 Green-winged Teal. Single female Green-winged Teal above the falls |
| 771372020 | IVIIII | i oreen winged real single remaie oreen winged rear above the rais |
| 7/20/2020 | MRF | 20 Glaucous-winged Gull. Observed from McNeil River falls. |
| 7/20/2020 | MRF | 2 Mew Gull. Observed from McNeil River falls. |
| 7/20/2020 | MRF | 3 Bald Eagle. Observed from McNeil River falls. |
| | | |
| | | 9 Common Merganser. Observed from McNeil River falls, Common |
| 7/20/2020 | MRF | Mergansers were below the lower falls in the river. |
| 7/22/2020 | MOT | 2 Manush and Observed on the MDT just prior to the falls |
| 7/22/2020 | MRT | 3 Monkshood. Observed on the MRT just prior to the falls. |
| 7/22/2020 | MRL | 1 Siberian Aster. Observed growing on Enders Island at the mouth of McNeil River. |
| //22/2020 | WINL | MCNEIL MVEL. |
| 7/24/2020 | MRT | 1 Wood frog. Observed a juvenile at the bog on the McNeil Trail. |
| 7/24/2020 | MRF | 1 Unknown Sandpiper. Least Sandpiper at falls? |
| | | Abundant Yellow Monkey Flower. Observed on conglomerate walls in |
| 7/25/2020 | LAG | the lagoon. |
| | | |
| 7/25/2020 | MRL | 100 Yellow Rattlebox. Observed on the islands in lower McNeil River. |
| 7/25/2020 | | FO Vallaus Dand Like Observed in the server ward in serve |
| 7/25/2020 | CMP | 50 Yellow Pond Lily. Observed in the sauna pond in camp. |
| 7/25/2020 | LAG | 4 Mertens' Rush. Observed in the lagoon near the dunes. |
| 7/27/2020 | MRL | 4 Common Raven. |
| 7/27/2020 | MRL | 2 Bald Eagle. |
| 7/27/2020 | MRF | 10 Glaucous-winged Gull. |
| 7/27/2020 | MRL | 2 Mew Gull. |
| 7/27/2020 | MRF | 1 Black-billed Magpie. |
| .,, _020 | | |

| | Location | |
|-------------|-------------------|--|
| Date | zone ^a | Comments |
| 7/20/2020 | | |
| 7/28/2020 | UMS | 1 Rock Sandpiper. Observed on beach walk near McNeil head. |
| 7/28/2020 | UMS | 1 Belted Kingfisher. Observed on beach walk near McNeil head. |
| | | 200 Double-crested Cormorant. Observed the Cormorant colony 051- |
| 7/28/2020 | UMS | 008. |
| | | 50 Glaucous-winged Gull. Observed nesting next to the Cormorant |
| 7/28/2020 | UMS | colony 051-008. |
| - / / | | 1 Peregrine Falcon. Observed alarming above the Cormorant colony 051- |
| 7/28/2020 | UMS | 008. |
| 7/28/2020 | BCB | 1 Northern Harrier. Observed flying low (hunting) behind camp. |
| 7/29/2020 | MCR | 10+ Least Sandpiper. In the area of Mikfik riffle |
| | | |
| 7/23/2020 | SPT | 10 Semipalmated Plover. Observed on the spit near camp. |
| | | 200 Double-crested Cormorant. Observed many nesting Cormorants |
| 7/24/2020 | UMS | with large offspring at the Cormorant colony 051-008. |
| 7/24/2020 | | |
| 7/24/2020 | UMS | 50 Glaucous-winged Gull. Observed at the Cormorant colony 051-008. |
| 7/24/2020 | UMS | 2 Pigeon Guillemot. Observed in the cove just beyond the Cormorant colony 051-008. |
| //24/2020 | 01013 | 1 Peregrine Falcon. Observed alarming above the Cormorant colony 051- |
| 7/24/2020 | UMS | 008. |
| .,, | | 1 Bonaparte's Gull. One Bonaparte's with 2 Mew Gulls at island crossing |
| 7/26/2020 | LAG | in lagoon |
| 7/30/2020 | UMS | 200 Double-crested Cormorant. Observed down the coast at the Colony. |
| | | 4 Bald Eagle. Observed two pairs, one pair at McNeil head near the big |
| 7/30/2020 | UMS | nest with eaglet on Islet; another pair just beyond camp on the cove side. |
| 773072020 | 01013 | 2 Black Oystercatcher. Observed just beyond camp on the shoreline after |
| 7/30/2020 | UMS | during east wind with rain. |
| | | 60 Glaucous-winged Gull. Observed nesting next to the Cormorant |
| 7/30/2020 | UMS | colony 051-008. |
| - /20 /2020 | | 25 Bank Swallow. Observed nesting just beyond camp along the erosion |
| 7/30/2020 | UMS | wall. 2 American Pipit. Observed near McNeil head along the coast. |
| 7/30/2020 | UMS | 1 Gray-Crowned Rosy-Finch. Observed near McNeil head along the coast. |
| 7/30/2020 | UMS | coast. |
| | | 6 Semipalmated Plover. 6 Semipalmated Plovers in rocks between |
| 7/31/2020 | LAG | McNeil Trailhead and Surprise Pt. |
| 7/31/2020 | MRL | 3 Semipalmated Plover. 3 Semipalmated Plovers at Enders |

| | Location | |
|------------|-------------------|--|
| Date | zone ^a | Comments |
| | | |
| | | 20 Semipalmated Plover. Mixed flock of peeps in the lagoon, |
| 7/31/2020 | LAG | Semipalmated Plovers and Least Sandpiper |
| | | 20 Least Sandpiper. Mixed flock of peeps in the lagoon, Semipalmated |
| 7/31/2020 | LAG | Plovers and Least Sandpiper |
| | | |
| 8/5/2020 | MRL | 5 Greater Yellowlegs. 5 Greater Yellowlegs in the back slough, lower river |
| 8/5/2020 | SPT | 20+ Least Sandpiper. Flock of Least Sandpipers on spit |
| 8/1/2020 | END | 2 Bald Eagle. |
| 8/1/2020 | END | 8 Glaucous-winged Gull. |
| 8/1/2020 | END | 2 Mew Gull. |
| 8/1/2020 | END | 2 Black-billed Magpie. |
| 8/1/2020 | END | 9 Common Merganser. |
| 8/3/2020 | END | 98 Mew Gull. A big flock flew in and landed in the lower river. |
| 8/3/2020 | END | 6 Glaucous-winged Gull. |
| 8/3/2020 | END | 9 Least Sandpiper. |
| 8/3/2020 | END | 6 Harbor Seal. In the lower river at high tide. |
| 8/3/2020 | END | 3 Greater Yellowlegs. |
| 0, 3, 2020 | LIND | 5 Green-winged Teal. Observed a hen with four chicks in Mikfik Creek |
| 8/4/2020 | МСТ | tidal at high tide. |
| 8/4/2020 | SPT | 20 Least Sandpiper. Observed flying near spit. |
| -, , | •••• | |
| 8/5/2020 | UMS | 100 White-Winged Scoters. Observed flying overhead. |
| | | 3 Peregrine Falcon. Observed three Peregrine falcons alarming near the |
| 8/5/2020 | UMS | Cormorant colony 051-008. |
| | | |
| | | 2 Wandering Tattler. Observed two Wandering Tattlers at McNeil Head |
| 8/5/2020 | UMS | on the conglomerate between the two beaches (Stonorov and Sisson). |
| 8/5/2020 | UMS | 1 American Pipit. Observed along the coast near McNeil Head. |
| | | 200 Double-crested Cormorant. Observed at the Cormorant colony 051- |
| 8/5/2020 | UMS | 008. |
| | - | 50 Glaucous-winged Gull. Observed nesting next to the Cormorant |
| 8/5/2020 | UMS | colony 051-008. |
| | | |
| 0/5/2020 | | 2 Bald Eagle. Observed one eaglet in the nest at McNeil Head with one |
| 8/5/2020 | UMS | adult flying and alarming. |
| 8/5/2020 | UMS | 3 Spotted Sandpiper. Observed near McNeil head along the coast. |
| 5/5/2020 | 01015 | s sported sumpilier, observed neur werden neur doing the coast. |
| | | |

| Location | Commente |
|----------|---|
| | Comments |
| | 1 Northern Harrier. Flying low over camp. |
| MRL | 12 Common Merganser. Flocking in lower river |
| MRL | 8 Greater Yellowlegs. In lower river as tide was coming up |
| LAG | 1 Northern Harrier. Flying low over lagoon beach rye grasses and sedges |
| MRL | 4 Greater Yellowlegs. 4 Greater Yellowlegs in the lower river back slough |
| SPT | 1 Gray wolf. Single wolf tracks just in front of camp from Driftwood Poin and out toward the lagoon. Wolf came through sometime between last night and early am on 8/11 |
| UMS | 200 Double-crested Cormorant. Observed at the Cormorant colony 051- 008, some up high on the nest sites, many in the water and some on rocks. |
| UMS | 75 Glaucous-winged Gull. Observed near Cormorant colony 051-008 along the coast. |
| UMS | 3 Gray-Crowned Rosy-Finch. Observed one adult and two fledglings. |
| UMS | 2 American Pipit. |
| UMS | 6 Black Turnstone. Observed along the water's edge just beyond camp. 200 White-Winged Scoters. Observed several rafts offshore near McNei |
| | Head. |
| UMS | 100 Surf Scoters. Observed rafts of shore. 2 Wandering Tattler. Observed 2 Wandering Tattlers in different |
| UMS | locations along the coast. |
| | 1 Hermit Thrush. |
| UMS | 1 Savannah Sparrow. |
| UMS | 1 Short-tailed Weasel. Observed at McNeil Head feeding on the tideline 3 Peregrine Falcon. Observed near Cormorant colony 051-008 along the |
| UMS | coast. |
| UMS | 4 Bald Eagle. Observed 2 adults and 2 Eaglets in the nest at McNeil Head between the beaches on the Eagle Islet. |
| UMS | 3 Harlequin Duck. Observed three just offshore. |
| UMS | 6 Spotted Sandpiper. Observed along the coast. |
| | 1 Pigeon Guillemot. Observed at McNeil Head. |
| UMS | 1 Harbor Seal. |
| | Zone ^a CMP MRL MRL LAG MRL SPT UMS UMS UMS UMS UMS UMS UMS UMS UMS UMS |

| | Location | | | |
|-----------|-------------------|--|--|--|
| Date | zone ^a | Comments | | |
| 0/11/2020 | | | | |
| 8/11/2020 | UMS | 100 Blue Mussels. Observed along the coast toward McNeil Head. | | |
| 0/11/2020 | | 3 Soft-shelled Clam. Observed empty shells along the coast toward | | |
| 8/11/2020 | UMS | McNeil Head. | | |
| | | 20. 50 Disk (Uurscheek) Colmers, 1st day of anouning sink colmers | | |
| 8/12/2020 | MRL | 30 -50 Pink (Humpback) Salmon. 1st day of spawning pink salmon outside of lower island in McNeil Lower River | | |
| 8/12/2020 | WINL | | | |
| 8/13/2020 | LAG | 2 Merlin. 2 Merlins flying low over lagoon and spit | | |
| | | 2 Swans - Tundra or Trumpeter. 2 swans in flight from NE over lagoon | | |
| 8/13/2020 | CMP | and Mikfik | | |
| | | | | |
| 8/13/2020 | MRL | 2 Greater Yellowlegs. Observed a family group of four in the lower river. | | |
| 8/13/2020 | MRT | 1 Northern Harrier. | | |
| | | 9 Common Mergansers. Observed in McNeil River below the lower falls, | | |
| 8/13/2020 | MRF | above MRL. | | |
| | | | | |
| 8/13/2020 | CMP | 1 Arctic ground squirrel. Observed on trail just outside of camp. | | |
| | | 1 Short tailed Wessel/Ermine, Iuvenile Ermine out from a hole in the log | | |
| 8/17/2020 | MRT | 1 Short-tailed Weasel/Ermine. Juvenile Ermine out from a hole in the log at the McNeil Trailhead | | |
| 8/18/2020 | MRL | 5 Black-billed Magpie. | | |
| 8/18/2020 | MRL | 4 Common Raven. | | |
| 8/18/2020 | MRL | 250 Mew Gull. | | |
| 8/18/2020 | MRL | 150 Glaucous-winged Gull. | | |
| 8/18/2020 | MRL | 4 Bald Eagle. | | |
| 8/18/2020 | MRL | 2 Unidentified Swans. | | |
| 8/18/2020 | MRL | 6 Common Merganser. | | |
| 8/18/2020 | MRL | 2 Sandhill Crane. Flying very high. | | |
| | | 1 Northern Shrike. Northern Shrike on a snag at Ender's Island, GWGU | | |
| 8/19/2020 | END | alarming in flight nearby | | |
| | | | | |
| | | Pink (Humpback) Salmon. Several sub adults at in the Lower River | | |
| | | catching pink salmon and tossing them, smashing them on the water, | | |
| 8/22/2020 | END | and then not eating them | | |
| | | 2 Short-eared Owl. Two Short-eared Owls flying/hunting over back | | |
| 8/24/2020 | BCB | bench at nightfall | | |
| | | 1 Short-tailed Weasel. Observed at the McNeil trail head in the | | |
| 8/25/2020 | LAG | driftwood pile. | | |
| - 4 | | | | |
| 8/25/2020 | UMS | 2 Peregrine Falcon. Observed two at the driftwood area down the coast. | | |
| | | | | |

| | Location | | | |
|------------------------|-------------------|---|--|--|
| Date | zone ^a | Comments | | |
| 8/25/2020 | UMS | 5 Gray-Crowned Rosy-Finch. Observed five together along the conglomerate wall down the coast. | | |
| 8/25/2020 | UMS | 200 Double-crested Cormorant. Observed near the Cormorant colony 051-008, many down on the rocks along the coast. | | |
| 8/25/2020 | SPT | 1 Moon Jelly. Observed along the tideline on the spit. | | |
| 8/27/2020 | MCU | 25 High-Bush Cranberry. Observed along the upper and lower Mikfik creek. | | |
| 8/27/2020 | MCL | 25 Siberian Aster. Observed on the McNeil River lower islands. | | |
| 8/27/2020 8/28/2020 | SPT MRF | 3 Baltic Macomas. Observed along the tideline on the ocean side. 1 Silver (Coho) Salmon. Caught by a bear. | | |
| 8/11/2020 | CLK | 1 Caribou. Observed near Cabin at 18:00 (Observations made by Greg Thomson and Dave McCargo). | | |
| 8/11/2020 | CLK | 1 Merlin. Observed near Cabin at 19:30 (Observations made by Greg Thomson and Dave McCargo). | | |
| 8/11/2020 | CLK | 6 Red-breasted Merganser. Adult female with 5 chicks, swimming in lake, diving, frolicking near cabin at 20:00. | | |
| 8/12/2020 | CLK | 1 Merlin. Observed near cabin at 10:00, flew by, perched on Alder branch by lake (photo). | | |
| 8/12/2020 | CLK | 1 Bald Eagle. Observed near cabin at 1:00, catches fish! | | |
| 8/12/2020 | UMR | 2 Bald Eagle. Observed flying over south side mountain at 15:00. | | |
| 8/12/2020 | UMR | 1 Northern Harrier. Observed flying from the top of the south mountain at 15:30. | | |
| 8/12/2020 | UMR | 1 Common Raven. Observed flying from the top of the south mountain at 16:00. | | |
| 8/12/2020 | UMR | 2 Arctic ground squirrels. Observed from the top of the south mountain at 16:00. | | |
| 8/12/2020 | CLK | 3 Brown Bear. Observed maternal female with two cubs at 20:40 near electric fence at camp site. | | |
| 8/13/2020 | CLK | 1 Brown Bear. Bear heard at 02:40 not seen, near camp site. | | |

| | Location | |
|-------------------------------------|-------------------|---|
| Date | zone ^a | Comments |
| 8/13/2020 | CLK | 1 Brown Bear. Observed a bear fishing in the lake near the south shore about 300-400 yards away at 15:10. |
| 8/13/2020 CLK | | 1 Red-throated Loon. Observed flying south to north across the lake. |
| 8/14/2020 | CLK | 1 Brown Bear. First observed (09:45) at the NE corner of the lake and he walked to the shoreline of the SW corner of the lake, and then along the south shore, seen from a distance. |
| 8/14/2020 | CLK | 1 Brown Bear. Observed from across creek from the cabin, large, appeared to go down stream, seen from a distance. |
| 8/15/2020 8/15/2020 8/15/2020 | CLK CLK CLK | 1 Merlin. Observed near cabin twice then gone at 11:15. 1 Bald Eagle. Flew over Chenik Lake. 1 Common Merganser. Observed at 13:45. |
| 8/15/2020 | CLK | 1 Red Fox. Observed walking the southern shoreline, came to us out of curiosity at 15:40 (photos). |
| 8/15/2020 | CLK | 1 Brown Bear. Observed from a distance in the SE corner of the dry lake, disappeared into alders at 16:55. |
| 8/16/2020 | CLK | 1 Northern Harrier. Observed flying over Chenik Lake at 9:45. 1 Spotted Sandpiper. Observed feeding along Chenik lake shore near |
| 8/16/2020 | CLK | cabin at 11:10. |
| 8/16/2020 | CLK | 1 Short-tailed Weasel. Active along lake shore opposite cabin at 11:25 (photo). |
| 8/16/2020 | UCC | 3 Spotted Sandpiper. Observed at Chenik Creek at 13:50. |
| 8/16/2020 8/17/2020 | CLK CLK | 2 Mallard. Flew over cabin along shore, landed in lake at 19:30. 1 Merlin. Flew over lake at 11:00. |
| 8/17/2020 8/17/2020 | CLK CLK | 1 Brown Bear. Observed limping, walking along the north beach toward cabin. Watched for about 45 minutes at 12:00. 1 Short-tailed Weasel. Investigates Dave, goes into his tent then scampers away at 14:30. |
| 8/17/2020 | CLK | 1 Brown Bear. Observed Maternal female with a cub, walked north beach to cabin, not sure if they went down Chenik creek at 15:20. |

| | Location | |
|--------------|-------------------|---|
| Date | zone ^a | Comments |
| | | |
| | | 1 Brown Bear. Observed limping bear walking along lake, detoured |
| 8/17/2020 | CLK | around us, fished the head of Chenik creek at 19:00. |
| | | |
| 8/18/2020 | CLK | 2 Arctic Loon. Observed on the lake near cabin at 08:30. |
| | | |
| | | 3 Brown Bear. Observed Maternal female with two cubs of the year on |
| | | SW shore, they were splashing in the water, the cubs running to and |
| 8/18/2020 | CLK | from (we watched for about 20 minutes at 11:25). |
| 6/4/2020 | NPB | Moose on hillside to the north of Paint River fish ladder camp. |
| 6/5/2020 | | Three adult bears seen across the cove from observers. Two grazing an |
| 0/3/2020 | SAK | one fishing unsuccessfully in the cove. No interaction |
| 6/5/2020 | | Sow and two cubs on the beach to the north of trailhead appx. 600 yard |
| | NAK | from observer. No interaction |
| 6/6/2020 | SAK | One blonde bear napping across cove. No interaction |
| 6/24/2020 | SAK | Two adult bears across cove from observers. No interactions |
| 6/24/2020 | | Sow and two cubs to the north of trailhead appx. 600 yards from |
| 0, = 1, =0=0 | NAK | observer. No interaction |
| 6/25/2020 | | Blonde adult bear across cove from observers. Remained at the site fire |
| -,, | SAK | spotted as plane landed and departed. No interactions |
| | | Believed to be female. Walked past cabin site. Tolerant of crew who |
| 7/13/2020 | | identified themselves to let her know they were there. Adult with |
| | PLA | crescent shaped mark on left hind quarters |
| 7/19/2020 | | Adult of unknown sex walked the beach past trail site to the south. No |
| , -, | NAK | interaction |
| 7/26/2020 | | Sow with two cubs at a distance with no interaction. Too far for any |
| | NAK | additional markings or behavior |
| | | Crew spotted bear eating plants on hill up from beach. Possibly sub-adu |
| 7/26/2020 | | of unknown sex. Came down to beach as plane landed to eat a seal ski |
| | | Did not move or leave as plane landed. Crew waited on beach because |
| | PRC/NAK | bear was eating in front of trail. After 15 minutes bear headed to NAK. |
| 0/11/2020 | | Large adult of unknown sex walked past cabin site on trail. Crew gently |
| 8/11/2020 | | let the bear know they were there, and bear continued walking while |
| | PLA | paying no attention to crew or cabin site. |
| 8/11/2020 | | Sub-adult bear of unknown sex walked trail past cabin site. Left quickly |
| | PLA | when crew made noise to let the bear know they were there. |
| 8/12/2020 | NIAK | Sub-adult bear fishing in cove was chased away by a larger bear. Too fa |
| 0/17/2020 | NAK | away to tell if it was two bears from 8/10 |
| 8/17/2020 | CAK | Bears both fishing out in the middle of cove. Too far for markings or sex |
| 8/21/2020 | PLA | Saw bear on trail passing towards cove. Watched this bear fishing on |
| | FLA | cove later in the evening. Walked past cabin site from river to cove. Same bear was at the beach |
| 8/24/2020 | PLA | Walked past cabin site from river to cove. Same bear was at the beach |
| 8/24/2020 | PLA PLA | hour later fishing. Bear from earlier walked the reverse of original path back to the river. |
| 0/ 24/ 2020 | FLA | bear nom earlier warken the reverse of original path back to the fiver. |

| | Location | |
|-----------|-------------------|---|
| Date | zone ^a | Comments |
| 8/31/2020 | | Sow with two large (possibly young of year cubs) walked past cabin site |
| 8/31/2020 | PLA | towards the river. |

^a Location zones: BCB = Basecamp Bench; CAK = Akejemequiga Cove flats – central; CLK = Chenik Lake; CMP = Camp; END = Enders Island; LAG = Lagoon; MCL = Mikfik Creek Lower Falls; MCR = Mikfik Creek Riffles; MCT = Mikfik Creek Lower Tidal Sect.; MCU = Mikfik Creek Upper Falls; MRF = McNeil Falls; MRL = Lower McNeil River (below lower McNeil Falls to Lagoon); MRT = McNeil/Mikfik Bench; MSE = Mikfik Sedge East; NAK = Akejemequiga Cove Flats – north; NBL = North Bluff; NPB = North Paint River Bluffs/uplands; ODP = Opposite Driftwood Pt.; PLA = CIAA Paint River Lease Area; SAK = Akejemequiga Cove Flats – south; SPT = Spit; TDF = Tidal Flats; UCC = Upper Chenik Creek; UMR = McNeil River Refuge General; UMS = McNeil River Sanctuary General; WBL = West Bluff.

| $\begin{array}{c ccccccccccccccccccccccccccccccccccc$ |
|---|
| $\begin{array}{cccccccccccccccccccccccccccccccccccc$ |
| $\begin{array}{cccccccccccccccccccccccccccccccccccc$ |
| $\begin{array}{c ccccccccccccccccccccccccccccccccccc$ |
| $\begin{array}{cccccccccccccccccccccccccccccccccccc$ |
| $\begin{array}{c ccccccccccccccccccccccccccccccccccc$ |
| $\begin{array}{cccccccccccccccccccccccccccccccccccc$ |
| $\begin{array}{cccccccccccccccccccccccccccccccccccc$ |
| $\begin{array}{cccccccccccccccccccccccccccccccccccc$ |
| $\begin{array}{cccccccccccccccccccccccccccccccccccc$ |
| 07/18/20200000007/19/20200000007/20/20200000007/21/202000005307/22/2020000010 |
| 07/19/20200000007/20/202000000007/21/202000005307/22/2020000010 |
| 07/20/20200000007/21/2020000005307/22/2020000010 |
| 07/21/202000005307/22/2020000010 |
| 07/22/2020 0 0 0 10 |
| |
| 07/23/2020 0 0 0 5 |
| |
| 07/24/2020 0 1 0 0 1 |
| 07/25/2020 0 0 0 19 |
| 07/26/2020 0 0 0 2 |
| 07/27/2020 0 0 0 0 1 |
| 07/28/2020 0 0 0 1 |
| 07/29/2020 0 0 0 0 0 |
| 07/30/2020 0 5 0 4 |
| 07/31/2020 0 1 0 0 12 |
| 08/01/2020 0 2 0 0 11 |
| 08/02/2020 0 4 0 0 4 |
| 08/03/2020 0 8 0 0 2 |
| 08/04/2020 0 5 0 0 0 |
| 08/05/2020 0 4 0 0 0 |
| 08/06/2020 0 0 0 0 0 |
| 08/07/2020 0 21 0 0 0 |
| 08/08/2020 0 9 0 0 0 |
| 08/09/2020 0 86 0 0 0 |
| 08/10/2020 0 122 0 0 0 |
| 08/11/2020 0 45 0 0 0 |
| 08/12/2020 0 166 0 0 0 |
| 08/13/2020 0 31 0 1 0 |
| 08/14/2020 0 142 0 0 0 |

Appendix B. 2020 daily escapement through CIAA Paint River Fish Ladder, McNeil River State Game Sanctuary, Alaska.

| Date | Sockeye | Coho | Chinook | Pink | Chum |
|------------|---------|-------|---------|------|------|
| 08/15/2020 | 0 | 40 | 0 | 0 | 0 |
| 08/16/2020 | 0 | 85 | 0 | 0 | 0 |
| 08/17/2020 | 0 | 154 | 0 | 0 | 0 |
| 08/18/2020 | 1 | 207 | 0 | 0 | 0 |
| 08/19/2020 | 0 | 54 | 0 | 0 | 0 |
| 08/20/2020 | 0 | 101 | 0 | 0 | 0 |
| 08/21/2020 | 0 | 40 | 0 | 0 | 0 |
| 08/22/2020 | 0 | 14 | 0 | 0 | 0 |
| 08/23/2020 | 0 | 6 | 0 | 0 | 0 |
| 08/24/2020 | 0 | 0 | 0 | 0 | 0 |
| 08/25/2020 | 0 | 0 | 0 | 0 | 0 |
| 08/26/2020 | 0 | 0 | 0 | 0 | 0 |
| 08/27/2020 | 0 | 1,757 | 0 | 7 | 0 |
| 08/28/2020 | 0 | 713 | 0 | 3 | 0 |
| 08/29/2020 | 0 | 58 | 0 | 0 | 0 |
| 08/30/2020 | 0 | 572 | 0 | 1 | 0 |
| 08/31/2020 | 0 | 209 | 0 | 1 | 0 |
| 09/01/2020 | 0 | 139 | 0 | 0 | 0 |
| 09/02/2020 | 0 | 12 | 0 | 0 | 0 |
| 09/03/2020 | 0 | 19 | 0 | 0 | 0 |
| 09/04/2020 | 0 | 3 | 0 | 1 | 0 |
| 09/05/2020 | 0 | 12 | 0 | 1 | 0 |
| 09/06/2020 | 0 | 22 | 0 | 1 | 0 |
| 09/07/2020 | 0 | 4 | 0 | 0 | 0 |
| 09/08/2020 | 0 | 7 | 0 | 0 | 0 |
| 09/09/2020 | 0 | 5 | 0 | 0 | 0 |
| 09/10/2020 | 0 | 5 | 0 | 0 | 0 |
| 09/11/2020 | 0 | 2 | 0 | 1 | 0 |
| 09/12/2020 | 0 | 1 | 0 | 0 | 0 |
| 09/13/2020 | 0 | 0 | 0 | 0 | 0 |
| TOTAL | 1 | 4,893 | 0 | 17 | 131 |

